Title VI Notice & ADA Information



Title VI Notice to Public It is the Washington State Department of Transportation's (WSDOT) policy to assure that no person shall, on the grounds of race, color, national origin, as provided by Title VI of the Civil Rights Act of 1964, be excluded from participation in, be denied the benefits of, or be otherwise discriminated against under any of its programs and activities. Any person who believes his/her Title VI protection has been violated, may file a complaint with WSDOT's Office of Equity and Civil Rights (OECR). For additional information regarding Title VI complaint procedures and/or information regarding our non-discrimination obligations, please contact OECR's Title VI Coordinator at (360) 705-7090.

Americans with Disabilities Act (ADA) Information This material can be made available in an alternate format by emailing the Office of Equity and Civil Rights at wsdotada@wsdot.wa.gov or by calling toll free, 855-362-4ADA(4232). Persons who are deaf or hard of hearing may make a request by calling the Washington State Relay at 711.



SR 522

Paradise Lake Road to Snohomish River Bridge Interchange Improvements and Widening

Technical Advisory Committee #1

December 5, 2024

Chi-Fai Lee
Project Manager

Zachary Howard
Complete Streets Lead

Amber Stanley
Community Engagement Lead

Agenda

- Welcome and introductions
- Project timeline and overview
- Engagement
- Existing conditions and context
- Project needs and Complete Streets concepts
- Next steps



Introductions

Please introduce yourself in the Chat: Name, Organization, Role

Organizations invited today:

- City of Monroe
- City of Woodinville
- Community Transit
- Economic Alliance of Snohomish County
- Monroe School District
- Port of Everett
- Snohomish County
- Washington State Patrol



Presenter Introductions

Chi-Fai Lee

WSDOT, Project Manager

Zachary Howard

WSDOT, Complete Streets Lead

Amber Stanley

WSDOT, Community Engagement Lead

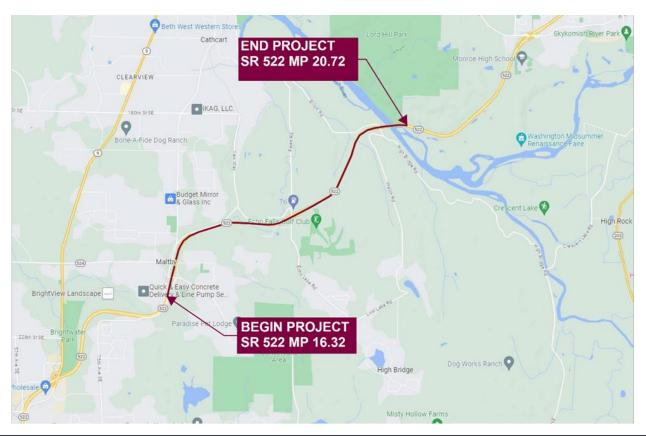


Project Timeline

Milestone	Date
Design Phase Restart	September 2023
Design Complete	TBD
ROW Acquisitions and Public Hearings	TBD
Environmental Permits Complete	June 2027
Projected AD Date (if CN funding is available)	November 1, 2027
Construction Work Start (if CN funding is available)	Spring 2028

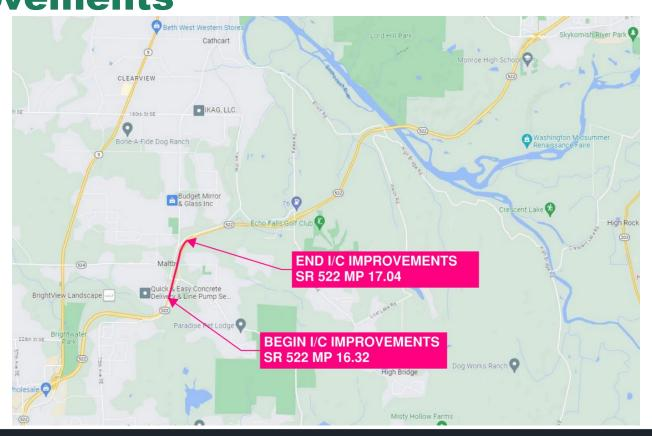


Project Overview



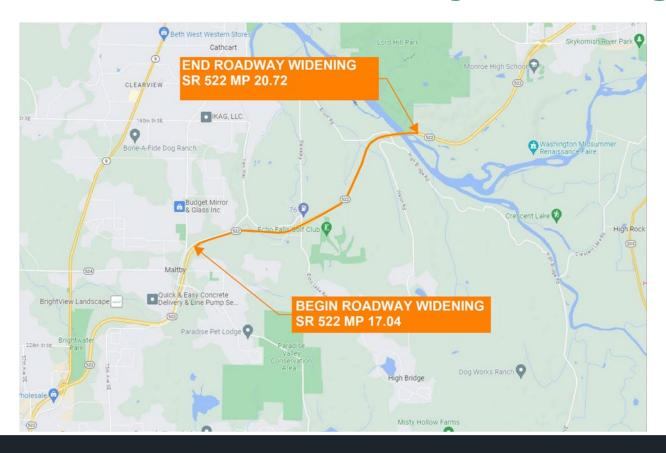


Project Overview – Interchange Improvements



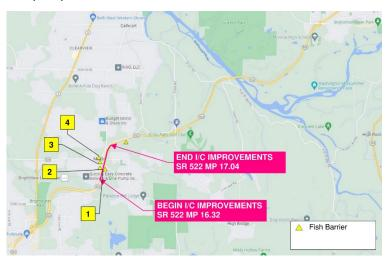


Project Overview - Roadway Widening



Project Overview - Interchange Improvements

- (4) Roundabouts
- (2) Bridge Structures
- (4) Fish Passages
- (24) Affected Private Parcels







Project Overview – Roadway Widening

- (1) Bridge Structure
- (8) Fish Passages
- (2) Stormwater Culverts
- (16) Affected Private Parcels



Note: This portion of the project is on a limited access highway. Complete Streets does not apply in this area.





Project Overview - Complete Streets





Engagement



Technical Advisory Committee (TAC) Schedule

TAC Meeting #1

- Project update
- Existing active transportation conditions
- Complete Streets framework
- Needs and preferences
- Community engagement

TAC Meeting #2

- Draft screening criteria
- Preliminary Complete Streets alternatives

TAC Meeting #3

- Screening results
- Refined Complete Streets alternatives

TAC Meeting #4

 Screening results, recommended complete streets alternatives

Tribal and community engagement



Roles and Responsibilities

TAC Roles & Responsibilities:

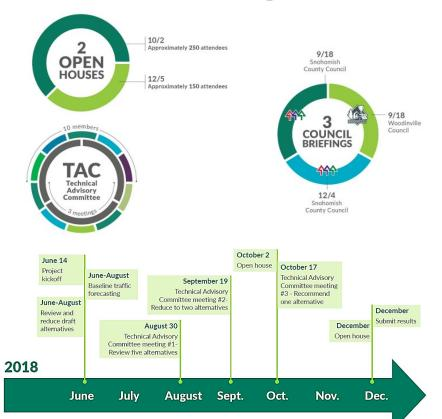
- Attend or be represented at four (4) TAC meetings
- Review technical information provided by WSDOT before, during, and after meetings as needed
- Share information and gather feedback from your elected officials and/or leadership
- Help promote community engagement activities
- Provide strategic advice to WSDOT


Project Team Roles & Responsibilities:

- Provide background materials, data, and collect public input
- Be available to TAC members to answer questions and inform the discussion
- Provide materials and set guidelines for TAC review
- Report back to TAC members on:
 - What we hear from community engagement
 - How the study team considered and addressed TAC input



Previous Engagement







Complete Streets Community Engagement

Objectives:

Ensure public input is meaningfully incorporated throughout the project

 Community engagement meets the intention and requirements of the HEAL Act to center engagement with vulnerable populations and overburdened communities for the project.

 Collaborate with study area agencies and jurisdictions to validate data and alternatives.

Community Engagement Plan

- Project webpage
- Online open house
- Online survey
- Listening sessions





Community Profile

- Project area: 10,000+ people; 3,700 households
- Translation needs: none identified
- 7.3% BIPOC (2.9% Asian, 3.5% Hispanic or Latino, 0.9% Black or African American)
- 3.5% below 200% federal poverty level
- 11% report a disability
- 1% of households without vehicle
- 67th percentile for transportation insecurity
- 70th percentile for health vulnerability

521.05 521.21 522.04 521.22 521.14 522.11 521.08 521.07 519.37 521.12 521.13 519.26 519.12 519.38 218.02 323.19 323.11

Sources: US Census 2022 American Community Survey; USDOT Equitable Transportation Community Explorer



Tribal Coordination

Legal Framework

- Federal and Washington State laws for government-to-government tribal coordination
- o Usual and accustomed areas and treaty rights
- Not initiating formal consultation under Section 106

Coordination Opportunities

- Individual tribal meetings with WSDOT
- Invited membership in all Stakeholder Committees/Groups

Federally Recognized:

- Sauk-Suiattle Indian Tribe
- Snohomish Tribe
- Snoqualmie Tribe
- Stillaguamish Tribe of Indians
- Tulalip Tribes
- Yakama Nation

Non-Federally Recognized:

Duwamish



Engagement Milestones

Timeline	Outreach Milestones	
Summer 2024	Publish project websiteDevelop community engagement plan	
Fall 2024	 Develop community engagement plan Establish and facilitate first Technical Advisory Committee (TAC) meeting 	
Winter 2025	 Start focused engagement Online open house and survey Continued TAC meetings 	
Spring 2025	Online open house and surveyContinued TAC meetings	



Community-based Organizations (CBOs)

- B.I.K.E.S. Club of Snohomish County
- The Church at Maltby
- First Congressional Church of Maltby
- Shepherd of the Hills Lutheran Church
- North Creek Christian Fellowship Seventh-Day Adventist Church
- Maltby Food Bank
- Nature Vision
- The TSF

- Sonna Etienne Foundation
- Others?



Context & Existing Conditions



Complete Streets is how WSDOT designs corridors

RCW 47.04.280, Transportation Policy Goals:

- Preservation
- Safety
- Stewardship
- Mobility
- Economic vitality
- Environment

RCW 47.04.035, Complete Streets:

- The department must incorporate the principles of complete streets with facilities that provide street access with all users in mind, including pedestrians, bicyclists, and public transportation users.
- For state transportation projects starting design on or after July 1, 2022, and that are \$500,000 or more

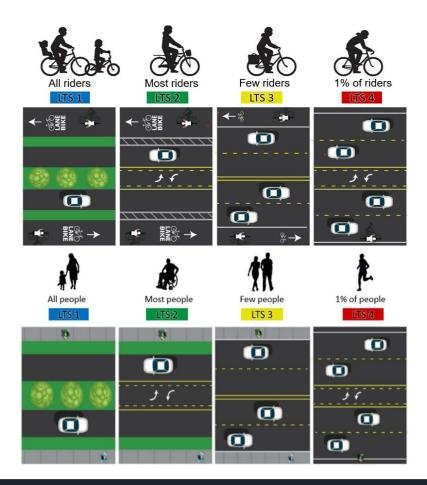




Level of Traffic Stress

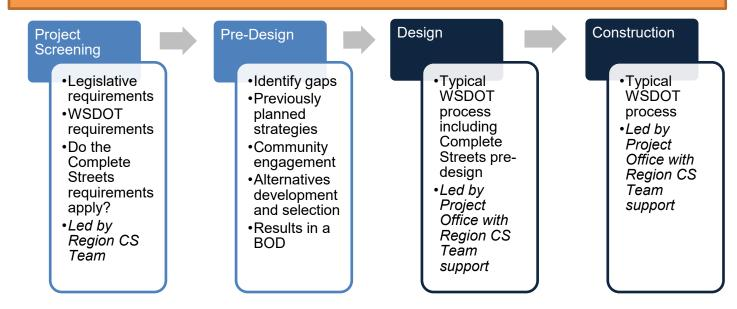
Improve the comfort and safety of active transportation users by:

- Decreasing pedestrian/bicyclist exposure
- Decreasing motor vehicle speed
- Increasing conspicuity for bicyclists and pedestrians
- Increasing predictability of movement of all users through the intersection
- Increasing separation in time and space between motorists, pedestrians, and bicyclists



Our Complete Streets Delivery Process

NWR Complete Streets Team Interdisciplinary Team, Program Management, Planning, Traffic, Maintenance, **Project Offices**, **Engineering Services**, **Landscape Architecture**, Real Estate Services (Bridge and Lighting when needed)





SR 522 Paradise Lake

 Purpose: Replace the existing SR 522 at-grade crossing at Paradise Lake Rd; acquire right-of-way and design a grade-separated interchange.

Work:

- Remove existing signal near SR 524 and Paradise Lake Road elevating SR 522 near SR 524/Maltby Road
- Convert the SR 522 and Paradise Lake Road intersection to an interchange with new on- and off-ramps and roundabouts at the ramp and Paradise Lake Road intersections
- Remove a portion of the existing Paradise Lake Road
- Realign Paradise Lake Road to connect to SR 524/Maltby Road underneath the new elevated SR 522
- Complete Streets: Newly constructed and improved roadways will meet Pedestrian Level of Traffic Stress (PLTS) and Bicycle Level Traffic Stress of 2 or better. (SR 522 mainline exempted)



Existing conditions

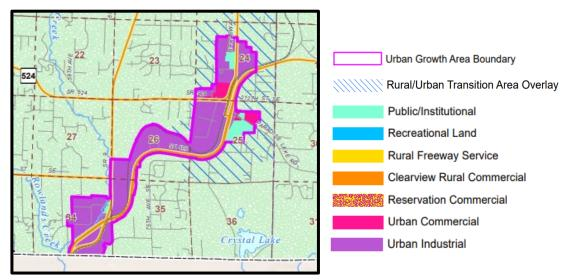




<u>Category</u>	SR 522	SR 524
AADT	35,000 AADT	13,000 AADT
Posted Speed Limit	55/60 mph	35 mph
Functional Classification	Urban Other Freeway/Expressway	Urban Minor Arterial
Access Control	Limited Access Fully Controlled	Managed Access – Class 3
Freight Classification (% Trucks)	T-2 (8.2%)	T-2/T-3 (2.6-12.8%)



Planning context



Snohomish	County GMA	Comprehensive	Plan	Future	I and I Ise	Oct 2021
SHUHUHHISH	County CiviA	Comprehensive	ı ıaıı,	i uluic	Land OSC,	OCL 2021.

			% Change
Growth Area	2011	2035	2011 - 2035
Employment			
Arlington UGA	8,660	20,884	141%
Darrington UGA	500	886	77%
Gold Bar UGA	223	666	199%
Granite Falls UGA	760	2,276	199%
Index UGA	20	25	25%
Lake Stevens LIGA	4 003	7 821	95%
Maltby UGA	3,190	6,374	100%
Marysville UGA	12,316	28,113	128%
Monroe UGA	7,779	11,781	51%
Snohomish UGA	4,871	6,941	42%
Stanwood UGA	3,456	5,723	66%
Sultan UGA	866	2,081	140%
			100/
SW County UGA	187,653	279,479	49%
SW County UGA Rural Areas	187,653 14,693	279,479 23,323	49% 59%



Rail context

- Rail line has been rail-banked
- Very unlikely that a railroad would reestablish the track
- WSDOT in talks with Snohomish County on potential uses
- Current rail infrastructure to be dismantled
- Will not be considered a railroad for purposes of this project's design alternatives



Adjacent Projects

- Stessa Business Park
- 2. Moray Village Development
- 3. Centennial Trail South
- 4. Snohomish Garden Townhomes

Others to be aware of?





Active Transportation – existing conditions

Paradise Lake Rd is identified as a "rural arterial with urban traffic", meaning:

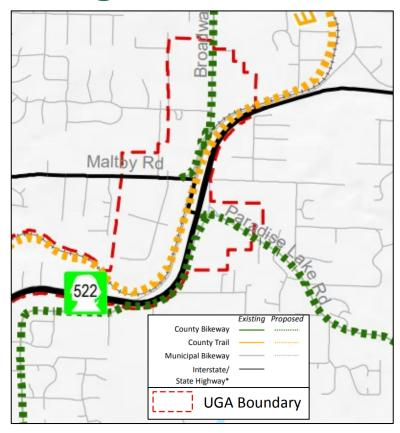
- provides direct connections between UGAs and/or rural areas of more intensive commercial development;
- provides an opportunity for urban-oriented traffic to feed rural arterials with urban traffic from a UGA, rural areas of more intensive development, or Highways of Statewide Significance;
- exhibits ADT higher than the thresholds for urban arterials not designated as ultimate capacity arterials.

Paradise Lake Rd, Bostian Rd, and Broadway Ave are all identified as proposed County Bikeways by the Snohomish County Comprehensive Plan (dotted green line at right).

Centennial Trail South, a 12-mile trail corridor for pedestrians and bicyclists is still under development (dotted yellow line at right).

Nearby active transportation destinations:

- Hidden River Middle School
- Maltby Elementary School
- Paradise Valley Conservation Area
- Maltby Community Park





Project Needs & Complete Streets Concepts

Baseline needs

BN1:

- Reduce the risk of serious collisions and improve the safety.
- There were 232 vehicle crashes within the project limits during 2013 to 2017.
- Of these crashes, 45 resulted in possible injuries, eight resulted in suspected minor injuries, and four resulted in suspected serious injuries.
- Metric: Number of fatal and serious injury crashes per year (CPY).

BN2:

- Reduce traffic congestion and delays.
- SR 522 from Paradise Lake Road to the Snohomish River experiences severe congestion and long travel delays during peak commute hours of the day.
- The current level of service (LOS) at the intersection of SR 522 and SR 524/Paradise Lake Rd is LOS E in the morning peak hour and F in the afternoon peak hour.
- SR 522 serves as a primary access route to the US 2/Stevens Pass Highway from the Seattle Area.
- Metric: LOS



Contextual needs

CN1:

- Create more connectivity for nonmotorized modes of transportation throughout the area to ensure forward compatibility with future needs and projects.
- Metric: Complete non-motorized route through the project limits.

CN2:

- The economic vitality of the area is limited by the inadequacies of the existing infrastructure.
- Metric: Travel times for vehicles crossing SR 522.

CN3:

- There are 12 fish passage barriers within the project limits.
- Metric: Fishpassable water crossing facilities



Concept Review and Discussion

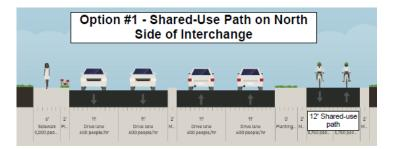
As we review the concepts for meeting Complete Streets, keep the following questions in mind:

- Initial thoughts on these concepts?
- 2. How well do you feel they access various destinations throughout the project area?
- 3. Are there any concepts we're missing that you'd like to see us develop?
- 4. Are there other opportunities or constraints we need to be aware of in the project area?



Complete Streets Discussion

Complete Streets - Concept 1

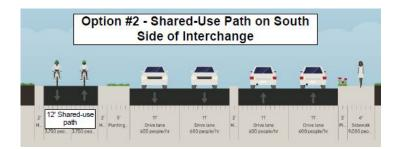






Complete Streets Discussion

Complete Streets – Concept 2





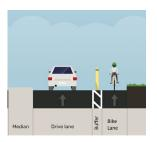


Complete Streets Discussion

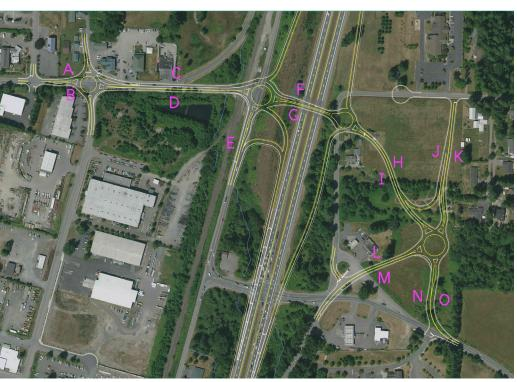
Complete Streets – Basic Conceptual Elements













Concept Discussion

- Initial thoughts on these concepts?
 Do any seem to rise to the top?
- 2. How well do you feel they access various destinations throughout the project area?
- 3. Are there any concepts we're missing that you'd like to see us develop?
- 4. Are there other opportunities or constraints we need to be aware of in the project area?

Join at menti.com | use code: 9515 4558





Technical Advisory Committee (TAC) Schedule

TAC Meeting #1

- Project update
- Existing active transportation conditions
- Complete Streets framework
- Needs and preferences
- Community engagement

TAC Meeting #2

- Draft screening criteria
- Preliminary Complete Streets alternatives

TAC Meeting #3

- Screening results
- Refined Complete Streets alternatives

TAC Meeting #4

 Screening results, recommended complete streets alternatives

Tribal and community engagement



Topics for further discussion

- Driveway access management
- Roundabout locations and limited access ROW
- Facility maintenance
- Others?

Questions?

- **Greg Cook**, Project Engineer | <u>Gregory.Cook@wsdot.wa.gov</u>
- Yan Kuang, Assistant Project Engineer | Yan.Kuang@wsdot.wa.gov
- Chi-Fai Lee, Project Manager / Point of Contact | Chi.Lee@wsdot.wa.gov
- Zachary Howard, Complete Streets Planning Lead | Zachary.Howard@wsdot.wa.gov
- Amber Stanley, Community Engagement Lead | <u>Amber.Stanley@wsdot.wa.gov</u>

