

2023 Washington State

SAFETY REST AREA STRATEGIC PLAN



CONTENTS

SAFETY REST AREA VISION & MISSION
Vision
Mission
GOALS AND STRATEGIES
A plan to improve the Safety Rest Area Program
Addressing changing needs
Sustaining the Safety Rest Area Program
Safety rest area history
The purpose of safety rest areas
PEER STATES AND EMERGING TRENDS
Peer states
Purpose of safety rest areas across the country
Operations management differ from state to state
Safety, security and resilency management
Safety and security
Resiliency
Highway safety
Funding
Facility amenities
Truck parking
Public-private partnerships
STRATEGIC PLAN: GOALS AND FOCUS AREAS
PLAN FRAMEWORK
A collaborative, data-driven plan
Aligned to Washington state's transportation plans
SUMMARY OF GOALS AND STRATEGIES
Goal 1 Safety
Safety discussion
Safety strategies
Goal 2 Financially sustainable operations
Financially sustainable operations discussion
Financially sustainable strategies
Goal 3 Customer experience
Customer experience discussion

Customer experience strategies	30
Goal 4 Commercial vehicle parking	ices in
Commercial vehicle parking discussion	31
Commercial vehicle strategies	33
Goal 5 Resilience	34
Resilience discussion	34
CONCLUSION	36
RESOURCES & GLOSSARY	37
FEDERAL AND STATE LAWS	41
Clarification of federal laws	41
Clarification State laws	44
Appendix A	
Outreach & Customer Survey	51
Appendix B	
Program Overview	79
Appendix C	
Safaty Post Area Program Evaluation Critoria	1/7

TABLE OF FIGURES

FIGURE 1: Washington safety rest areas by location	9
FIGURE 2: Peer state safety rest area annual capital, operations, and maintenance spending	. 12
FIGURE 3: Survey outreach summary	. 53
FIGURE 4: Safety Rest Area Strategic Plan survey poster	. 55
FIGURE 5: Washington safety rest area's servicing communities identified by the Climate and Economic	
Justice Screening Tool	
FIGURE 6: General user responses	
FIGURE 7: Safety rest area usage	
FIGURE 8: All user responses to closure for maintenance	. 58
FIGURE 9: All users total traveling in party and length of stay	. 59
FIGURE 10: All users: amenities requests	. 60
FIGURE 11: All user responses to focus areas	. 61
FIGURE 12: All users parking satisfaction	. 61
FIGURE 13: Users responses to safety and security	. 62
FIGURE 14: User responses to volunteer opportunities	.64
FIGURE 15: Commerical truck users satisfaction with parking and safety	. 65
FIGURE 16: Commercial truck users: alternate parking habits	.66
FIGURE 17: Commercial truck location preference	. 67
FIGURE 18: RV users sanitary dump use and satisfaction	. 68
FIGURE 19: RV users alternative selection for maintenance closure	. 68
FIGURE 20: RV users amenities	. 69
FIGURE 21: All users: highest level of education	. 70
FIGURE 22: All users: average household income	. 71
FIGURE 23: All users: gender identity	. 71
FIGURE 24: All respondents identifying as having a disability	. 72
FIGURE 25: All users responses to inclusivity	. 73
FIGURE 27: Safety rest area timeline	. 80
FIGURE 28: Washington safety rest areas 2015-2020 average annual usage map	. 82
FIGURE 29: I-5 north bound Toutle River Safety Rest Area collisions	. 90
FIGURE 30: Washington safety rest areas encampment density	. 95
FIGURE 31: Washington safety rest area condition rating map	. 99
FIGURE 32: Safety rest area condition assessments	100
FIGURE 33: Washington safety rest area condition rating map	106
FIGURE 34: Washington safety rest areas recreation locations map	111
FIGURE 35: Washington safety rest areas recreation locations map	
FIGURE 36: Washington safety rest areas RV sanitary dump stations	
FIGURE 37: Illegal dumping activities at RV sanitary disposal systems	
FIGURE 38: Washington safety rest area truck parking map	

FIGURE 39: Safety rest areas and alternate service locations for RV sanitary dump stations 136
FIGURE 40: Washington safety rest areas resilience criticality map
FIGURE 41: Program evaluation criteria scoring
FIGURE 42: Safety location results
FIGURE 43: 24-Hour alternative service location results
FIGURE 44: Truck parking results
FIGURE 45: RV, recreation and tourism results
FIGURE 46: Usage location results
FIGURE 47: Resiliency location results
FIGURE 48: Facility location results
FIGURE 49: Customer feedback and other factors location results
FIGURE 50: Traveler evaluation criteria
FIGURE 51: Key for summary
FIGURE 52: Higher rated locations
FIGURE 53: Lower rated locations
FIGURE 54: Summary Results

After months of public outreach and research, the Washington State Department of Transportation is pleased to present the 2023 Safety Rest Area Strategic Plan – the first update in nearly 15 years by our agency. This plan addresses the evolving needs and challenges for sustaining 47 state-owned safety rest areas that currently support 24 million annual users.

Safety rest areas are integral to a multimodal transportation system. Rest areas provide essential services to travelers and freight haulers. They were established to improve traveler safety by providing a place to stop, take a short rest and use the restroom. They have also proven to improve traveler safety by reducing the number of potentially dangerous crashes due to drowsy driving. Safey rest areas also support the state's economy. During the COVID 19 pandemic our crews worked to keep rest areas opened and sanitized to ensure goods and services kept moving throughout our state. And, for many travelers and visitors, rest areas are also a first impression of our state.

User expectations of the Safety Rest Area Program have changed since it was first established in 1965 to include accessibility, safety and more. As part of the planning process and understanding needs of safety rest area users, WSDOT gathered valuable input from travelers, employees, volunteers, law enforcement, commercial truck drivers and other partners. Community engagement was conducted through an online open house, focus groups, public surveys, in-person interviews, employee surveys and spring 2023 open comment forums. To support WSDOT's diversity, equity and inclusion goals, surveys were translated into multiple languages and accessible options were provided.

Rising operating costs due to increasing usage and declining condition of the infrastructure presents challenges in keeping safety rest areas open and operational for the traveling public. Since most safety rest areas were built between 1967 and 1974, they weren't designed to meet current demand for usage, commercial truck parking and traveler safety concerns. The plan identifies key focus areas and strategies to respond to these challenges.

Sustainable safety rest areas are a core element of a healthy, integrated transportation system. They improve safety and system resilience and connect communities through commerce and tourism. WSDOT will use this plan as a guide for future decisions and Legislative requests with a focus on safety, financially sustainable operations, traveler experience, truck parking and resilience.

Sincerely,

Roger Millar, PE, FASCE, FAICP

Secretary of Transportation



SAFETY REST AREA VISION & MISSION

Vision

WSDOT provides a safe, inclusive place for the traveling public to rest in support of safer roads.

Mission

To support the traveling public with a safe, sustainable option for rest during road trips.

GOALS AND STRATEGIES

The Safety Rest Area Program has five focus goal areas: safety, commercial truck parking, sustainable operations, customer experience and resilience. Detailed information is included in the following pages.

A plan to improve the Safety Rest Area Program

The Washington State Department of Transportation's mission is to provide safe, reliable, and cost effective transportation options to improve communities and economic vitality for people and businesses. Safety rest areas are a critical part of that mission, supporting the traveling public and commuters with a safe, sustainable opportunity for needed rest. Safety rest areas serve regional communities throughout the state by supporting commerce, the flow of goods and services, tourism, and recreation.

WSDOT's Safety Rest Area Program includes 47 locations statewide that provide services to 24 million annual users. The program operates RV sanitary dump stations at 20 of those locations. Since the release of the last strategic plan in 2008, Washington has transformed with population growth, expanded commerce, a public health crisis and other critical social changes.

Addressing changing needs



WSDOT's safety rest areas have experienced changes and emerging challenges with increased facilty use and costs, declining facility conditions, insufficient funding and resources, rigid 1956 federal laws¹, people living homeless at safety rest areas and additional truck parking needs².

Adapting to address today's challenges is necessary to stay operational for the future. Washington's safety rest areas are important to travelers as 98 percent of survey respondents felt they are needed,³ and RCW 47.38 was updated to support keeping them open.⁴ Thirty-five of the states safety rest areas were constructed between 1967 and 1974, and 87% are in critical condition. Annual usage and demand for available parking have grown beyond what utilities and commercial truck parking amenities were built to support. With an overall maintenance budget that is not adequately funded, the ability to address traveler's needs coupled with declining building conditions has been limited.

Sustaining the Safety Rest Area Program

WSDOT's safety rest areas have provided locations to support traveler safety across the state for more than 75 years, but many are aging and need significant repair and improvements. 5 Sustaining program operations long-term with the existing capital investment and maintenance budget will not be possible without considerable investment. This plan calls for an investment of \$375-525 million⁶ across the next 15 years to renovate or replace the severly aging sites.

Safety is an ongoing focus for the Safety Rest Area Program for personal and commercial travel. Safety rest areas are proven to reduce crashes by decreasing driver fatigue and distracted driving ⁷ while providing somewhere to stop during severe weather. A 2023 Washington State University study indicated that safety rest areas have reduced 2.94 crashes per rest area during the 2010-2020 study period.8

²³ USC 111: Agreements relating to use of and access to rights-of-way-Interstate System. 1958

See Appendix B- Commercial Truck sections for detailed information about commercial truck drivers' needs, including Federal requirements, hours of service, parking demand, and safety rest area location analysis.

²⁰²² WSDOT safety rest area survey.

HB 1655 added a new section to chapter 47.38 RCW and allows for closures for seasonal reasons, cleaning, maintenance, and repairs.

⁸⁷ percent of safety rest areas were rated as "critical condition" in 2021. More than half of the safety rest area buildings will be 50 years or older by 2031. See Appendix B- safety rest area condition assessments

High-level estimates based on a range from previous WSDOT safety rest area renovations updated for inflation and recent peer state safety rest area renovations (Appendix B - Peer state review) WSDOT data does not include location-specific water & well requirements, expansion, or future inflation. The estimate is based on 20 locations with full renovation and 27 with light renovation.

Some states are attempting to reduce distracted driving by branding safety rest areas as Safe Phone Zones and partnering with insurance companies to raise awareness and provide signage. Source: https://parsippanyfocus.com/2017/06/25/state-creates-highway-safe/

See Appendix B - Washington state safety rest area site evaluation study

Given that 2022 saw the greatest number of deaths on Washington roads and highways since 1990°, crash reduction is more critical than ever. Along with highway safety, safety rest areas are intended to provide a welcoming space for weary travelers as well as others who need stretch legs, use restroom facilities, have mandatory break requirements, etc. Safety concerns such as illegal parking, aggressive panhandling, drug use, prostitution, illegal disposal of trash and waste, vandalism, verbal abuse, domestic disturbances and human trafficking have been identified at some locations throughout the state. Public engagement surveys and WSDOT staff interviews confirm that people do not feel safe in some rest area locations.¹⁰

The state's homelessness crisis, which is felt nationally as well, has led to parking and public health safety concerns at larger safety rest areas near major urban locations. Safety rest areas are intended for short-term visits by the traveling public and freight haulers. Vehicles parking at safety rest areas beyond the legally posted limits has led to ongoing challenges. This is not a societal issue that can be resolved through safety rest area management alone, but is a challenge affecting overall operations and use, increased litter, vandalism, safety concerns by staff and available parking for visitors.

This plan jumpstarts the strategic collaboration needed with the community, the Washington State Legislature, which appropriates funds to the department, visitors and law enforcement partners to support and sustain safety rest area operations across the state while keeping them safe and operational for years to come. In the years ahead, WSDOT will work towards implementing the strategies outlined in the plan with interested parties and partners at the center of the process and by making data-guided decisions rather than decisions based on feelings. To successfully implement these strategies, the program will need appropriate funding and resources to increase program capacity.

Washington Traffic Safety Commission. 2022 Saw the Most Traffic Deaths on Washington Roads since 1990. 2023

Total customer responses indicated that 51 percent of users feel safe at safety rest areas during the day and 13 percent at night. Data indicated a high correlation between feeling unsafe and proximity to large urban locations such as Seattle or Vancouver.
 See Appendix A - Safety

FIGURE 1: Washington safety rest areas by location



Washington's 47 safety rest areas includes 20 locations with RV sanitary dumping facilities and four locations with seasonal or non-standard hours of operations. Five locations have vault toilets without running water. Visit https://wsdot.wa.gov/ for each safety rest area's specific amenities.

PROGRAM OVERVIEW

This section provides information about the history and significant legal actions that define the purpose and function of safety rest areas. Additional information can be found in Appendix B.

Safety rest area history

Following the passage of the Federal-Aid Highway Act of 1956¹¹ authorizing the construction of 41,000 miles of interstate highways, the need for safe locations for travelers to stop developed. In 1958, the American Association of State **Highway Transportation Officials** published guidelines specifying basic amenities for rest areas and a general site configuration.¹² The sites provided restrooms, travel information and places for people to rest on their travels. At the time, limited access of interstate highways often meant that a safety rest area was the only experience that travelers had with the regions that they passed through.




Image Source 1: Colfax Gazette. 1967 Horn School safety rest area

In 1965, the Highway Beautification

Act was signed into law allowing for the continued use of the Highway Trust Fund with matching state funds for landscaping, roadside development and building recreation areas within the right of way. Funds could also be used without state match to preserve and restore scenic beauty. ¹³

"It will give us the opportunity to demonstrate the highway builders' concern with, and ability to serve, the broad range of public interest and human values."

-Charles G Prahl, Washington Director of Highways, 1965

Washington State Director of Highways Charles G. Prahl wrote to transportation planning engineers asking they put particular emphasis on natural beauty sites that could be protected by the acquisition of additional right-of-way. He said that it would be a benefit to the entire highway family:

The state planned to construct 12-15 new rest areas by 1967. Traffic counts demonstrated that as much as 6 percent of all traffic passing a rest area would stop. The first rest area to be completed was the Blue Lake Rest Area.¹⁴

Federal-Aid Highway Act of 1956. Public Law 84-627. Enacted June 29, 1956

¹² AASHTO. A Policy on safety rest areas for the National System of Interstate and Defense Highways 1958.

¹³ The Association of Centers for the Study of Congress. The Highway Beautification Act. Enacted October 22, 1965

See Appendix B Washington safety rest area history

The purpose of safety rest areas

The primary role of safety rest areas is to increase traveler safety reducing crashes on highways. In addition, they benefit all highway users and have helped preserve the natural beauty of many locations in Washington by keeping the undeveloped areas relatively unchanged and providing park-like settings for travelers.

Federal codes are the first source for understanding the purpose and requirements for safety rest areas. Federal code 23 CFR 752.3 ¹⁵ defines a safety rest area as "a roadside facility safely removed from the traveled way with parking and such facilities for the motorist deemed necessary for his rest, relaxation, comfort and information needs." The term is synonymous with "rest and recreation areas."

Included in federal codes ¹⁶ are the following:

- Federal Code 23 CFR 752.5 subsection b and c allows for the placement of vending machines in safety rest areas to dispense food and requires them to be operated through the state licensing agency following the Randolph-Sheppard Act.¹⁷
- Federal Code 23 CFR 752.5 subsection e recommends that a statewide safety rest area plan be developed and that the maintenance of safety rest areas be prioritized at locations most needed by motorists. This section suggests that rural and less developed areas should be prioritized over locations in urban locations. ¹⁸
- 23 USC 111 includes a provision that limits commercial activity. It does not allow for fuel, concessions or other establishments unless the safety rest area existed prior to January 1, 1960. Prior to this date, locations were built with state funding and were not restricted by federal requirements. ¹⁹

¹⁵ Federal Code 23 CFR 752.3 Definitions. 1978

See Appendix B Federal codes

¹⁷ Federal Code 23 CFR 752.5 safety rest areas. 1978

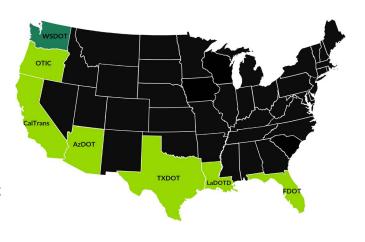
¹⁸ Ibid

¹⁹ 23 USC 111: Agreements relating to use of and access to rights-of-way-Interstate System. 1958

PEER STATES AND EMERGING TRENDS

Peer States

WSDOT reviewed peer states' safety rest area programs to identify emerging trends and benchmarks. Peer states identified included Oregon (OTIC), California (Caltrans), Louisiana (LaDOTD), Arizona (AzDOT), Texas (TxDOT), and Florida (FDOT).²⁰ Oregon and California were considered because they are neighboring states. Louisiana was selected because it is also a port state with other similar attributes to Washington. Arizona and Florida recently published updated plans and provide access to their long-range planning opportunities and, together with Texas, all three have safety rest area facility policies and practices that stand in contrast with those of Washington.



Washington state safety rest areas receive the lowest annual capital, operations, and maintenance funding compared to peer-reviewed states²¹. For example, Oregon outspends Washington by almost double per safety rest area location.

FIGURE 2: Peer state safety rest area annual capital, operations and maintenance spending



Figure 2 depicts the average annual capital, operations and maintenance spending per location for peer states. The graph also provides total locations, total lane miles, total annual capital, operations and maintenance spending for each state

²⁰ Additional states are referenced for specific attributes in Appendix B to provide examples related to specific focus areas.

²¹ See Figure 2 | Peer state safety rest area annual capital, operations and maintenance spending

Oregon's operational budget for each location is based on the data provided by the Oregon Travel Information Council. The Oregon Travel Information Council operates almost all of Oregon's safety rest areas located along interstates. Oregon has 25 safety rest areas. Additional sites not covered in the analysis are managed by state parks and the Oregon Department of Transportation. WSDOT collected information through online research and interviews with transportation partners. Peer states were evaluated in categories including:

- Operations
- Safety & security

Amenities

Emerging trends

Funding

Resiliency

Purpose of safety rest areas across the country

Peer states have similar goals of reducing driver fatigue and providing a positive traveler experience for safety rest area users. Their facilities provide people with similar services, such as a location to stop and rest, use restrooms and interact with information related to surrounding areas.

Generally, peer states follow the American Association of State Highway and Transportation Officials and Federal Highway Administration recommendations of siting safety rest areas at 60-mile/one-hour intervals. Both agencies provide guideline exceptions, such as larger intervals when locations are near large cities or where motorist services are readily available.

California follows a guideline of intervals spaced one-half hours drive time or 30-mile intervals. This was adjusted based on a California study that found fatigue-related collisions started to increase beginning 30 miles from safety rest areas.²²

Operations management differs from state to state

Nationally, most locations are operated by each state's department of transportation. Many of Oregon's safety rest areas are managed by the Oregon Travel Information Council. In 2009, the Oregon Legislature transferred nine locations from the Oregon Department of Transportation to The Oregon Travel Information Council and provided them with dedicated funding from the highway fund to support more robust services. Over the next few years, almost all locations along Oregon's interstates were transferred to The Oregon Travel Information Council. Arizona, California, Louisiana, Florida, and Texas have all or some of their operations, maintenance, and security services performed by contractors as opposed to state workforce.

Safety, security and resilency management

Safety and security

Texas provides security staff 24 hours a day at all their safety rest areas, as well as security cameras for facility monitoring. Florida provides nighttime security at each safety rest area. Louisiana provides armed, overnight security at all locations. In California, CalTrans provides cameras at a few select safety rest areas. The Arizona DOT provides living accomodations to onsite caretakers, who can contact law enforcement as needed. California, Texas, and Arizona safety rest areas provide designated parking spaces and offices for law enforcement to increase highway patrol presence. The Oregon Travel Information Council reaches out to law enforcement for safety concerns and has the statutory authority to provide citations with civil financial penalties when safety rest area rules are violated.

²² University of California, Berkeley. Rest Areas - Reducing Accidents Involving Driver Fatigue. 2010

Resiliency

States across the country experience a variety of weather conditions and utilize their locations to support nearby communities and travelers when weather-related or emergency management needs occur. Almost all states use their safety rest areas to support staging in emergencies. The Florida and Louisiana DOTs use safety rest areas as staging areas during evacuations for hurricanes. Texas safety rest areas offer storm shelters for inclement weather in parts of the state that may be vulnerable to tornadoes or hurricanes.²³ California safety rest areas are used by first responders on an as-needed basis and may act as staging or operation centers during wildfires. Arizona used their locations for staging to support increased demand during COVID-19.²⁴





Image depicts the lobby of Texas safety rest area indicating locations of storm shelters and signage depicting historical tornados. Photographer: Bonnie Hachett, FEMA²⁵

Highway safety

Arizona has partnered with Geico to provide branded signs ahead of safety rest areas which call attention to the approaching facility to stop and safely use cell phones.²⁶ The "Safe Phones Zones"²⁷ promote rest area use appropriate facilty usage and generate non-toll and non-tax revenue that is used to help offset program operation and maintenance costs.

Funding

The Oregon Travel Information Council²⁸ receives \$12.8 million annually from the Oregon State Highway Fund.²⁹ In addition, they receive funding to lease spaces, such as advertising or vending machines. Arizona and Florida

- ²³ Messing With Texas Rest Areas Texas Architect Magazine (texasarchitects.org)
- Locations that were reopened provided no amenities outside of parking.
- New Rest Areas Designed with Tornado Safety in Mind. FEMA. 2020
- ADOT and GEICO encourage motorists to use Safe Phone Zones | ADOT (azdot.gov)
- Safe Phone Zones About
- FY 2021-2023 Final Approved Budget.xlsx (oregontic.com)
- ²⁹ The Oregon Travel Information Council allocation from the Highway State Fund is a statutory requirement.

safety rest area improvements are funded through their respective five-year work programs. Florida receives approximately \$35 million annually, while Arizona receives more than \$12 million annually. Arizona's Facilities Management and Transportation Systems Management and Operations estimate the expected life cycle of below ground safety rest area components to be 30 years and above ground structures to be 15 years. California safety rest areas receive around \$35 million per year from California's State Highway Operation and Protection Program. The program preserves assets within the states highway system, including safety rest areas. Texas' Roadside Facilities Program is provided an annual budget to support 10-year projection plans. Funding sources vary by state. Public-private partnerships among peer states have been relatively nonexistent due to current state and federal restrictions.

Facility amenities

WSDOT evaluated amenities available in peer states to determine benchmarks.³² Most states provide restrooms,

picnic areas, running water, pet exercise areas, vending machines and dedicated parking for cars and trucks. Lesser-available amenities include RV sanitary dump stations, children's play areas, Wi-Fi, EV charging stations, security, and onsite law enforcement. A comparison of amenities indicates that Washington is a national leader in the number of RV sanitary dump locations. Washington provides locations at 42





To the left, an image of Texas Gray County safety rest area which includes interpretive displays, storm shelters, and a wind turbine to supply renewable energy. To the right, an image of Louisiana Tremont safety rest area featuring 0.5 mile of walkways and elevated boardwalks along with 3.5 acres of pollinator habit.

percent of state-owned safety rest area locations compared to 11 percent of California and 6 percent of Texas locations.

In contrast to other states, Washington has opportunities to utilize safety rest areas to support commerce with unique storytelling opportunities of their surrounding communities. Architectural and storytelling designs of peer state facilities are strong. Texas, Florida and Louisiana provide unique designs that connect the rest area to the history of nearby locations and communities. Texas includes amenities such as expanded interpretive displays, storm shelters, playground, and renewable energy. Louisiana has integrated expanded opportunities to connect with nature with elevated boardwalks, walking paths and even pollinator gardens. Florida has expanded amenities at some locations to include fenced pet areas, trails that lead to solar panel farms, nighttime security and free Wi-Fi.

³⁰ Components below ground include mechanical, structural, electrical and water and wastewater. Above-ground structures include structures and electrical components.

Annual funding from TxDOT was not available.

See Appendix B-Peer state review.

Emerging trends

Truck parking

Truck-only rest areas are an emerging trend in many states³³. Initially, these facilities were developed in abandoned rest areas, primarily in urban areas. However, given the rising truck parking shortage, more states are incorporating truck-only locations in planning. However, even minimal facilities create maintenance and upkeep challenges.

Arizona perfromed an in-depth planning process, evaluating their safety rest areas for potential expansion to existing truck parking. Florida is evaluating additional locations for truck parking, including safety rest area location expansions, and has installed the Truck Parking Availability System³⁴ at safety rest areas.³⁵

Several other states are beginning to shift towards truck-only facilities. For example, in Missouri, rather than abandoning safety rest areas, MoDOT converted or has plans to convert several locations to truck-only facilities.³⁶ In an upcoming project, MoDOT³⁷ is converting rest areas that would have been permanently closed to truck parking. The \$3.8 million project includes the removal of the rest area buildings and installation of vault toilets, in addition to the truck parking spaces.³⁸ Missouri notes that the criteria to establish the facilities in the 1960s are no longer needed for the public, as more private businesses now provide the same opportunities.

Some states have concerns with truck-only locations, as those facilities lose the added security that comes with an additional set of eyes from the traveling public. Truck-only locations might require additional security to ensure they do not become locations of easy access to human trafficking. Other states have security concerns related to vandalism. The Virginia Department of Motor Vehicles and Virginia State Police closed weigh stations for truck parking after incidents of litter, destruction, and unsanitary practices.³⁹ Security must be considered to minimize activities often seen at truck-only locations. Washington has several strategies to support increased truck parking.⁴⁰

Public-private partnerships

Due to federal restrictions, public-private partnership opportunities are difficult to secure. In the past, Arizona partnered with Geico to sponsor "Safe Phone Zones" to raise funds for safety rest area maintenance and operations.

With federal regulations restricting commercialization within safety rest areas, in 2006, the Federal Highway Administration developed the Interstate Oasis Program, an option for an off-system public-private partnership.⁴¹ It appears to have had limited success.

³³ See Appendix B Truck-only parking facilities

Daily Commercial. Information highway. 2018

³⁵ Spectrum News. FDOT looks at 11 locations for new I-4 truck stops. 2022

³⁶ Northwest Missouri Rest Area Modifications | Missouri Department of Transportation (modot.org)

Missouri Department of Transportation

LandLine. MoDOT converting rest areas into truck parking. March 2023

³⁹ Virginia DMV won't allow truck drivers to park overnight at Troutville weigh station after "increasing incidents of vandalism" (msn.com)

⁴⁰ See Goal 4 | Commercial Vehicle Parking

See Appendix B Federal Interstate Oasis program

STRATEGIC PLAN: GOALS AND FOCUS AREAS

The Safety Rest Area Program includes information and goals based on the services, funding, and facilities available to the traveling public. Guided by purpose, five focus areas will be addressed as part of the strategic plan: safety, financially sustainable operations, customer experience, commercial vehicle and truck parking and resilience.

	Safety Rest Area Strategic Plan: goals and focus areas
	Safety Promote road safety by providing safe locations for the public and WSDOT employees
	Financially sustainable operations Plan for appropriate levels of long-term operations and maintenance based on safety rest area criticality. Ensure that new and existing facilities are sustainable and support the long-term needs of the transportation system.
	Customer experience Commit to being inclusive and welcoming by enabling value-enhanced customer experiences and services that meet the changing needs of the traveling public.
- B	Commercial vehicles and truck parking Support the freight community by cultivating safe, legal, and clean locations with necessary services in areas that will support crash reduction, ease congestion and improve freight mobility. ⁴²
*	Resilience Build programming and facilities that support healthy communities, combat climate change and support equitable services.

Public safety rest areas alone cannot meet all truck parking needs in the state, but targeted investments can provide additional capacity to address the freight community's growing needs.

PLAN FRAMEWORK

A collaborative, data-driven plan

WSDOT's Safety Rest Area Program has diverse stakeholders, including Washington travelers, commercial vehicle operators and fleet managers, recreational vehicle users, WSDOT employees, local volunteers, law enforcement partners, community members, and social groups, other Washington State agencies, transportation planning partners and other state DOTs. The focus of the engagement process was to develop a plan that was representative and inclusive of all stakeholders.

Engagement included an online open house, public surveys, internal WSDOT employee surveys, site visits and open forums for comments.

<u>©</u>	Transportation data: data collected by WSDOT's Capital Facilities office	
	Prior plans and current federal and state plans	
ÁÀ	Stakeholder consultations	
20	Open house, in-person interviews, stakeholder organization groups	
ı	Public survey	

Supporting resources: safety rest area stakeholder outreach and public survey

Appendix A^{43} provides information on stakeholder outreach performed during the planning process, such as outreach techniques and a summary of findings from various groups.

Aligned to Washington State's transportation plans

This plan establishes the safety rest area organizational vision and mission and sets targets for high levels of service. It was developed using a customer-centric vision in evaluating existing services, opportunities and considerations for the future. In addition, the plan aligns with other relevant Washington transportation plans and resources, including the Washington State Transportation Policy Plan – 2040 and Beyond⁴⁴, the Washington State Department of Transportation Strategic Plan⁴⁵, the 2022 Washington State Freight Plan⁴⁶, the Highway System Plan and the HEAL (Healthy Environment for All) Act.⁴⁷

The WTP is the vision for Washington's transportation system. It contains six goals as established in RCW 47.04.280: preservation, safety, stewardship, mobility, economic vitality and environment.

The WSDOT Strategic Plan has three goals that guide its work: Diversity, Equity and Inclusion, Resilience and Workforce Development. The Safety Rest Area Program seeks to embody these goals in its everyday work and long-term goals.

⁴³ See Appendix A Outreach and Engagement Strategies

Washington State Transportation Policy Plan - 2040 & Beyond

⁴⁵ WSDOT Strategic Plan

⁴⁶ 2022 WSDOT Freight System Plan

WSDOT Environmental Justice HEAL Act

WSDOT Strategic Plan goals



Diversity, Equity, and Inclusion

We strive to advance our culture of belonging and access so that all feel included, supported, valued and safe.



Resilience

Plan and/or invest resources to improve our ability to mitigate, prepare for and respond to emergencies; combat climate change and build a transportation system that provides equitable services, improves multimodal access and supports Washington's long-term resilience.



Workforce Development

"Be an employer of choice by hiring, training, and retaining skilled workers to meet Washington's transportation needs."

SUMMARY OF GOALS AND STRATEGIES

GOAL	STRATEGIES	OUTCOMES
Safety Promote road safety by providing safe locations for the public and WSDOT employees.	 Develop operational & facility safety plans Improve policies & partner for the right levels of enforcement by location Improve drowsy driving safety outcomes 	 Safe locations Safe roads Flexible Improved customer satisfaction
Financially Sustainable Operations Ensure that the Safey Rest Area Program is financially sustainable to support a multimodal transportation system	 Make funding decisions based on data and customer feedback Secure financial resources to address customer needs and operational priorities Explore partnership & new sources of funding 	 Financially sustainable facilities Improved customer satisfaction Ease of use Flexible
Customer Experience The Safety Rest Area Program is committed to being inclusive and welcoming by enabling enriching, value enhanced customer experiences and services that meet the changing needs of the traveling public.	 Provide customers with the facilities and experiences they expect Provide engaging communication with modern technology Improve safety rest area amenities 	Improved customer satisfactionEase of useFlexibleEquity
Truck Parking Support the freight community by cultivating safe, legal and clean locations with necessary services in areas that will support crash reduction, ease congestion and improve freight mobility.	 Increase truck parking capacity Improve communication Address unique commercial driver needs 	 Improved customer satisfaction Safe locations Safe roads Ease of use Equity
Resilience Build programming and facilities that support healthy communities, combat climate change and support equitable services.	 Reduce safety rest area climate impacts Plan for weather & natural disaster events 	 Sustainable environment Improved customer satisfaction Equity

These strategies focus on addressing the short and long-term uses of safety rest areas and their contribution to Washington's multimodal transportation system. WSDOT's goals address improvements in safety and infrastructure while pursuing new and preserving existing partnerships and opportunities. To support sustainable operations, customer data, including new or evolving ways of collecting data, new data will be incorporated into ongoing decisions for safety rest area investments and improvements.

Goal 1 | Safety

Promote road safety by providing safe locations for the public and WSDOT employees.

Safety discussion

Safety rest areas were built to provide respite locations to support highway safety by reducing crashes. WSDOT takes safety seriously. Travelers and staff must feel safe from the time they arrive until the moment they leave.

Personal safety

Personal safety remains a top priority for travelers and staff at safety rest area locations. A 2022 public survey along with an internal employee survey indicated that safety was a top concern when it came to safety rest area usage and operations. In the same 2022 survey, a key emerging theme was limiting unintended usage. Users suggested addressing safety with adding and/or expanding law enforcement patrols, visible cameras, security, updated lighting, improved landscaping with clear lines of sight to the restrooms and parking stalls as close to the buildings as possible.

Like many public spaces, safety rest areas experience a variety of criminal or inappropriate activity, including vandalism, graffiti, illegal trash dumping, and panhandling. These activities are costly to taxpayers and may leave visitors with a poor impression or a sense of risk at the locations where they are present. In some places, primarily in urban areas on the I-5 corridor⁴⁸, reports include the usage of alcohol and drugs, domestic violence, altercations, theft, weapon brandishing and gun violence.

Illegal activity at safety rest areas are not unique to Washington. Many states address safety through increased staffing, enhanced security systems, thoughtful building design, and enforcement. For example, several states surveyed use technology and cameras to support safety rest area enforcement. Ohio is updating some of its safety rest areas with cameras and license-plate readers accessible to the state patrol for safety and security purposes.⁴⁹ Cameras at rest areas may alert the agency of damage or illegal activity but citations or arrests would require partnerships with law enforcement, as WSDOT does not have enforcement authority.

Some safety rest areas have been used for human trafficking⁵⁰ because of their proximity to transportation routes and remote locations.⁵¹ One way Washington strives to be part of the solution to end human trafficking is by leveraging the state's safety rest areas to raise awareness of and support for anti-human trafficking initiatives.

One of the more common safety concerns is individuals staying beyond the posted legal time limits. Safety rest areas are intended for short-term visits that prevent drowsy driving by providing a location for travelers to stop⁵², use the facilities, stretch and move around.

Opportunities exist to improve safety through planning, enforcement and updated policies. While safety rest areas currently operate at sufficient baseline safety standards—including providing information on the nearest emergency responders—a consistent statewide plan for safety rest areas aligned to facility and maintenance standards would support sharing best practices and ensure that information is readily available for new or rotational employees. Further, allowing flexibility for location-specific concerns would provide opportunities to address those needs. Safety could also be addressed by updating outdated rules and regulations.⁵³

Washington State Patrol safety rest area calls indicate that urban safety rest areas experience high-risk and severe situations three times more often than rural locations (data evaluated based on usage percentage totals).

⁴⁹ Ohio Department of Transportation

⁵⁰ For additional information, see Appendix B Human Trafficking

⁵¹ The National Human Trafficking Hotline Resource Center. National Human Trafficking Resources Center 2012

⁵² Commercial Drivers utilize safety rest areas for federally mandated breaks.

WAC 468-32-010 Rest Area Rules were last updated in 1995. See Appendix B Clarification of Federal and State Laws.

Urban facilities have safety challenges that could be more effectively addressed with new site improvements focused on commuters and commercial truckers.

Statewide safety rest area safety facility plans could provide opportunities for addressing equipment upgrades⁵⁴ that support enforcement, including updating and implementing safety rest area-specific safety training focused on personal safety and human trafficking. Longer-term partnership with social service providers and local law enforcement is key to addressing individuals with a wide range of needs – something that rest area attendants are not equipped or suitable to provide.

Highway safety

Safety rest areas were constructed to improve highway safety by providing a place for travelers to stop, stretch and use facilities during their travels, thus reducing the number of drowsy and distracted drivers on the road. In Target Zero, the 2019 Washington State Strategic Highway Safety Plan, and the Washington State Traffic Safety Commission reported that distracted drivers accounted for 30.4 percent of fatal crashes and 29.6 percent of serious injuries, while drowsy drivers were linked to 2.7 percent of fatal crashes and 3.6 percent of serious injuries. Because drowsy driving is self-reported, the number of drowsy-driving incidents is underrepresented. There is no universally accepted definition of fatigue. Research suggests that fatigue may factor in 20-30 percent of crashes.

Drowsy drivers are dangerous drivers. A driver who has been awake for 18 hours experiences cognitive impairment like a driver with a blood alcohol content of .05. After 24 hours of being awake, their level of impairment is closer to a blood alcohol content of .10 or higher. Studies have identified three principal at-risk groups among drivers: males ages 16-29, shift workers, and individuals with sleep problems. Some of the most effective ways of reducing drowsy driving include the consumption of caffeine and taking a short nap.

Washington State University completed a 2023 Washington Safety Rest Area Site Evaluation, which showed that safety rest areas contributed to a reduction of 2.94 crashs per location.⁶⁰ WSDOT's safety rest areas are estimated to provide \$159 million in annual financial savings based on recent crash reduction analysis.⁶¹

To improve highway safety, ensuring that parking availability is maximized at safety rest areas that have the greatest effect on highway safety is essential. Education is also crucial in reducing drowsy-driving crashes. Educational campaigns that focus on the most at-risk drivers will help ensure that drivers are aware of the impacts of drowsiness and ways that they can help reduce their risk for crashes. This plan recommends that work to educate the traveling public continue.

⁵⁴ Examples of equipment upgrades include new/updated security cameras, fencing or building access technology.

Washington State Strategic Highway Safety Plan. 2019

University of California, Berkeley. Rest Areas – Reducing Accidents Involving Driver Fatigue. 2009

Safety and Economic Impacts of Texas Travel Information Centers. https://ftp.dot.state.tx.us/pub/txdot-info/trv/travel-industry/safety-economic-impact-rpt.pdf

⁵⁸ NCSDR/NHTSA Expert Panel on Driver Fatigue & Sleepiness; Drowsy Driving and Automobile Crashes, Report HS 808 707, 1998

⁵⁹ Ibic

⁶⁰ See Appendix B WA State safety rest area site evaluation study

⁶¹ See Appendix B Crash Costs

Safety strategies

S1	Update operational and facility safety plans.
	Recommendations
S1.1	Revise statewide safety rest area facility safety plans to address statewide consistency and individual location security to address location-specific concerns.
S1.2	Test new safety rest area formats and design elements that reduce unintended usage.
S1.3	Enhance onsite safety program as needed with equipment upgrades and expanded enforcement.
S1.4	Update and implement a safety training program to support WSDOT's safety rest area staff.
S2	Expand enforcement policies and partnerships.
	Recommendations
S2.1	Update and post new safety rest area parking and usage rules.
S2.2	Revisit and revise policy and laws to strengthen safety enforcement.
S2.3	Prioritize the elimination of human trafficking in Washington with continued partnership, prevention and outreach.
S2.4	Evaluate existing parking time limits by location type to determine how best to support personal and highway safety and revise as needed.
S 3	Improve drowsy-driving safety outcomes.
	Recommendations
S3.1	Maximize parking availability at safety rest areas with the greatest effect on highway safety in support of Target Zero's 62 focus on drowsy driving.
\$3.2	Work with partner agencies to tailor education and marketing campaigns about the effects of drowsy driving to high-risk drivers.
\$3.3	Enlist partners to create materials for distribution at safety rest areas encouraging activities that reduce the effects of drowsy driving.

Target Zero. Washington State Strategic Highway Safety Plan. 2019

Goal 2 | Financially sustainable operations

Ensure the Safety Rest Area Program is financially sustainable to support a multimodal transportation system.

Financially sustainable operations discussion

The sustainability of the Safety Rest Area Program, including operational viability, facility improvements and traveler safety is dependent on funding. Safety rest areas receive initial investments when facilities are constructed and ongoing financial support for operations, maintenance and preservation. Given that most safety rest areas are well over 50 years old, many are at the end of their useful life and in glaring need of repair or, in some cases, total replacement to avoid closure. The 2021 safety rest area condition assessment indicated that 87 percent of Washington's sites were in critical condition, and 28 safety rest area buildings will be at least 50 years old in the next five years.⁶³ The aging and declining infrastructure makes financial sustainability more important than ever. The program will need funding to renovate or replace aging infrastructure or be faced with the difficult decision of closing aging buildings (at least temporarily) until critical infrastructure improvements can be made.

At East Coast safety rest areas in such states as New Jersey, Maryland, and Delaware—where many locations provide amenities such as gas stations and restaurants—the differences between those facilities and Washington's are striking. The 1956 federal law that established safety rest areas prohibited commercialization, noting "the absence of commercial services means motorists can stop without any pressure to make purchases." Facilities built before the 1956 law were grandfathered in: Their existing services and facilities can lease space to support the ongoing maintenance and capital improvements of their facilities. Meanwhile, almost all WSDOT safety rest areas are limited by this federal law.⁶⁴

Washington's safety rest areas have very few opportunities to generate revenue. Federal and state laws and regulations make creating partnerships and funding options almost impossible. Funding is dependent on limited state funds.

However, there are ways to support the financial needs of safety rest areas or expand existing customer services:

- Using existing WSDOT transportation funding.
 - This s solution will likely include trade-off decisions for other critical transportation projects or highway maintenance needs. The current Move Ahead Washington funding levels do not provide significant improvements for the State's 47 safety rest areas.
- Exploring existing and future partnerships.
 - Public-private partnerships⁶⁵ have limited applications in WSDOT's safety rest areas, given that few locations qualify under current law. Safety rest area partnerships typically generate minimal revenue and may face strong opposition from business owners and local governments. The state could seek changes to laws to reduce the barriers for private party entry in P3 programs. In the last decade, there have been many attempts to overturn the federal ban on commercialization at safety rest areas, but they have not been successful.⁶⁶
 - While it has very few locations nationally, the federal Interstate Oasis Program allows private firms to provide access to facilities close to interstate highways in exchange for signage along the highway. This program may offer additional stopping locations for travelers with limited costs to the state. The program would need to be developed in Washington.

⁶³ See Appendix B Condition Assessments

⁶⁴ See Appendix B Value-added service

⁶⁵ See Appendix B Public-Private Party Partnerships (P3)

⁶⁶ Coalition Speaks Out Against Rest Stop Commercialization. 2/14/2012. Convenience Store News

- Existing partnerships for vending with Washington State Department of Services for the Blind could be further developed. While vending space is leased to Washington State Department of Services for the Blind, per RCW 47.12.120⁶⁷ funding is deposited in the WSDOT's advance right-of-way revolving fund and not directed toward the Safety Rest Area Program.
- Seeking facility sponsorship and advertising.
 - WSDOT's Safety Rest Area Program currently partner with StoreyCo Inc.⁶⁸ to provide travel kiosks at most locations. While this is a benefit for travelers and the space is leased to StoreyCo Inc. per RCW 47.12.120⁶⁹, the funding is deposited in the department's advance right-of-way revolving fund and not directed toward the Safety Rest Area Program.
 - Sponsorship may yield additional funding for safety rest area maintenance and operations needs which are severely underfunded but would not support the existing facilities' long-term improvement and replacement needs.
- Seeking grant opportunities.
 - Grants⁷⁰ offer the opportunity to expand customer benefits related to history, sustainability, recreation or the outdoors. However, funding would not cover the costs of the long-term facility needs, operations or maintenance of the state's existing locations.
- Evaluating the RV sanitary disposal system services⁷¹ and funding structure.
 - Safety rest area's provide 20 RV sanitary dump station locations across the state. A \$3 tab fee is collected from users that support the program. The fee was last increased in 1996 and does not currently support the increasing operational costs⁷² associated with providing the service. No major changes have been made to the program's operations since its inception in the 1980s. A comprehensive evaluation, including work sessions with RV stakeholders to determine whether there are better operational methods that would support users in a financially sustainable way, is needed to assist with future planning.

For the Safety Rest Area Program to support sustainable long-term operations, it must secure financial resources to address customer needs and operational priorities. This will be done by raising awareness of critical funding needs, which will be communicated through the Capital Facilities Asset Management Plan. The program will explore opportunities for partnerships for new sources of funding. Also, existing federal and state laws may need to be revisited⁷³, and possibly updated to enable partnerships and funding that could be directed toward facility improvements.

WSDOT will look to use data in new ways to make decisions. This data will consider how each location supports travelers, the highway system, and the mission of safety rest areas through program weights. These data- and location-driven program measures will prioritize facility improvements for travelers. Long-range plans based on funding availability must be developed to address the number of assets reaching the end of their useful life. The program now faces a time when its locations simultaneously need major improvements to continue to operate safely and efficiently, and decisions will need to be made to ensure that available funds are spent on the most critical locations and needs.

⁶⁷ See Appendix B Federal and State Laws- safety rest area vending and advertising

⁶⁸ See Appendix B StoreyCo

⁶⁹ See Appendix B Federal and State Laws- safety rest area vending and advertising

⁷⁰ See Appendix B Grants

⁷¹ See Appendix B RV Sanitary Dumps

⁷² Sewer rates are on the rise. SeaTac's sewer rates in 2008 had a base rate of \$20.76 and a consumption rate of \$1.79. In 2023, the base rate is \$42.32, and the consumption rate is \$4.44.

⁷³ See Federal Laws

Financially sustainable strategies

F1	Make funding decisions based on data and customer feedback.
	Recommendations
F1.1	Develop data-driven program measures that support safety rest area location prioritization based on the critical needs of the program.
F1.2	Analyze customer feedback and use it to inform funding and investment decisions.
F1.3	Audit RV sanitary stations ⁷⁴ to identify customer needs and develop models for costs and funding to ensure a financially sustainable, long-term program.
F2	Secure financial resources to address customer needs and operational priorities.
	Recommendations
F2.1	Raise awareness of critical safety rest area funding needs.
F2.2	Develop a strategic, scalable long-range safety rest area improvement plan prioritized by need and based on funding availability.
F2.3	Upgrade or replace aging facilities. Maintain or upgrade infrastructure, including water, sewer, and electrical, to ensure safe operations.
F2.4	Optimize federal and state grant opportunities.
F3	Explore partnerships and new sources of funding.
	Recommendations
F3.1	Seek new funding opportunities that will support a long-term, financially sustainable program
F3.2	Explore opportunities for service expansion or replacement outside of highway right of way that could support efficient program investment.
F3.3	Grow partnerships with other states to seek changes to federal laws that limit the ability to provide customers with services that support their needs.

⁷⁴ See Appendix B Recreational Vehicle Users

Goal 3 | Customer experience

The Safety Rest Area Program is committed to being inclusive and welcoming by enabling enriching, value-enhanced customer experiences and services that meet the changing needs of the traveling public.

Customer experience discussion

Washington's safety rest areas often provide one of the first impressions that visitors may have upon stopping when they enter from bordering states or Canada. They can set a tone for what visitors might expect throughout the state and provide an opportunity to educate travelers about the parts of the state through which they are traveling.

Customer experience is critical to facility operations. For decades WSDOT's safety rest areas have been locations for customers to stop, rest and recharge on their travels. Travelers are likely to stop more often if they have facilities at which they enjoy stopping, providing effective safety countermeasures for distracted and drowsy driving.

Safety rest area staff are regularly asked questions by tourists traveling to and through the state. They are trained to provide pleasant customer service but are limited in the types of questions they can answer – for instance, despite frequent questions about places or sights to visit, they cannot offer endorsements of specific options. Opportunities exist to enhance tourism throughout the state to support commerce in the surrounding communities. Many locations provide a traveler information center with brochures about local tourist opportunities alongside highway and community efforts. Modernizing the experience and addressing network and communications capabilities would support providing real-time traveler updates and current information about the beautiful state they are visiting.

It is vital that the state continue to collect customer-experience data. With updated technology, customers could provide regular feedback as they visit locations through short surveys. This data could then be used to support the operational and planning process. The information from the strategic plan will be used to develop other operational standards and a statewide training program to support consistent customer experiences at every location.

Inclusivity

Safety rest areas must be inclusive and supportive of every visitor who stops to utilize the facilities. Most locations were built in the 1970s, and those facilities simply aren't designed to accommodate some of the needs of modern travelers. In addition, signage is often outdated and in need of replacement, for example, to address gender-neutral facilities or family restrooms, better reflect local history information or ensuring signs are consistent and easy for people to find what is needed. When renovating and remodeling facilities, facilities should be designed to include all users and provide additional safety and accessibility options.

It is important to consider design features that create a sense of inclusivity and safety for all users. All locations meet the Americans with Disabilities Act (ADA) accessibility guidelines⁷⁵, yet they do not feel inclusive to all users. In a 2022 customer survey⁷⁶, respondents recommended providing additional accessibility features such as adult changing tables, door hand controls and increasing the number of accessible stalls.

Gender represents a significant inclusivity gap. Users recommended addressing gender-specific needs by providing more family-friendly and gender-neutral facilities. Single parents traveling with children feel uncomfortable sending children of the opposite sex into restrooms without supervision. Transgender people would feel safer with access to gender-neutral bathrooms and visible external cameras.⁷⁷ Many facilities were not designed for women who might be traveling alone. Feedback from users was that they would like to have parking as close to restroom buildings as

⁷⁵ See Appendix B Americans with Disabilities Act (ADA guidelines)

See Appendix A Inclusivity data

⁷⁷ See Appendix B Addressing gender

possible, with no landscaping blocking the view from parking lots.

There is an opportunity to complete a statewide audit on accessibility barriers and challenges by location. For example, the Virginia Department of Transportation gathers ADA information for its safety rest areas by duplicating the federal inspection checklist in a user-friendly mobile application, allowing for an interactive process with users at individual locations. That information is then collected and stored in interactive dashboards within ArcGIS⁷⁸.

Safety rest areas also represent state and historical storytelling and learning opportunities. While there are historical markers at some safety rest areas in Washington, in some cases they lack important landmarks or historical and cultural information about the local tribes.

Customers and community involvement

Community programs add value as they add a sense of place and safety. Feedback from the customer survey and in-person interviews indicated that visitors were less excited about a free cup of coffee than they were about the smiling face providing the coffee itself. Positive customer experiences that make visitors feel welcome, whether it is a free cup of coffee or helping with a community garden, should be a top priority. The Safety Rest Area Program has had free coffee volunteers since the 1980s but has experienced lower participation levels following the program's COVID-related closure.⁷⁹ In the 2022 customer survey, when asked about volunteer opportunities in which users would be interested in participating, litter removal was the most popular option.⁸⁰

Other states support community involvement through a variety of programs at their safety rest areas. Illinois partners with Community Support Systems in a program with its Department of Human Services.⁸¹ California is now offering incentives to volunteer groups, including \$250 for litter pickup to help maintain their roads.⁸² Michigan State University and its Master Gardener Volunteer projects have designed and installed several flower displays at locations and hosted events to promote them.⁸³ To support additional community activities, resources are needed to streamline and scale participation.⁸⁴

People living unsheltered at safety rest areas

Homelessness is a systemic, nationwide issue whose effects are evident in Washington including state rights of way and safety rest areas. There are many root causes at play, including unemployment, poverty, physical and mental health issues and addiction, but the overarching need to move people on the path to safe, stable housing is affordable housing.⁸⁵

As a transportation agency, WSDOT does not have the staff, resources, or expertise to address the underlying causes of homelessness alone – and so must work with various partners including local governments, social service outreach and law enforcement.⁸⁶

The Safety Rest Area Program is committed to being inclusive and welcoming by enabling enriching, value-enhanced customer experiences and services that meet the changing needs of the traveling public. As the program shifts to meet those needs, WSDOT seeks to build safety and community by ensuring that they are welcoming to all. This can be done by:

- Measuring VDOT safety rest area compliance. Timmons Group GIS. 2016
- ⁷⁹ See Appendix B Free coffee program
- 80 See Appendix B Community involvement
- 81 Community Support Services https://csscares.org/community-integration-services/
- ⁸² Caltrans Launches New Program Offering Volunteers up to \$250 for Highway Litter Removal as Part of Clean California. 2021 https://dot.ca.gov/news-releases/news-release-2021-031
- 83 See Appendix B Community involvement
- Additional research would need to be completed on community activities of interest to ensure that they align with existing state laws and RCW 41.06.380
- 85 Support for homelessness with the state's right of way, including safety rest areas, must come from a multi-agency response.
- Washington State Department of Transportation. Public Health Associated with Homeless Encampments on Department Owned Rights of Way. Nov 2022

- Connecting individuals in need of support with statewide 211 resources.
- Supporting inclusive safety rest areas with features and amenities that welcome all users. As locations are renovated or replaced, they will incorporate updated, modern features that address the traveling public's needs.
- Support nearby communities with volunteer programs at safety rest areas that are flexible enough to recognize volunteer groups and interests and area equitably administed.

Customer experience strategies

C1	Provide customers with the facilities and experiences they expect.
	Recommendations
C1.1	Create consistent statewide safety rest area experiences with new operational standards and training opportunities based on location type (urban or rural).
C1.2	Conduct ongoing safety rest area surveys to benchmark experiences related to safety, cleanliness, parking and other services.
C1.3	Leverage customer feedback into data- and experience-driven operational, planning and funding decisions.
C2	Provide engaging communication with modern technology.
	Recommendations
C2.1	Utilize safety rest areas as storytelling opportunities to share the history, culture, land acknowledgements of local tribes and the natural beauty of Washington.
C2.2	Address network and communications capabilities at existing safety rest areas to better support engagement with the public.
C3	Prioritize the improvement of safety rest area services and amenities.
	Recommendations
C3.1	Complete a statewide audit on inclusivity barriers including accessibility challenges by location. This will include recommendations beyond the 2008 ADA audit and legal requirements.
C3.2	When renovating or replacing facilities, modernize facilities to ensure they support all users' needs.
C3.3	Strive for consistent customer experiences through community and agency partnerships.
C3.4	Install safety rest area signage where necessary to ensure equal representation for all users.
C4	Facilitate community activities.
	Recommendations
C4.1	Ensure that statewide policies and guidance for community activities at safety rest areas support inclusion and revise them if needed.
C4.2	Develop an efficient, simple volunteer intake process that removes barriers to participation and promotes volunteer and community activities.
C4.3	Offer new and engaging opportunities to support efforts that foster safe, sustainable, and litter-free safety rest areas.
C4.4	Install safety rest area signage where necessary to ensure equal representation for all users.

Goal 4 | Commercial vehicle parking

Support commercial vehicle drivers by cultivating safe, legal and clean locations with necessary services in areas that will support crash reduction, ease congestion on state highways and improve freight mobility.

Commercial vehicle parking discussion⁸⁷

Just as it is a challenge nationally, Washington lacks adequate safe, reliably available commercial truck parking, especially along major corridors. Public safety rest areas alone cannot meet all the truck parking needs in the state – but the strategic planning process, followed by targeted investments, could provide additional capacity to address the freight community's growing needs.

In Washington, commercial trucks move more than \$40 million in goods and services every hour.⁸⁸ When trucks do not have adequate access to truck parking it creates safety concerns, affects the environment and hurts Washington's economy.

Truck parking is not a new concern. In a national 2019 Jason's Law Truck Parking update, 75 percent of truck drivers reported problems finding safe parking one or more times per week. Truck drivers in Washington state face similar difficulties finding truck parking. Among respondents that participated in WSDOT's 2016 Washington State Truck Parking Study survey, 60 percent indicated taking an hour or longer to find overnight truck parking. The 2022 safety rest area customer survey indicated that a lack of truck parking causes drivers to take more safety risks by parking in undesignated and unsafe locations, and crash data indicates that injury and fatal truck crashes near safety rest areas are on the rise.⁸⁹ Sixty-five percent of respondents parked on a highway ramp or shoulder when they could not find parking in safety rest areas.⁹⁰

The safety rest area truck parking analysis evaluated results from previous work in the 2021 Washington State Truck Parking Workshop⁹¹, the 2021 Washington State Joint Transportation Committee recommendations⁹² and the 2022 Washington Truck Parking Assessment⁹³ and included results specific to locations as part of the plan. These results were evaluated and connected to the 2022 safety rest area customer survey and safety rest area facility data.

The findings indicated the following:

- Additional truck parking is needed at both safety rest areas and truck stops in Washington.
- Competition between trucks and RVs for parking at safety rest areas has become a concern for commercial trucks.⁹⁴
- Commercial truck drivers would like to see more of the amenities they see in rest areas in other states, such as ample parking for their larger trucks, pet areas, more vending options, availability of water bottle filling stations, hot water stations for instant foods, and up-to-date facilities.⁹⁵
- Visitors were very appreciative of safety rest areas attendant staff but also concerned with overall communication. Drivers indicated concerns with staying up to date with temporary closures either for planned

⁸⁷ For additional information see Appendix B Commercial Trucks

Washington Council on International Trade. https://wcit.org/

⁸⁹ For additional information, see <u>Appendix B Commercial truck crash data</u>

⁹⁰ See Appendix A - Commercial truck drivers. This is consistent with the findings from the 2022 Truck Parking Assessment.

⁹¹ 2021 Washington State Truck Parking Workshop. WSDOT. June 2021

⁹² WA JTC Truck Parking Action Plan. Dec 2021. Action Plan Supplement (wa.gov)

⁹³ 2022 WSDOT Freight System Plan- Appendix H: Washington Truck Parking Assessment. 2022

This was a recommended opportunity from the 2021 WA State Truck Parking Workshop and comments from truck drivers in the 2022 safety rest area customer survey.

⁹⁵ See Appendix A - Commercial truck drivers

maintenance or emergency repairs and ensuring that information was easy to find. They would appreciate live updates at each location, including travel times between locations and location closures.⁹⁶

- Safety was a common theme, and 42 percent of drivers indicated they were unsatisfied with safety and security. Commercial truck drivers would like to see safety addressed with additional law enforcement visibility and updated facilities.⁹⁷
- The safety rest area truck parking analysis identified the I-5 northbound and southbound Smokey Point, I-5 southbound Silver Lake, I-5 northbound Sea-Tac and I-5 northbound and southbound Gee Creek Safety Rest Areas as high-potential options for truck parking expansion opportunities. Additional locations for further assessment of truck parking changes include I-5 southbound Maytown, I-5 northbound Scatter Creek, I-90 eastbound and wetbound Sprague Lake, 1-90 eastbound and westbound Ryegrass, and 1-90 eastbound and westbound Schrag.

WSDOT recognizes the importance of commercial truck drivers and the need to increase available parking. The strategies outlined below are a guide, and their efforts will be led by several WSDOT divisions. The three strategies addressing commercial truck driver needs include increasing truck parking capacity, improving operational communications and addressing the specific needs of truck drivers.

Increasing truck parking may include a change to the existing formats of safety rest areas and will involve tradeoff decisions between travelers and facilities. If a decision is reached to convert any rest area to truck-only locations, ongoing maintenance will still be required. Improving communications and enabling real-time information will require network updates at existing facilities, an effort that would also support Truck Parking Information Management Systems. Addressing some of the specific needs of truck drivers may align with additional user groups even though they vary from those of standard auto and RV drivers.

⁹⁶ See Appendix A - Commercial truck drivers

⁹⁷ See Appendix A Commercial Truck Drivers Feedback

These safety rest areas are located along freight corridors with the highest congestion; have ample water rights or the availability of municipal water to support expansion; and have concerns with undesignated parking in the area, indicating a need for additional truck parking

⁹⁹ Schrag is currently experiencing water nitrate concerns which may impact the long-term viability of this location.

See Appendix B Truck-only parking facilities

Commercial vehicle strategies

CV1	Increase truck parking capacity. 101
	Recommendations
CV1.1	Pilot alternative safety rest area formats to increase truck parking spaces, such as urban safety rest area locations or truck-only parking locations.
CV1.2	Evaluate opportunities for expanded truck parking opportunities at safety rest areas and adjacent property.
CV1.3	Support and elevate private commercial truck parking locations through partnership with WSDOT's Rail, Freight and Ports division.
CV1.4	Reduce RV and commercial truck parking competition with clear parking limits for both RV and commercial truck users.
CV2	Expand technology capabilities.
	Recommendations
CV2.1	Expand network capabilities at existing safety rest areas to incorporate cameras, Truck Parking Management System (TPMS), and security and enforcement, as needed.
CV2.2	Cultivate partnerships to expand TPMS to cover remaining safety rest areas on critical freight routes with limited access to alternative locations.
CV3	Address specific commercial driver needs.
	Recommendations
CV3.1	Work closely with the trucking industry to foster support for initiatives related to health and well-being, the safety of female drivers, and human trafficking awareness training.
CV3.2	Incorporate feedback from commercial truck drivers and customer surveys to update design guidelines.

Public safety rest areas alone cannot meet all truck parking needs in the state, but targeted investments can provide additional capacity to address the freight community's growing needs.

Goal 5 | Resilience

Build facilities that sustain healthy communities, combat climate change and provide equitable services.

Resilience discussion

Washington is not immune to the impacts of climate change with increasing wildfire activity, inclement weather and unsafe air quality that was once uncommon in the Pacific Northwest, particularly the western half of the Cascade Mountains. Safety rest areas have an essential role in reducing the effects of environmental changes and improving sustainability for the future. Focus areas include reducing the environmental impacts caused by safety rest areas, facilitating community sustainability activities and education, and planning for weather events and natural or manmade disasters.

Sustainability efforts

Safety rest area sustainability is an essential, growing focus. WSDOT implemented several sustainable upgrades at safety rest areas in 2020, including replacing toilets with low-flow¹⁰² options and LED lighting.¹⁰³ However, more needed improvements are necessary.

More sustainability upgrades are possible with operational and process changes or, when locations are modified, design features. It should be noted that some upgrades could be challenging due to costs and the remote locations of some safety rest areas.

Across the country, sustainable practices such as green and LEED building concepts, operational changes, and public education have been incorporated into the programs. For example, in Florida, North Carolina, Colorado, Georgia and Vermont¹⁰⁴ safety rest areas were either constructed or renovated to reduce energy usage and minimize environmental impacts while saving money.¹⁰⁵

Most sustainable strategies incorporated into safety rest area design are like those used in other buildings. Safety rest areas differ from them in a few key areas:

- Safety rest areas have large parking lots and large impervious surfaces. Pavement material and landscaping that address stormwater runoff, ongoing maintenance and water usage are essential.
- Most safety rest area users visit locations in under 15 minutes. Visitors can be kept comfortable using passive lighting, heating, cooling and minimal energy usage.
- Washington safety rest areas use more than 46 million gallons of water per year¹⁰⁶ more than 75 percent
 of safety rest area visitors stop to use the facilities. Addressing water usage and conservation will produce
 substantial, lasting benefits.

The next step is developing a statewide sustainability framework for safety rest areas and aligning measures to track improvements. Given the storytelling opportunities that safety rest areas provide, locations can further efforts by providing information about how WSDOT supports sustainability and things that individuals can do at home to help.

Some locations are limited by the existing septic system and are unable to support low-flow design toilets.

¹⁰³ Sustainability data has not been collected to evaluate improvement impacts or to benchmark each location's performance.

¹⁰⁴ See Appendix B Peer State Sustainability Review

U.S. Department of Transportation. Sustainable Rest Area Design and Operations. October 2017

¹⁰⁶ Estimated 2021 safety rest area gallons used is 46.8 million.

WSDOT sustainability work is completed in several areas of WSDOT, and the framework would outline and summarize organizational practices specific to safety rest areas.

Resilient operations

WSDOT works to be more resilient by planning and/or investing resources to improve our ability to mitigate, prepare for and respond to emergencies; combat climate change; and build a transportation system that provides equitable services, improves multimodal access, and supports Washington's long-term resilience.

Many Washington safety rest areas are located along state roadways that were part of WSDOT's climate vulnerability assessment and would be vital to supporting operations during a crisis.

As COVID-19 demonstrated, an unplanned emergency that shuts down public restrooms can leave essential service providers such as commercial truck drivers in need of facilities. Safety rest areas become essential when public locations cannot open due to unplanned events. During a crisis, safety rest areas can provide restrooms, potable water, parking, and electricity.

Safety rest areas could serve as staging areas to support on-demand needs for WSDOT staff and essential service providers in an emergency. To plan for weather events, Florida now has generators at their safety rest areas for use during power outages that first-responders can also use during emergency situations.¹⁰⁸ Texas, Florida, Mississippi, and Louisiana also use their facilities for hurricane evacuation and to stage fuel trucks.

Texas facilities in tornado-prone areas now have tornado shelters¹⁰⁹ built to FEMA guidelines as part of their designs. They also incorporate information depicting the area's historical tornadoes, increasing travelers' awareness of their risk.

One important reason Washington safety rest areas would benefit from using generators: when power goes out, sites using well water lose their ability to provide potable water and must be closed until water safety tests can be performed.

It is important that safety rest areas support sustainability efforts discussed in this section such as LED lighting and low-flow toilets and provide essential services during emergencies and public health crises.

Resilience Strategies

R1	Reduce safety rest area environmental effects.
	Recommendations
R1.1	Develop statewide safety rest area sustainability framework.
R1.2	Expand opportunities to minimize energy usage and conserve resources.
R1.3	Increase sustainability education and outreach by demonstrating and promoting meaningful measures at each safety rest area.
R2	Plan for weather events and natural or manmade disasters.
	Recommendations
R2.1	Implement policies and guidance for safety rest areas tailored to support resiliency-planning effectiveness.

Assessment of Colorado Department of Transportation Rest Areas for Sustainability Improvements and Highway Corridors and Facilities for Alternative Energy Use. 2011

FEMA. https://www.fema.gov/sites/default/files/2020-07/rest-areas-tornado-safety.pdf

R1	Reduce safety rest area environmental effects.
R2.2	Partner with 211, Washington's database of community and emergency-response resources, to incorporate signage and informational resources within safety rest areas to support crisis response and natural and manmade disaster evacuations.
R2.3	Update facility infrastructure on critical resiliency routes to ensure that safety rest areas remain open and available in times of crisis or disaster.

CONCLUSION

The Safety Rest Area Program has a proud history of providing welcoming, customer-friendly locations that support safety across the state for more than 75 years. The safety of customers and WSDOT employees are at the heart of the agency's operations. WSDOT's strategies focus on the future of safety rest area maintenance and operations while providing sustainable services that are relied on by travelers from near and far.

It's WSDOT's intention to create safety rest area locations that support safety, commerce, freight movement and equitable and engaging experiences that reflect the values of Washington travelers. The successful implementation of the 2023 Safety Rest Area Strategic Plan will involve data-driven decisions and a higher level of integration across the agency, utilizing customer feedback and community and agency partnerships. To accomplish these goals, WSDOT's Safety Rest Area Program will need support to overcome barriers, including insufficient funding, resource constraints, program capacity and changes to existing laws that don't align with customer needs.

This new strategic plan launches another 75 years of providing the traveling public with welcoming, safe and operational facilities across the state.

RESOURCES & GLOSSARY

Term	Definition	Additional Resources
AADT	Annual average daily traffic	https://www.fhwa.dot.gov/ policyinformation/tmguide/tmg_2013/ glossary-of-terms.cfm
AADTT	Annual average daily truck traffic	https://www.fhwa.dot.gov/ policyinformation/tmguide/tmg_2013/ glossary-of-terms.cfm
AASHTO	American Association of State Highway and Transportation Officials. Formerly known as AASHO, American Association of Highway Officials. The name was changed on November 13, 1973.	https://transportation.org/
Accessibility	A person with a disability is afforded the opportunity to acquire the same information, engage in the same interactions, and enjoy the same services as a person without a disability in an equally effective and integrated manner, with substantially equivalent ease of use.	
ACFR	Annual comprehensive financial reports	
ADA	Americans with Disabilities Act	https://www.ada.gov/
ADAAG	Americans with Disabilities Act accessibility guidelines	https://www.ada.gov/law-and-regs/design-standards/
ADEQ	Arizona Department of Environmental Quality	https://www.azdeq.gov/
ADOT	Arizona Department of Transportation	https://azdot.gov/
ADT	Average daily traffic	
AGFD	Arizona Game and Fish Department	https://www.azgfd.com/
ASL	Alternate service location	
ASLD	Arizona State Land Department	https://land.az.gov/
ASO	Alternative stopping opportunities	
BLM	Bureau of Land Management	https://www.blm.gov/
BNSF	Burlington Northern Santa Fe	https://www.bnsf.com/
Camper	A structure designed to be mounted upon a motor vehicle which provides facilities for human habitation or for temporary outdoor or recreational lodging and which is five feet or more in overall length and five feet or more in height from its floor to its ceiling when fully extended.	

Term	Definition	Additional Resources
Capital assets	Real and personal property used in operations above a specified value that the government intends to use or keep for more than one year. Capital assets include land and land rights; buildings and their furnishings, fixtures, and furniture; infrastructure assets; and tangible assets such as equipment, machinery,	
CCDOT	vehicles, and tools. Caltrans California Department of Transportation	https://dot.ca.gov/
CCTV	Closed-circuit television	
CFR	Code of Federal Regulations	
Climate and Economic Justice Screening Tool	A tool created to identify communities experiencing burdens related to climate change, energy, health, housing, legacy pollution, transportation, water and wastewater, and workforce development.	https://screeningtool.geoplatform.gov/en/#3/56.53/-125.56
CPDM	Capital Program Development and Management Division	
Crash	An event that produces injury and/or serious property damage, involves a motor vehicle in transport, and occurs on a trafficway or while the vehicle is still in motion after leaving the trafficway.	
DHF	Design hourly function	
Distracted driver	A driver engaging in any activity that diverts attention from driving including talking or texting, eating or drinking, conversing with people in the vehicle, or adjusting the entertainment or navigation systems – anything that takes attention away from the task of safe driving.	
DMS	Dynamic messaging sign	
DOT	Department of transportation	
EB	Eastbound	
EJ	Environmental justice	
EPA	Environmental Protection Agency	https://www.epa.gov/
Fatality rate	The ratio of the total number of fatalities to the number of vehicle miles traveled (VMT, in ### VMT) in a calendar year.	
Fatigue	A result of physical or mental exertion that impairs performance.	
FCC	Federal Communication Commission	https://www.fcc.gov/
FDOT	Florida Department of Transportation	https://www.fdot.gov/
FEMA National Risk Index	A tool used to identify communities most at risk to natural hazards.	https://www.fema.gov/flood-maps/ products-tools/national-risk-index
FHWA	Federal Highway Administration	https://highways.dot.gov/

Term	Definition	Additional Resources
FMCSA	Federal Motor Carrier Safety Administrator	
GIS	Geographic Information System	
Heavy truck	A commercial-motor vehicle having an unloaded	
	weight of three tons or more or a loaded weight of	
	five tons or more; but does not include a passenger	
	vehicle, an ambulance, or any police or fire	
	department vehicle.	
HOS	Hours of service	
IFMA	International Facility Management Association	https://www.ifma.org/
ITD	Idaho Transportation Department	https://itd.idaho.gov/
LTE	Long-term evolution	
MNDOT	Minnesota Department of Transportation	https://www.dot.state.mn.us/
Motor home	Motor vehicles originally designed, reconstructed, or	
	permanently altered to provide facilities for human	
	habitation, which include lodging and cooking or	
	sewage disposal, and is enclosed within a solid body	
	shell with the vehicle, but excludes a camper or like	
	unit constructed separately and affixed to a motor	
	vehicle.	
MP	Milepost	
MPD	Multimodal Planning Division	
MUTCD	Manual on Uniform Traffic Control Devices for Streets and Highways	https://mutcd.fhwa.dot.gov/
NAAQS	National Ambient Air Quality Standard	https://www.epa.gov/criteria-air-
		pollutants/naaqs-table
NATSO	National Association of Truck Stop Operators	https://www.natso.com/
NB	Northbound	
NDOT	Nevada Department of Transportation	https://www.dot.nv.gov/
NMDOT	New Mexico Department of Transportation	https://www.dot.nm.gov/
NRCS	Natural Resources Conservation Service	https://www.nrcs.usda.gov/
NWP	Nationwide permit	
PHS on the web map	Priority Habitats and Species: a tool used to identify	https://geodataservices.wdfw.wa.gov/hp/
	endangered species and habitats throughout the state	phs/
	of Washington.	
PMT	Project management team	
RCW	Revised Code of Washington	
ROW	Right-of-way or right of way	
Rural	Any area not defined as "urban". An urban area	
	is a geographic area fewer than 10 miles from a	
	population center of 30,000 people or more.	
SB	Southbound	

SDOT South Dakota Department of Transportation https://dot.sd.gov/ Serious injury Any severe injury including skull fractures, internal injuries, broken or distorted limbs, unconsciousness, severe lacerations, or severe burns that renders the person unable to leave the scene without assistance. SHOPP California State Highway Operation and Protection Program Social Vulnerability A tool used to identify communities most at risk to human suffering and financial loss in a disaster. State of good repair The condition for an asset or facility to operate at a sufficient level of performance resulting from controlled maintenance pursuant to operating	۱ [Definition	Additional Resources
Serious injury Any severe injury including skull fractures, internal injuries, broken or distorted limbs, unconsciousness, severe lacerations, or severe burns that renders the person unable to leave the scene without assistance. SHOPP California State Highway Operation and Protection Program Social Vulnerability Index A tool used to identify communities most at risk to human suffering and financial loss in a disaster. State of good repair The condition for an asset or facility to operate at a sufficient level of performance resulting from	S	Standard deviation	
injuries, broken or distorted limbs, unconsciousness, severe lacerations, or severe burns that renders the person unable to leave the scene without assistance. SHOPP California State Highway Operation and Protection Program A tool used to identify communities most at risk to human suffering and financial loss in a disaster. State of good repair The condition for an asset or facility to operate at a sufficient level of performance resulting from	T S	South Dakota Department of Transportation	https://dot.sd.gov/
severe lacerations, or severe burns that renders the person unable to leave the scene without assistance. SHOPP California State Highway Operation and Protection Program Social Vulnerability Index A tool used to identify communities most at risk to human suffering and financial loss in a disaster. State of good repair The condition for an asset or facility to operate at a sufficient level of performance resulting from	s injury A	injury Any severe injury including skull fractures, internal	
person unable to leave the scene without assistance. SHOPP California State Highway Operation and Protection Program Social Vulnerability Index A tool used to identify communities most at risk to human suffering and financial loss in a disaster. State of good repair The condition for an asset or facility to operate at a sufficient level of performance resulting from			
SHOPP California State Highway Operation and Protection Program Social Vulnerability Index A tool used to identify communities most at risk to human suffering and financial loss in a disaster. State of good repair The condition for an asset or facility to operate at a sufficient level of performance resulting from			
Program Social Vulnerability Index A tool used to identify communities most at risk to human suffering and financial loss in a disaster. State of good repair The condition for an asset or facility to operate at a sufficient level of performance resulting from		·	
Social Vulnerability Index A tool used to identify communities most at risk to https://www.atsdr.cdc.gov/placeandhealth/svi/index.html State of good repair The condition for an asset or facility to operate at a sufficient level of performance resulting from			
Social Vulnerability Index Index A tool used to identify communities most at risk to human suffering and financial loss in a disaster. State of good repair The condition for an asset or facility to operate at a sufficient level of performance resulting from	P	Program	
Index human suffering and financial loss in a disaster. State of good repair The condition for an asset or facility to operate at a sufficient level of performance resulting from			
State of good repair The condition for an asset or facility to operate at a sufficient level of performance resulting from	•		
at a sufficient level of performance resulting from			placeandhealth/svi/index.html
	- '		
controlled maintenance pursuant to operating			
		· · · · · · · · · · · · · · · · · · ·	
procedures; maintenance manuals; and applicable	1 7		
federal, state, and local code and health department			
standards.			
TAC Technical advisory committee			
Target Zero Washington's goal of zero deaths and zero serious https://targetzero.com/			https://targetzero.com/
injuries on roadways by 2030.			
Target Zero Priority Factors occurring in at least 25 percent of total Level One fatalities (e.g., impairment, distraction, speeding).	· · · · · ·	The state of the s	
		7 1 0	
Target Zero Priority Factors occurring in less than 25 percent of total Level Two fatalities (e.g., unrestrained occupants, pedestrians			
and bicyclists, motorcyclists).			
TPAS Truck Parking Availability System			
Travel trailer A trailer built on a single chassis transportable upon			
the public streets and highways that is designed to be			
used as a temporary dwelling without a permanent			
foundation and may be used without being connected			
to utilities.			
TSM&O / TSMO Transportation Systems Management and Operation	O / TSMO T	/ TSMO Transportation Systems Management and Operation	
TxDOT Texas Department of Transportation https://www.txdot.gov/	Г Т	Texas Department of Transportation	https://www.txdot.gov/
UDOT Utah Department of Transportation https://www.udot.utah.gov/	U	Utah Department of Transportation	https://www.udot.utah.gov/
UPRR Union Pacific Railroad http://www.up.com/	U	Union Pacific Railroad	http://www.up.com/
Urban A geographic area fewer than 10 miles from a	Д	A geographic area fewer than 10 miles from a	
population center of 30,000 people or more.	р	population center of 30,000 people or more.	
USC United State Code https://en.wikipedia.org/wiki/United_State	U	United State Code	https://en.wikipedia.org/wiki/United_States_ Code
USFS United States Forest Service https://www.fs.usda.gov/	U	United States Forest Service	https://www.fs.usda.gov/
USFWS United States Fish and Wildlife Service https://www.fws.gov/	'S L	United States Fish and Wildlife Service	https://www.fws.gov/
Vehicle miles traveled	e miles traveled T	miles traveled The total annual miles of vehicle travel.	
WB Westbound	V	Westbound	

Term	Definition	Additional Resources
WDFW	Washington Department of Fish and Wildlife	https://wdfw.wa.gov/
WSDOT	Washington Department of Transportation	https://wsdot.wa.gov/

FEDERAL AND STATE LAWS

Clarification of federal laws

Clarification of federal laws

Federal code 23 CFR 752.3 defines a safety rest area as

"A roadside facility safely removed from the traveled way with parking and such facilities for the motorist deemed necessary for his rest, relaxation, comfort, and information needs. The term is synonymous with "rest and recreation areas."

Regulatory restrictions for interstate safety rest areas. (23CFR752.5) [1983 c 194 § 22.]

All safety rest areas located on the interstate system follow these regulations. It regulates; the use and operation of vending machines (including giving priority service to the blind per the Randolph-Sheppard Act), access to and from the safety rest area, and the state's ability to charge the public for goods and services (except for telephone and articles dispensed by vending machines).

FHWA clarification

23CFR752.5 Addresses safety rest areas. The regulations state that safety rest areas should provide facilities reasonably necessary for the comfort, convenience, relaxation and information needs of the motorist. Vending machines are permitted as long as they are operated by the State or in accordance with the Randolph Shepard Act (20 USC 107 (a)(5).3CFR752.5(g) states: No charge to the public may be made for goods and services at safety rest areas except for telephone and articles dispensed by vending machines". 23CFR752.7(d) provides for the establishment of information centers within the right-of-way of federal funded highways. 23CFR752.7(c) required any advertising associated with these facilities be restricted to the interior of the building or at the least, not legible from the main travel way if the facility is a bulletin board or partial enclosure.

Clarification of federal laws

Federal code 23 CFR 752.5 Safety rest areas

Subsection (a) recommends that the safety rest area should "provide facilities reasonably necessary for the comfort, convenience, relaxation, and information needs of the motorist."

Subsection (b) allows for the "placement of vending machines in existing or new safety rest areas located on the rights-of-way of the Interstate system for the purpose of dispensing such food, or other articles as the State determines are appropriate and desirable, except that the dispensing by any means, of petroleum products or motor vehicle replacement parts shall not be allowed. Such vending machines shall be operated by the State."

Subsection (c) gives priority to "vending machines which are operated through the state licensing agency designated pursuant to section 2(a)(5) of the Randolph-Sheppard Act, U.S.C. 107(a)(5)."

Subsection (e) recommends that, "A statewide safety rest area system plan should be maintained. This plan should include development priorities to ensure safety rest areas will be constructed first at locations most needed by the motorist." This subsection also provides guidance in selecting safety rest area locations and recommends that scenic quality, accessibility and adaptability, and availability of utilities be primary considerations.

Subsection (g) state that, "No charge to the public may be made for goods and services at safety rest areas except for telephone and articles dispensed by vending machines."

FHWA clarification

23CFR752.5 Addresses safety rest areas. The regulations state that safety rest areas should provide facilities reasonably necessary for the comfort, convenience, relaxation and information needs of the motorist. Vending machines are permitted as long as they are operated by the State or in accordance with the Randolph Shepard Act (20 USC 107 (a)(5).3CFR752.5(g) states: No charge to the public may be made for goods and services at safety rest areas except for telephone and articles dispensed by vending machines". 23CFR752.7(d) provides for the establishment of information centers within the right-of-way of federal funded highways. 23CFR752.7(c) required any advertising associated with these facilities be restricted to the interior of the building or at the least, not legible from the main travel way if the facility is a bulletin board or partial enclosure.

US code 23 USC 111 Agreements relating to the use of and access to rights-of-way- Interstate System

Included a provision of exception for exempting safety rest areas that, "the State will not permit automotive service stations or other commercial establishments for serving motor vehicle users to be constructed or located on the rights-of-way of the Interstate System and will not change the boundary of any right-of-way on the Interstate System to accommodate construction of, or afford access to, an automotive service station or other commercial establishment." The exception to this was "if such establishment was in existence before January 1, 1960

Clarification of federal laws

Highway related provisions (23USC111)

This regulation applies to Washington's Interstate System and has provisions for airspace leases, point of access to or from the safety rest area's, commercial establishments, vending services or vending machines. Priority must be given to licensed blind persons per Randolph-Sheppard Act.

FHWA clarification

Title 23 USE section 111 addresses the use of rights-of-way on the interstate system. It states in part "the state will not permit...commercial establishments...to be constructed or located on the rights-of-way of the Interstate System". This section also addresses the use of vending machines in safety rest areas. The vending machines may only dispense food, drinks and other articles as determined to be appropriate and desirable by the State Transportation Department. Priority for operation of the vending shall (or should?) be given to organizations licensed under the Randolph Shepard Act. The cost of installation, operation and maintenance of the vending machines is not federal-aid eligible.

Randolph-Sheppard Act - Vending services and vending machines (20USC107a (a) 5 and 23USC111(b))

This act covers vending services or vending machines in public buildings, property purchased, and safety rest areas using federal funds. The Randolph-Sheppard Act states that priority must be given to licensed blind persons (Department of Service for the Blind).

Use of airspace leases and access allowed from the Interstate (23USC111(a))

The Secretary (FHWA) prohibits safety rest areas on the Interstate system from providing additional points of access to, or exits from, the safety rest area without prior approval. Further, the state will not permit automotive service stations or other commercial establishments for serving motor vehicles to be constructed or located on the rights-of-way of an interstate system. The state may use air space lease agreement within the rights-of-way as long as it will not permit or require vehicle access.

Clarification State laws

Clarification of state laws

Contracting services out (RCW 41.06.380)

The state is prohibited from purchasing services by contract with individuals or business entities that would terminate classified employees positions existing since April 23, 1979.

Washington's Little Randolph-Sheppard Act vending services (RCW 47.18.220)

The state shall give priority to licensed blind persons to operate vending facilities and vending machines in public buildings.

Lease of unused highway land or air space (RCW 47.12.120)

The Department is authorized to rent or lease any lands (including improvements, or air space above and below), this includes those lands used or to be used for both limited access and conventional highways which are held for highway purposes but are not presently needed.

Lease of unused highway land or air space - Disposition of proceeds (RCW 47.12.125)

All moneys paid to the state of Washington under any provision of RCW 47.12.120 shall be deposited in the department's advanced right of way revolving fund.

Non-highway use of airspace on state highways (WAC 468-30-110 (2))

All airspace leases are subject to approval by Federal Highway Administration.

Access issues

(RCW 47.52, WAC 468-58) This state law directs the Department of Transportation to acquire access rights to ensure the safety and operational integrity of the highway. In addition, it directs the Department to establish rules for implementation of the intent of the federal law. These rules define the state's limited access system of routes, and it defines the restrictions that are applied to those highway segments.

23CFR752.8 allows for privately operated information centers.

This requires the state to have title to the center and is subject to FHWA approval of the lease agreement. Other provisions require that advertising must be limited to matters relating to the traveling public, equal access must be provided at reasonable rates to all advertisers considered qualified by the state, 40 percent or more of all display areas shall be devoted free of charge to providing information to the traveling public and public service announcements, and no charge to the public may be made for goods or services except telephones and vending machine items.

Any revenues generated from the lease of advertising space is subject to 23USC56(c). This portion of the law states that revenues attributed to the lease of real property on a federally funded project shall be used for projects eligible under title 23USC. 23CFR1.2 defines an eligible federal-aid project as highway construction including preliminary engineering, acquisitions of right-of-way and actual construction, or for highway planning and research. Operations and routine maintenance of a facility would not be considered an eligible federal-aid project.

The bottom line of the above discussion is that states can allow the leasing of advertising space in the Interstate rest areas provided the advertisements are relevant to the traveling public, equal access for space is assured, and the space is leased at reasonable rates. Advertisements cannot be legible from the roadway or must be inside the building. All revenues generated by this activity must be applied to Title 23 eligible activities (with supporting documentation provided to FHWA). The traveling public cannot be charged for any goods or services with the exception of vending machine items.

Clarification of state laws

Relevant sections of federal law and regulations that address rest areas on non-Interstate highways

There are no specific laws or regulations that address rest areas on non-interstate, federally-funded highways. However, 23CFR1.23 states that any ROW purchased with federal Title 23 participation must be *exclusively* for a highway purpose. Therefore, if Federal-aid highway funds were used to acquire the right-of-way for the roadway and/or adjoining rest areas on any public road, that facility must be used for a highway purpose only. The regulation goes on to say that certain non-highway uses may be allowed by agreement with the secretary. Therefore, limited over-the-counter sales of goods may be allowed if the division office has agreed and the sales (including display space, signing, etc.) do not interfere with the facility's primary purpose. States are encouraged to work with their Division offices to develop regulations concerning their non-interstate rest area facilities.

Note: Under Federal Guidelines of TEA21 – Access is subject to federal regulations administered by the State.

REFERENCES

- 23 USC 111: Agreements relating to use of and access to rights-of-way Interstate System. (1958). Retrieved from http://uscode.house.gov/view.xhtml?req=%28%22rest+area%22%29&f=treesort&fq=true&num=1&hl=true&edition=prelim&granuleId=USC-prelim-title23-section111
- 84th Cong. (1956). Federal-Aid Highway Act of 1956, H.R. 10660. Retrieved from https://www.govtrack.us/congress/bills/84/hr10660/text
- 89th Cong. (1965). Highway Beautification Act, H.R. 5043.
- AASHO Committee on Planning and Design Policies. (1958). A Policy on safety rest areas for the National System of Interstate and Defense Highways.
- AASHTO. (1990). A Look at What Some States are Doing. AASHTO Quarterly, 69(1), 15-16.
- American Association of State Highway Officials. (1958, April 30). A policy on safety rest areas for the national system of interstate and defense highways. Retrieved from https://catalog.hathitrust.org/Record/002017877
- Bergal, J. (2017, April 01). Why old-fashioned highway rest stops are disappearing. Retrieved from USA Today: https://www.usatoday.com/story/news/nation/2017/04/01/highway-rest-stops-disappearing/99868368/
- Caltrans. (n.d.). Safety Roadside Rest Areas. Retrieved from DOT.CA.gov:

 https://dot.ca.gov/programs/design/lap-landscape-architecture-and-community-livability/lap-liv-h-safety-roadside-rest-areas
- Cardone, S. (1965). Michigan Cost of Rest Areas in Michigan. Retrieved from http://onlinepubs.trb.org/Onlinepubs/hrr/1965/93/93-011.pdf
- Code of Federal Regulations. (n.d.). 23 CFR 752.3 Definitions. Retrieved from eCFR.GOV: https://www.ecfr.gov/current/title-23/chapter-l/subchapter-H/part-752/section-752.3
- Eaves, A. (2010, July 28). As Some States Close Highway Rest Stops, Others See Roadside Revenue. Retrieved from Pewtrusts.org: https://www.pewtrusts.org/en/research-and-analysis/blogs/stateline/2010/07/28/as-some-states-close-highway-rest-stops-others-see-roadside-revenue
- Federal Highway Administration, Department of Transportation. (n.d.). Federal Code 23 CFR 752.5 safety rest areas.

 Retrieved from eCFR.gov:

 https://www.ecfr.gov/current/title-23/chapter-l/subchapter-H/part-752/section-752.5
- Federal Highway Adminstration. (n.d.). *Safety Performance Measures Fact Sheet*. Retrieved from Safety.FHWA.DOT. GOV: https://safety.fhwa.dot.gov/hsip/spm/docs/safety_pm_fs.pdf
- Federal Highway Adminstration, Department of Transportation. (n.d.). Federal Code 23 CFR 752.3 Definitions. Retrieved from ECFR.gov: https://www.ecfr.gov/current/title-23/chapter-I/subchapter-H/part-752/section-752.3
- Federal Motor Carrier Safety Administration. (2015, March). *Interstate Truck Driver's Guide to Hours of Service*.

 Retrieved from FMCSA.org:

 https://www.fmcsa.dot.gov/sites/fmcsa.dot.gov/files/docs/Drivers%20Guide%20to%20HOS%202015_508.pdf

- Feldman, C. (2009, November 15). *No rest available for the weary as rest areas close*. Retrieved from Poststar.com: https://poststar.com/lifestyles/travel/no-rest-available-for-the-weary-as-rest-areas-close/article_41cc12e8-d0d7-11de-82f2-001cc4c03286.html
- Garcia-Diaz, A., & Cediel-Franco, F. (1988, July). Evaluation of In-House Maintenance and Maintenance Contract Costs for Guardrail, Rest Areas, Pavement Marker, Striping and Seal Coats. Retrieved from TTI.TAMU.edu: https://static.tti.tamu.edu/tti.tamu.edu/documents/380-1F-V1.pdf
- Gharaibeh, N. G., Shelton, D., Ahmed, J., Chowdhury, A., & Krugler, P. E. (2011, January). *Development of Performance-Based Evaluation Methods and Specifications for Roadside Maintenance*. Retrieved from TTTI. TAMU.edu: http://tti.tamu.edu/documents/0-6387-1.pdf
- Helber, S. (2009, November 15). *No rest for the weary as rest areas close*. Retrieved from NBCNews.com: https://www.nbcnews.com/id/wbna33917782#.XqZbd8hKiUk
- Hitchcock, P. (2018, November 19). *I-64 rest areas at Morehead (MM 141) temporarily close*. Retrieved from WMKY. org: https://www.wmky.org/transportation/2018-11-19/i-64-rest-areas-at-morehead-mm-141-temporarily-closed
- King, G. F. (1989). *National Cooperative Highway Research Program Report 324*. Washington D.C.: Transportation Research Board.
- Law Insider. (n.d.). *Heavy Truck Definition*. Retrieved from LawInsider.com: https://www.lawinsider.com/dictionary/heavy-truck
- Law Insider. (n.d.). Urban Definition. Retrieved from LawInsider.com: https://www.lawinsider.com/dictionary/urban
- Lynds, J. (2010, February 11). *DOT makes cost-cutting changes to rest areas*. Retrieved from BangorDailyNews.com: https://bangordailynews.com/2010/02/11/news/dot-makes-costcutting-changes-to-rest-areas/
- Misciagna, V. (2020, April 24). *Illegal dumping on the rise in Washington while some dumps are closed due to coronavirus pandemic*. Retrieved from King5.com: https://www.king5.com/article/news/health/coronavirus/washington-wsdot-illegal-dumping-coronavirus-pandemic/281-708aeb95-fe91-48e3-a0d4-c2d07f51d841
- Montana Department of Transportation. (2014, September). *Montana Rest Area Plan*. Retrieved from MDT.MT.gov: https://www.mdt.mt.gov/pubinvolve/restareaplan/docs/final-rest-area-plan.pdf
- Montana DPHHHS. (n.d.). A Healthier Montana. Retrieved from DPHHS.MT.gov: https://dphhs.mt.gov/ahealthiermontana/index
- National Highway Traffic Safety Administration. (n.d.). *Distracted Driving*. Retrieved from NHTSA.GOV: https://www.nhtsa.gov/risky-driving/distracted-driving
- National Highway Traffic Safety Administration. (n.d.). *Terms FARS Encyclopedia: Help.* Retrieved from www-FARS. NHTSA.DOT.gov: https://www-fars.nhtsa.dot.gov/Help/Terms.aspx
- National Highway Traffic Safety Adminstration. (n.d.). *Glossary of Highway Safety Terms and Definitions*. Retrieved from NHTSA.gov: https://www.nhtsa.gov/resources-guide/glossary-highway-safety-terms-and-definitions#s-z-29531
- National Parks Service. (2022, July 12). Visitor Spending Effects Economic Contributions of National Park Visitor Spending. Retrieved from NPS.gov: https://www.nps.gov/subjects/socialscience/vse.htm

- Office of the Washington State Auditor. (n.d.). *Capital Assets Management*. Retrieved from SAO.WA.GOV: https://sao.wa.gov/bars_cash/accounting/capital-assets/capital-assets-management/
- Popescu, L., & Monismith, C. L. (2006). *Performance-Based Pay Factors for Asphault Concrete Construction:*Comparison with a Currently Used Experience-Based Approach. Research Report: UCPRC-RR-2006-16.
- Puget Sound Regional Council. (2019). *Vehicle Miles Traveled*. Retrieved from PSRC.org: https://www.psrc.org/media/4952
- Quality, C. o. (n.d.). *Climate and Economic Justice Screening Tool*. Retrieved from https://screeningtool.geoplatform.gov/en/#5.07/14.88/-95.49
- Reuters Staff. (2020, March 18). U.S. truckers aooreal for government to keep rest stops and gas stations open.

 Retrieved from Reuters..com:

 https://www.reuters.com/article/us-health-coronavirus-truckers-idUKKBN2153MU
- Safety and Health Magazine. (2020, April 08). COVID-19 pandemic: Rest stops must remain open, trucking stakeholders contend. Retrieved from SafetyandHealthMagazine.com: https://www.safetyandhealthmagazine.com/ articles/19671-covid-19-pandemic-rest-stops-must-remain-open-trucking-stakeholders-contend
- Schexnayder, C., & Ohrn, L. G. (1997). Highway Specifications--Quality versus Pay. *Journal of Construction Engingeering and Management*, 123(4), 437-443. doi: https://doi.org/10.1061/(ASCE)0733-9364(1997)123:4(437)
- State of Wisconsin Department of Transportation. (n.d.). *Guidelines*. Retrieved from WisconsinDOT.gov: https://wisconsindot.gov/Pages/travel/road/rest-areas/guidelines.aspx
- Target Zero 1. (n.d.). Target Zero. Retrieved from TargetZero.com: https://targetzero.com/
- Target Zero 2. (n.d.). Washington State Strategic Highway Safety Plan 2019. Retrieved from TargetZero.Com: https://targetzero.com/wp-content/uploads/2020/05/TargetZero2019_Overview_Lo-Res-v2.pdf
- Target Zero. (2019). Washington State Strategic Highway Safety Plan 2019 Target Zero. Retrieved from TargetZero. com: http://targetzero.com/wp-content/uploads/2020/03/TargetZero2019 Appendices Lo-Res.pdf
- The California Department of Transportation. (2011, April). Safety Roadside Rest Area Master Plan. Retrieved from DOT.CA .gov: https://dot.ca.gov/-/media/dot-media/programs/design/documents/srra-11-final-srra-master-plan-report.pdf
- Tom Warne and Associates, LLC. (2003). *National Cooperative Highway Research Program Synthesis* 313. Washington D.C.: Transportation Research Board.
- U.S. Department of Transportation. (n.d.). *VMT Per Capita*. Retrieved from Transportation.gov: https://www.transportation.gov/mission/health/vmt-capita
- WA Governor's Office. (2020, October 29). State safety rest area workers honored for keeping freight moving and travelers safe during pandemic. Retrieved from medium.com: https://medium.com/wagovernor/state-safety-rest-area-workers-honored-for-keeping-freight-moving-and-travelers-safe-during-79df83809b3b
- WA Traffic Safety Commission. (2023, January 18). 2022 Saw Most Traffic Deaths on Washington Roads Since 1990. Retrieved from WTSC.WA.gov: https://wtsc.wa.gov/2022-saw-most-traffic-deaths-on-washington-roads-since-1990/
- Washington Department of Transportation. (2021, October 18). Washington Department of Transportation Glossary. Retrieved from WSDOT.WA.gov: https://wsdot.wa.gov/sites/default/files/2021-10/WSDOT-Glossary.pdf

2023 Washington State SAFETY REST AREA STRATEGIC PLAN

APPENDIX A OUTREACH & CUSTOMER SURVEY

CONTENTS

Appendix A

Outreach & Customer Survey	1
OUTREACH AND ENGAGEMENT STRATEGIES	1
Community engagement guiding principles	1
Community engagement guiding principles	1
TARGETED AUDIENCES	2
Internal: WSDOT divisions and teams	2
Safety rest area employee survey	2
WSDOT safety rest area location visits	2
WSDOT internal consultations	2
Internal meetings and workgroups	2
Findings	3
External: subject matter experts	3
Consultations	3
Safety rest area federal, state, and provincial partners and peers	3
External: community outreach and education	3
Online open house	3
Desired outcomes	4
Equity and accessibility	4
Survey response	7
Individuals who do not use or rarely use safety rest areas	4
Commercial truck drivers	4
Truck parking safety	5
Key findings	7
RV users	7
Survey demographic and inclusion feedback	9
Education	C
Income	1
Respondents Identifying as having a disability	2
Draft Review- Public Response	3
IN SUMMARY	4

Appendix A

Outreach & Customer Survey

OUTREACH AND ENGAGEMENT STRATEGIES

The Washington Safety Rest Area Program has a diverse group of interseted parties including Washington motorists, commercial vehicle operators and fleet managers, recreational vehicle users, WSDOT employees, volunteers, law enforcement, community and social groups, other Washington state agencies, transportation planning partners, and other state DOTs. The focus of the engagement process was to develop a plan representative and inclusive of all travelers and partners.

Engagement included an online open house, public surveys, internal WSDOT employee surveys, safety rest area visits and open forums for comments.

Community engagement guiding principles

Community engagement guiding principles

Engagement efforts were aimed at informing safety rest area stakeholders about the strategic plan update and to provide them with meaningful opportunities to provide their expertise and input. The engagement plan reflects the guiding principles outlined in the 2022 WSDOT Community Engagement Plan.¹ Those principles include connecting directly with the community, prioritizing overburdened communities, facilitating communications, and supporting the efficient use of funding.

As part of a comprehensive outreach and engagement plan for the Safety Rest Area Strategic Plan update, WSDOT interviewed key stakeholders, transportation experts, leaders representing overburdened communities, and other statewide stakeholders to understand the role of safety rest areas relative to transportation, safety, and their communities.

²⁰²² WSDOT Community Engagement Plan

TARGETED AUDIENCES

Internal: WSDOT divisions and teams

Safety rest area employee survey

WSDOT conducted an employee survey to identify themes, needs, and concerns of staff directly connected with the Safety Rest Area Program. WSDOT received 102 general responses and 71 individual comments (including 18 from highway maintenance workers who spend the most time in direct contact with the traveling public) on recommendations and concerns for planning objectives. Top concerns included safety and crime, building condition, lack of resources, and available truck parking. Survey results also found that rest area attendants take great pride in their work and the services they provide the traveling public.

WSDOT safety rest area location visits

WSDOT staff also conducted in-person visits to gather information on the condition and features of safety rest areas. Onsite staff shared their experiences and gave their feedback related to the strategic planning focus areas. Key themes that emerged from those visits:

- WSDOT staff enjoy working with the traveling public. They often provide travel directions and have a desire to make experiences as positive as possible.
- There were consistent reports of concerns for personal safety at locations closest to the largest urban areas in the state. There were requests for additional support from law enforcement to reduce stays beyond posted time limits, property damage, panhandling, prostitution, and drug use.
- Staff sometimes encounter hazards (such as improperly disposed needles) and individuals who are impaired or aggressive. Staff at some safety rest areas work in pairs for safety.
- Facilities need repair, and funding is needed to support that work. In some locations, staff need more resources to support trash pickup, maintenance, and repairs. Examples included paving, plumbing, water drainage, updated lighting, and fixture replacement.
- A need remains for consistent training, including training for advancement opportunities in plumbing and electrical work.
- Staffed welcome centers at entrances to the state represent an opportunity for program growth.
- Many locaitons are over capacity for trucks, which sometimes are forced to park along on- and off-ramps.

WSDOT internal consultations

Safety Rest Area Program staff consulted WSDOT regional leadership and various WSDOT offices to identify relevant planning topics. Each region provided broad concerns regarding the strategic planning process during a series of in-person site visits. Those visits yielded valuable feedback both on the condition and features of the safey rest areas as well as feedback from staff about what they hear and learn from the traveling public.

Internal meetings and workgroups

WSDOT workgroups narrowed the focus to core topics including truck parking, travel and tourism, RV sanitary dump stations, sustainable operations, value-added services, and legal and policy planning. Each group included members from key WSDOT offices to help evaluate core concerns, connect with stakeholder groups, and provide recommendations for the final plan.

Findings

The outreach within WSDOT supported public findings that safety rest areas still represent an important service that supports the traveling public on Washington's highways. Key planning considerations include:

- Safety must be addressed at safety rest areas.
- Long-term sustainable funding is needed to maintain services. Services are declining along with building
 conditions, limited funding remains the same, and costs are increasing.
- Truck parking is a central concern for all parties.
- **Operational consistencies** in training standards and opportunities for advancement are important to safety rest area staff.

External: subject matter experts

Consultations

The strategic planning process included interviews with stakeholders such as the Washington State Patrol and environmental justice and social support groups specializing in homelessness and human trafficking. WSDOT also spoke with partners who support activities within safety rest areas such as the Department Services for the Blind.

WSDOT sent invitations for the survey and options for direct contact with the planning team to community members and groups that they serve such as tribes, environmental justice and community groups, and truck drivers and freight haulers. The Safety Rest Area Program also conducted a truck parking study and hosted truck parking workshops.²

Safety rest area federal, state, and provincial partners and peers

WSDOT participates in an email discussion group that shares safety rest area information with federal, state, and provincial government staff across the U.S. and Canada. More than 97 peers from 31 states ask questions and share information on planning, maintenance, operations, and emerging trends. WSDOT's safety rest area related outreach to that group included questions on strategic planning themes and interviews with states based on their responses.

External: community outreach and education

Online open house

WSDOT held an online open house to provide key plan priorities and share engagement opportunities, including the public survey. The forum provided a chance for the public to give its feedback directly to the safety rest area team. To ensure inclusivity, WSDOT translated the online open house into eight languages.

FIGURE 3: Survey outreach summary











² WSDOT Freight Transportation. Appendix H. Washington Truck Parking Assessment

Safety rest area public survey

WSDOT conducted a statewide survey, both online and in person, to allow the public to provide feedback on safety rest areas and share their experiences and concerns. Of more than 48,000 people reached, nearly 5,200 responded. WSDOT also received 401 online comments. In addition, in-person interviews were conducted at 22 safety rest areas.

As part of the survey, WSDOT collected vehicle classification, safety rest area and demographic information to understand and review the detailed experiences of specific users.

Vehicle classification data helped identify the key concerns of core users driving cars, commercial trucks, electric vehicles, and recreational vehicles.

Safety rest area-specific data brought about an understanding of individual safety rest area trends such as the sense of personal safety by location.

Demographic information determined whether responses represented the communities WSDOT serves. This information also helped WSDOT understand specific concerns of users based on gender, race, and income.

Desired outcomes

Public outreach efforts began in June 2022. Desired outcomes of public outreach:

- Creating measures to support equitable and accessible safety rest areas, with outreach to historically underrepresented communities in transportation planning using the 2022 WSDOT Diversity Equity and Inclusion Plan,³ Title VI,⁴ and the Healthy Environment for All (HEAL) Act.⁵
- Capturing as much feedback from the public as possible using public surveys, in-person surveys, and interviews at safety rest areas. WSDOT leveraged social media, press releases, and the online open house to drive engagement.

Equity and accessibility

The 2022 WSDOT Diversity Equity and Inclusion Plan, Title VI, and the HEAL Act each played a role in Safety Rest Area Strategic Plan outreach for guidance on measures for public engagement.

WSDOT selected the 22 safety rest areas for in-person surveying based on a variety of factors, including proximity to high- and low-population densities. During these visits, users were able to complete the survey without access to Wi-Fi, representing a group that otherwise may not have had a voice. WSDOT also identified locations using the Climate and Economic Justice Screening Tool⁶ from the Council on Environmental Quality, which characterizes communities based on census tracks who suffer from a combination of economic, health, and environmental burdens. Those burdens include poverty, high unemployment, air and water pollution, the presence of hazardous wastes, and high rates of asthma and heart disease. WSDOT translated survey materials into eight languages: Arabic, Traditional and Simplified Chinese, Korean, Russian, Somali, Vietnamese, and Spanish. In addition, translated posters⁷ advertising the survey were posted at safety rest areas across the state and at many weigh stations.

WSDOT 2022 Diversity, Equity, & Inclusion Plan, August 2022

⁴ Title VI of the Civil Rights Act of 1964 | CRT | Department of Justice

The Healthy Environment for All Act (HEAL Act) was signed into law on May 17, 2021 by governor Inslee and can be located in (RCW) 70A.02, Environmental Justice. The HEAL Act addresses the disproportionate exposure of Black Americans, Indigenous people and communities of color, and low-income communities, to environmental hazards in Washington neighborhoods which is amplified because of pre-existing economic barriers and environmental risks.

⁶ Climate and Economic Justice Screening Tool, The Council on Environmental Quality

See Figure A-4: Safety Rest Area Strategic Plan survey poster

FIGURE 4: Safety Rest Area Strategic Plan survey poster





We want to hear from you!



Waxaan doonaynaa falcelintaada

> Queremos su opinión



Мы ждем

ваших отзывов

Chúng tôl mong

nhận được phản

hồl của quý vị

SAFETY REST AREA STRATEGIC PLAN

Help impact our strategic plan by sharing your Safety Rest Area experience.



https://bit.ly/RestAreaPlan





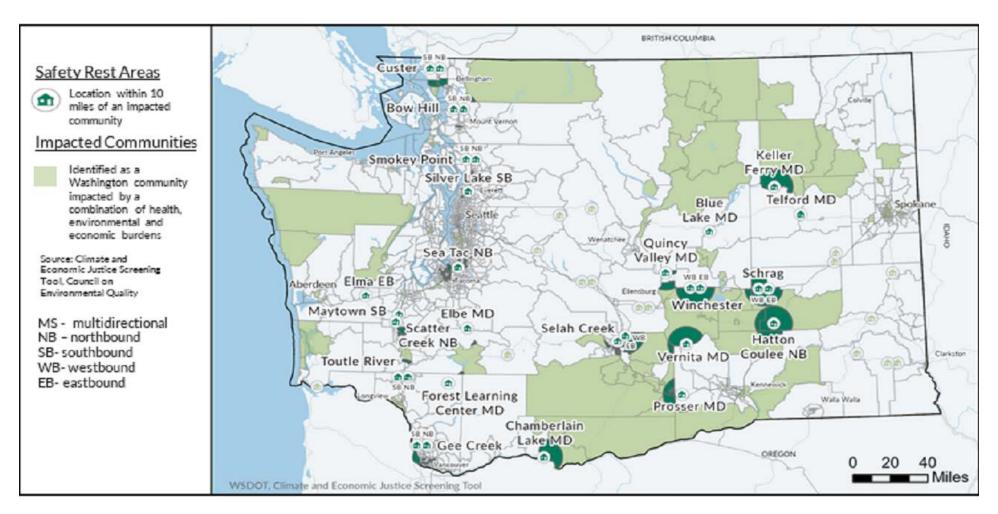




The VI Mallor in Public A. It is the Washington Sade Cooperhand of Designabilities (MICCOT) public to course had no proceed of these, retained origin, to provided by This VI of the CAS (MICCOT) and excluded here the CAS (MICCOT) and the public origin of the Sade And Annual A

FIGURE 5: Washington safety rest area's servicing communities identified by the Climate and Economic Justice Screening Tool

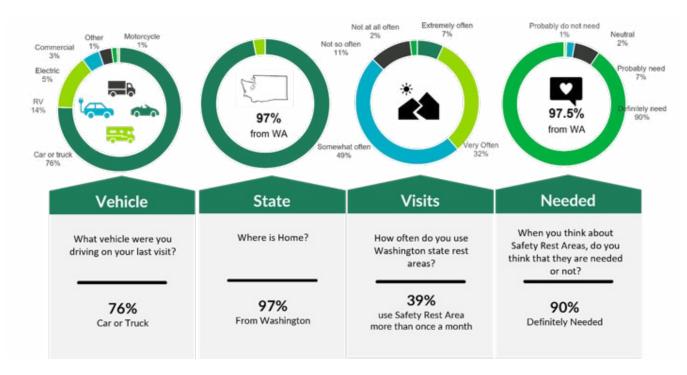
Figure depicts safety rest areas and their proximity to communities throughout Washington which are most impacted from a combination of economic, health and environmental burder. These burdens include poverty, high unemployment, air and water pollution, prescence of hazardous wastes as well as high incidence of asthma and heart disease. impacted by economic, health, and environmental burdens. Source: Climate and Economic Justice Screening Tool



Survey response

The safety rest area survey received a strong response: 5,156 people provided their feedback. Most respondents were from Washington, and 76 percent were driving a car or truck. Nearly 40 percent reported using safety rest areas more than once a month, and 90 percent felt that safety rest areas were "definitely needed."

FIGURE 6: General user responses



Public survey key findings included:

- Travelers appreciate the convenience of safety rest area locations as they can quickly stop without looking
 for alternate locations off the highway. It also reduces their perception of an obligation to make a purchase at
 alternate locations.
- Safety rest area usage differs by the type of traveler visiting them. Commercial trucks visit more often than other users, with 69 percent indicating they visit more than once per week. RV and car passengers indicate that they visit 3-6 times per year.9
- 85 percent of car, 87 percent of RV, and 84 percent of commercial truck drivers indicated they would be inconvenienced if their safety rest area had been closed for maintenance.¹⁰
- 43 percent of respondents visit with two people traveling together, 25 percent visit on their own, and 33 percent have three or more people traveling together.¹¹
- More than 70 percent of users stop at safety rest areas for an hour or less. 12

⁸ See Figure A-4: General user responses

⁹ See Figure A-5: Safety rest area usage

¹⁰ See Figure A-6: User responses to closure for maintenance

See Figure A-7: All users: total traveling in party and length of stay

See Figure A-7: All users: total traveling in party and length of stay

FIGURE 7: Safety rest area usage



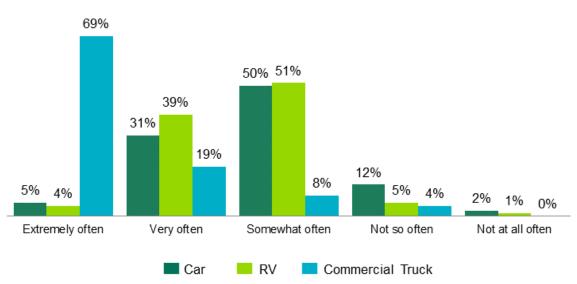


FIGURE 8: All user responses to closure for maintenance

How inconvenient would it have been if the safety rest area had been closed for maintenance?

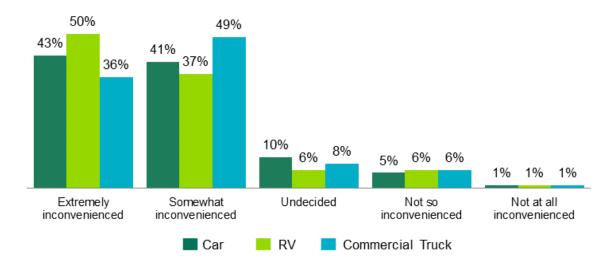


FIGURE 9: All users total traveling in party and length of stay



Key themes

WSDOT offered the traveling public the chance to provide additional feedback that may not have been captured in previous surveys. Several key themes emerged from the feedback:

- Limiting unintended usage by people who are staying beyond posted time limits. There was a high correlation in the comments connecting individuals experiencing homelessness to safety.
- Modernizing facilities by addressing accessible and family stalls, updating signage, and providing gender-neutral restroom options for parents traveling with children of the opposite sex.
- Addressing safety with patrols, security, updated lighting (including pet areas), updated landscaping for clear lines of sight to the restrooms, and design concepts such as siting parking as close to restrooms as possible.

Amenities and facilities

Users were asked whether they had encountered services or amenities in other states that they would like to see in Washington.¹³ Some recurring suggestions:

- Additional food options, 24-hour coffee, and water bottle filling stations.
- A staffed common area and additional staff to support facility cleaning.
- Modernized facilities, including family restrooms equipped to support caregiving for adults, bright lights, and enhanced landscapes.
- The ability to purchase permits for Washington state recreation activities such as camping, fishing, and boating.
- Pet amenities such as fenced, off-leash areas and sidewalks for walking pets.

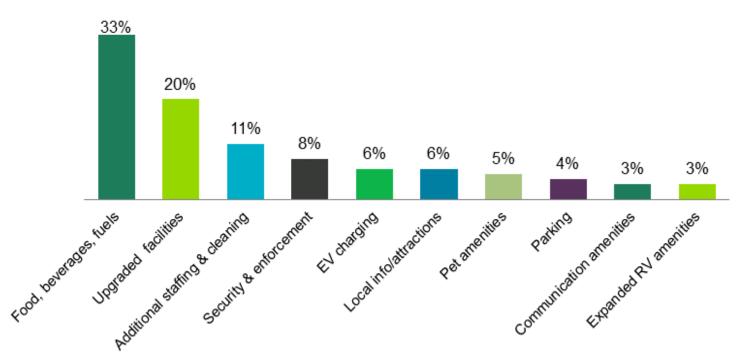
¹³ See Figure A-10: All users: amenities requests

Respondents were asked to evaluate focus areas including facility condition, cleanliness, available parking, and traveler's info. ¹⁴

- 65 percent of users were satisfied or neutral with the facility's condition.
- 64 percent of users were satisfied or neutral with the facility's cleanliness.
- 62 percent were satisfied with available parking.
- 60 percent of commercial truck drivers did not feel there was adequate truck parking.
- 30 percent were satisfied with travelers' information materials.

FIGURE 10: All users: amenities requests

When amenities would like to see based on visits to other safety rest areas?



Parking was mentioned as an amenity that users would like to see expanded. Users were also asked how satisfied they were with parking. Based on vehicle type, commercial trucks are the least satisfied, with 64 percent of commercial truck respondents feeling dissatisfied with parking. Additionally, 41 percent of RV users were dissatisfied with parking. Only 10 percent of car travelers were dissatisfied with parking.

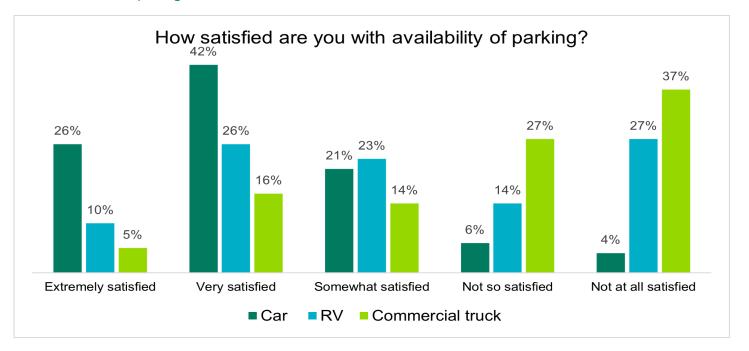
See Figure A-9: User responsed to focus areas

See Figure A-10: All users parking satisfaction

FIGURE 11: All user responses to focus areas



FIGURE 12: All users parking satisfaction



Safety

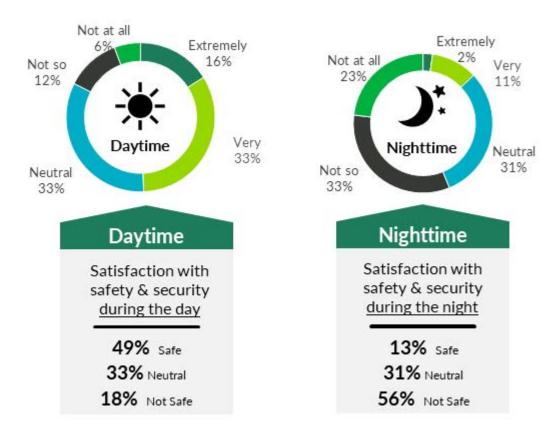
Safety has been an ongoing concern for safety rest area users, as just 49 percent of respondents are satisfied with safety and security during the day. Only 13 percent of respondents are satisfied with safety and security at night. Many respondents felt there were no visible WSDOT staff or security at locations, causing them to feel unsafe at safety rest areas.

Personal safety

Personal safety is a concern for the traveling public:

- During daytime hours, 49 percent of users indicated that they felt safe, and 18 percent of the users indicated that they did not feel safe using safety rest areas.¹⁶
- During nighttime hours, 13 percent of users indicated that they felt safe, and 57 percent of the users indicated that they did not feel safe using safety rest areas.¹⁷

FIGURE 13: Users responses to safety and security



See Figure A-13:User responses to safety and security

See Figure A-13:User responses to safety and security

Safety suggestions from the public

- · Brighter lighting.
- · Limited or no vegetation blocking buildings for visibility.
- State patrol co-located in facilities.
- More staffing visible during visits.
- Visible cameras for security.
- Method for the public to send alerts for urgent safety or sanitation (e.g., cleaning or plumbing) needs.
- Onsite security.
- Lighting on walkways, including pet areas.
- Crosswalks and more visible speed limits for parking lots.

Volunteering opportunities

Safety rest areas host a free coffee program at designated safety rest areas throughout the state. The program promotes safe highways by offering free coffee to reduce drowsy driving. Travelers can learn more about the participating volunteer group and make a voluntary donation for the free coffee service.

As part of the survey and interview process, a survey question asked, "Would you volunteer in any of the following volunteer groups if opportunities were available?"

- 33 percent of respondents indicated that they would participate if opportunities were available. 18
- Litter removal was the most popular survey volunteer opportunity.

WSDOT interviewed several free coffee program volunteers who had participated with nonprofit groups prior to the COVID-19 pandemic. They shared several reasons that they were no longer participating, including:

- Volunteer organizations have been unable to recover adequate membership to support the program after the pandemic.
- Concerns about contact with larger groups post-pandemic/lockdown.
- Safety concerns at several safety rest areas.
- With its reopening, the coffee program was streamlined so that rules were consistent across the state. 19 Several members were discouraged when they could no longer offer baked goods as part of the program.

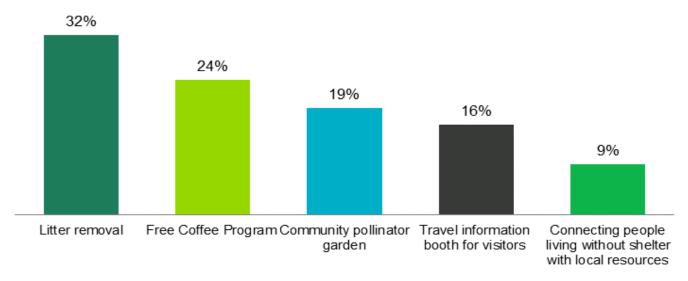
The feedback from in-person interviews with non-volunteers from the public about the free coffee program reflected the comfort of friendly faces, the feeling of safety, and the sense of community that the program provided.

¹⁸ See Figure A-14: User responses to volunteer opportunities

¹⁹ Rest Area Free Coffee Program | WSDOT (wa.gov)

FIGURE 14: User responses to volunteer opportunities

Would you volunteer in any of the following volunteer groups if opportunities were available?



Individuals who do not use or rarely use safety rest areas

"People can stop and rest at for-profit businesses such as gas stations or travel centers that are better maintained and safer because they are staffed." – quote from non-user survey

It is important to understand and take non-users' opinions into account when evaluating the program.

The public survey included several questions for users who identified as non-safety rest area users. Feedback from non-users indicated they felt that many locations are no longer needed as there are other options along their routes with better services, safety, and security. They recommended seeking privatization or allocating tax dollars to support locations for recreational users or truck drivers. Another group of non-users choose not to visit safety rest areas because they do not feel safe.

Commercial truck drivers

Commercial truck drivers indicate that they use safety rest areas with the most frequency of all user groups. Nearly 70 percent visit a safety rest areas more than once a week. In-person survey themes emerged from this group, including:

- There should be more truck parking at night at most safety rest areas.
- Facility designs were not made for female drivers, with restrooms located further from the commercial truck parking lots. Lack of security and lighting were also cited.
- Washington safety rest areas should have more staff available to support cleaning and safety.
- Washington should have the same levels of staffing and security that is present at safety rest areas in other states in the U.S.²⁰

²⁰ 27 percent of Commercial truck driver respondents are satisfied with safety and security at Washington Safety Rest Areas.

Truck parking safety

Truck parking is a growing safety concern. 64 percent of respondents are not satisfied with parking, and 78 percent were not satisfied with parking available at their last stop. With limited available truck parking, trucks are often stopping in unsafe locations. When drivers cannot find parking at safety rest areas, 65 percent of respondents stop on a highway ramp or shoulder. 42 percent of truck drivers indicate that they are not satisfied with safety and security at safety rest areas.²¹

Feedback related to truck parking indicated the following concerns:

- Competition with RV users for parking. Drivers indicated that they compete with individuals staying beyond posted limits, and there is added pressure during the summer months.²²
- Undersized and inadequate facilities to meet existing needs and demand.
- Trucks needing locations at the same time of day, especially in the evening.²³

FIGURE 15: Commerical truck users satisfaction with parking and safety



²¹ See Figure A-15: Commercial truck users: satisfaction with parking and safety

²² 58 percent of comments related to truck parking concerns indicated concerns with RV competition.

One driver recommended that there were too many single-driver freight companies and more promotion was needed for industry to support team driving to keep trucks on the road. 82 percent of commercial truck respondents were single occupants.

FIGURE 16: Commercial truck users: alternate parking habits



Commercial Truck Drivers Feedback

Commercial truck drivers would like to see more amenities like those they experience at safety rest areas in other states, including more and wider parking spaces, large truck parking areas along major arteries, fenced pet areas, pet areas located in proximity to truck parking, window-washing stations, commercialization including additional vending options, walking spaces, information centers, lanes wide enough for oversized loads, and cleaner and upto-date facilities. Truck drivers also recommend converting some RV parking to commercial vehicle parking.

Other recommendations for prioritized spending on safety rest areas:

- Improved communication and live updates at each location, including travel times and other location closures and assurances that WSDOT is up to date on temporary closures.
- More law enforcement visibility.
- Appreciation for staff.
- Availability of water bottle filling stations and hot water for instant foods.
- 78 percent of commercial truck respondents interviewed prefer stopping at safety rest areas over commercial truck stops.²⁴
 - Preferences for safety rest areas include easier access to the highway, free parking, no expectations of purchases, cleanliness, reduced noise at rural locations, and limited options for commercial truck stops near major cities.
 - Preferences for commercial truck stops included having additional amenities (e.g., food, showers, air for tires), safety, cleanliness, and more available commercial truck parking.

See Figure A-15: Commercial truck location preference

FIGURE 17: Commercial truck location preference

Do you prefer to stop at safety rest areas or commercial truck stops?



Key findings

- Truck parking is important to commercial truck drivers.
- A lack of truck parking can cause drivers to take more safety risks by parking in undesignated and unsafe locations, making highways less safe for all drivers.
- Measures should be taken to reduce obstacles to available parking, with strong consideration for limiting RVs in commercial truck parking areas.
- More women are driving trucks, and safety rest areas were not designed with their safety in mind.

RV users

Most recreational vehicle and trailer users utilize the RV sanitary dump stations at safety rest areas across the state. Just 15 percent of RV/trailer respondents do not use the RV sanitary dump stations. Comments indicated that many of those users do not have blackwater tanks or toilet facilities in their RV/trailer and several felt that the additional registration fee funding RV sanitary dump stations was unfair and should be charged by use.²⁵

One respondent commented that "RV use has become very popular the last few years (and) the Sunday night return surge makes dump lines long (45 min+) – and if there's garbage collection, it's overflowing."

RV and trailer users may not know where to go if RV sanitary dump stations are closed for repair. Nearly 25 percent felt there were no other available options, and 3 percent divulged that they illegally dump their waste.²⁶

Among respondents, 41 percent of RV users indicated challenges with parking in safety rest areas. Comments reflected that they could not find parking due to people staying beyond posted time limits. In some cases, respondents noted situations in which they resorted to parking in the car lot or parking in areas exclusively designated for commercial trucks.

²⁵ See Figure A-18: RV users: sanitary dump use and satisfaction

²⁶ See Figure A-19: RV users: alternate choices for RV sanitary dump closures

More than 50 percent of users indicated that they stay in locations with no access to trash disposal, requiring them to pack out their trash. Some safety rest areas provide trash cans at RV sanitary dump stations while others do not. Respondents commented that there are users who leave their camping trash behind when dumping. They asked for dedicated recycling programs and additional garbage collection.

RV users would like to see additional parking, an increase in the number of RV sanitary dump stations, expanded maintenance and cleaning, security and enforcement, full hookups, pet areas, food, and longer stay times.²⁷

FIGURE 18: RV users sanitary dump use and satisfaction

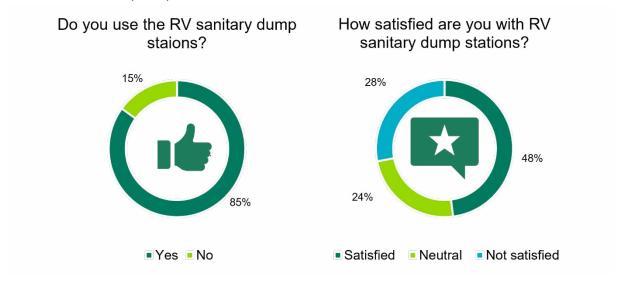
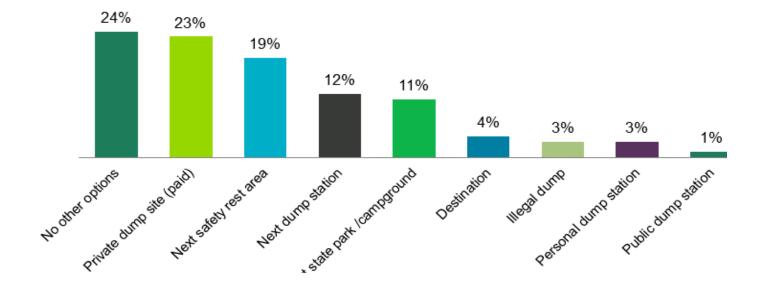


FIGURE 19: RV users alternative selection for maintenance closure

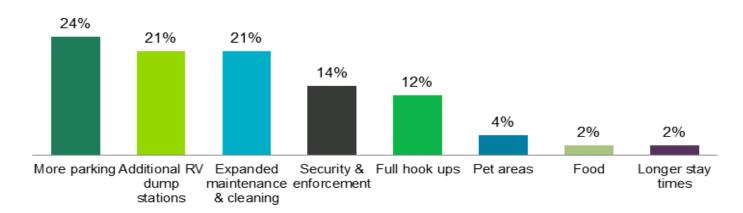
If the RV dump station had been closed for repairs where would you have gone?



²⁷ See Figure A-20: RV users: amenities requests

FIGURE 20: RV users amenities

What missing amenities are needed for RV users in Washington?



Inclusivity data

Inclusive safety rest areas are an important part of the program. One survey question asked, "How inclusive are safety rest areas? An inclusive rest area means that all people, regardless of background and ability, feel that the rest area is as safe, welcoming, and inviting as it is to other rest area users."

Some survey participants indicated that safety rest areas could be more inclusive. Respondents had a variety of recommendations including:

- Family and gender-neutral facilities.
 - Single parents traveling with children do not feel safe sending their children into restrooms of the opposite sex without supervision.
 - Transgender people are missing the amenities needed to feel comfortable and safe at safety rest areas.
- Safety measures such as lighting, security, more onsite staff, and visible security cameras.
- Additional accessibility features such as adult changing tables, door hand controls, additional paved paths for walking, and increasing the number of accessible stalls.
- Updated signage at some safety rest areas. Clarity is needed for who can legally accompany someone with a
 disability of the opposite gender to the restroom, as well as for who is legally allowed to use the restroom of
 their identified gender.
- · A diverse representation of WSDOT staff.

Survey demographic and inclusion feedback

The highest percentage of survey respondents were white females with higher incomes compared to the overall state population. Similarly higher response rates also came from the transgender community, individuals identifying as having a disability, and individuals identifying as multi-racial.

Underrepresentation of some users may be connected to the non-driver population. Users need a car to have full access to the system. Twenty-nine percent of individuals over 16 in Washington are non-drivers. Individuals may not drive due to cost, income, lifestyle choice, or disability.²⁸

Most commercial truck drivers are male, with women making up only 6.6 percent of total drivers.²⁹

Recreational users headed to state or national parks may not represent the state's population. National parks have admitted to a diversity issue and are partnering with nonprofits to advocate for inclusion. In an article, Changing the Face of National Parks, "legacies of exclusion and cultural unfamiliarity, has led a quarter of African Americans and Hispanics to characterize parks as unsafe or unpleasant."³⁰

To support increasing response rates from the most diverse group of users possible, WSDOT visited several safety rest areas in person across the state and focused on responses from users from varying backgrounds to understand their usage and needs from the Safety Rest Area Program.

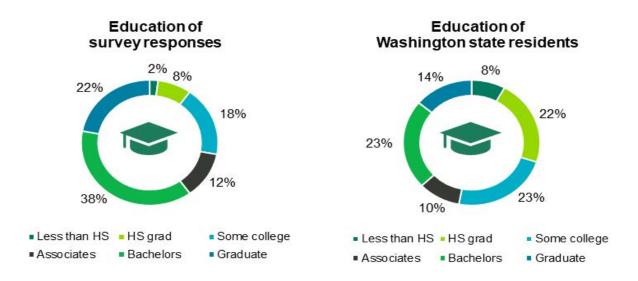
Race

- 85 percent of respondents were white compared to 78 percent of the Washington population.
- The survey had a strong response (10 percent) from users identifying as having two or more races compared to five percent of the state population. Responses from native Hawaiian people or other Pacific Islanders were representative of the state.
- The survey did not reach as many Native American, Black, or Asian populations compared to the state population.

Education

- Survey respondents were highly educated, with 60 percent having attained a bachelor's degree or higher (compared to 37 percent of the state).
- Nine percent of survey respondents had a high school diploma or less (compared to 30 percent of the state).³¹

FIGURE 21: All users: highest level of education



²⁸ Nondrivers: Population, Demographics & Analysis. Washington State JTC 2023

All Trucking. 2021 Truck Driving Industry Statistics

National Geographic- Changing the Face of National Parks. Feb 1, 2017

See Figure A-21: All users: highest level of education

Income

• Four percent of respondents had an income of \$12,000 or less, compared to 10 percent of the state population.

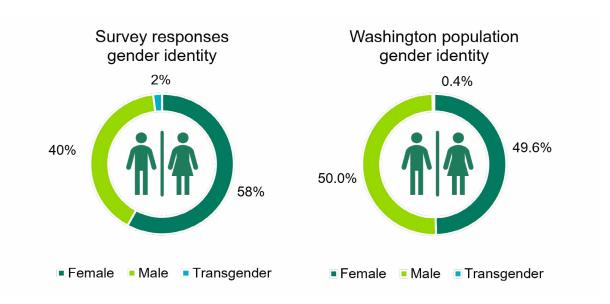
FIGURE 22: All users: average household income



Gender

- 58 percent of respondents identified as female compared to 49.6 percent of the population. Male respondents made up 40 percent compared with 50 percent of the population.
- Commercial truck drivers' responses were 18 percent female and 82 percent male.
- Two percent of survey respondents were transgender compared with 0.4 percent of the state population.³³

FIGURE 23: All users: gender identity



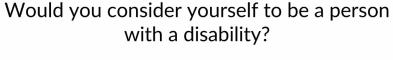
³² See Figure A-22: All users: average household income

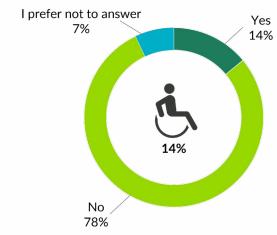
³³ See Figure A-23: All users: gender identity

Respondents Identifying as having a disability

15 percent of survey respondents identified as having a disability compared with 13 percent of the state.³⁴\

FIGURE 24: All respondents identifying as having a disability





As noted earlier in this section, responses indicated that underrepresented groups felt that safety rest areas were less inclusive for minority groups. People identifying as transgender or as having a disability rated locations much lower than others.³⁵

- 41 percent of transgender individuals do not find safety rest areas inclusive compared with 14 percent of total users.
- 21 percent of survey respondents do not find safety rest areas inclusive compared with 14 percent who did.

Some of the recommendations from respondents who felt safety rest areas were not inclusive:

- Rethink bathroom design and include gender-neutral options.
- Better lighting and more visibility to increase a sense of safety.
- Adjusting locations of women's restrooms so that entrances are visible from all parking lot areas.
- Limiting the space between the restroom buildings and the parking lot. Women would like the shortest travel distance possible between the restroom and the vehicle.
- Providing information to people staying beyond posted limits about where they can go if they are experiencing homelessness.
- · Additional safety requirements.

See Figure A-22: All users with a disability

See Figure A-23: All users: responses to inclusivity

Draft Review- Public Response

The draft public period was available from July 31, 2023 – Aug. 20, 2023. The public was able to provide comments through an online survey, email, mail or phone. During the public response period WSDOT received 114 total comments. Of those, 86 were received online, 25 through email, two by mail and one by phone.

FIGURE 25: All users responses to inclusivity

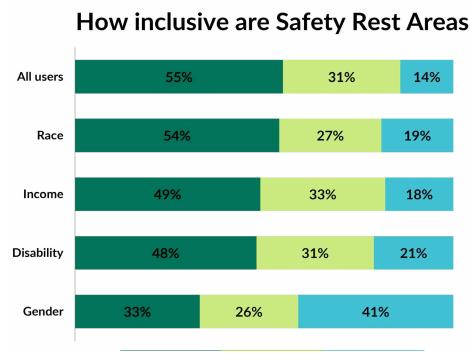


Figure depicts how inclusive users feel safety rest areas by underrepresented groups. Race includes respondents identifying as a non-white minorty. Income includes respondents making less than \$25k. Disability indicates respondents identifying as having a disability. Gender indicated respondents identifying as transgender,

The public response provided insight into what they appreciated about the plan and where they had concerns. Almost 48% of comments received had a recommendation or topic that was covered within the plan and the comment was emphasizing their support for the topic.

Of the overall comments:

- Forty-eight percent of responses were recommendations that were addressed as part of the plan with traveler specific examples. The main topics included:
 - Addressing safety and security
 - Improving rest areas facilities
 - Increasing truck parking
 - Addressing location signage
 - Adding addition family restroom amenities
- Twenty percent of comments were positive and main topics included:
 - 44% were positive about the plan as a whole
 - 36% agreed with the need for increased funding of safety rest areas
 - 16% suggested adding more locations
 - 4% agreed with the potential solution of truck only facilities

- Twenty percent of comments were negative and voiced concerns including:
 - 60% felt the plan did not address electric vehicle user needs*
 - 12% felt the costs were to high
 - 12% disagreed with the potential solution of truck only facilities
 - 16% were comments that were outside of the plan's scope
- Three percent of comments were new ideas that were not addressed in the plan included:
 - Safety rest area location naming could be adjusted to the state route and mile marker to make it easier for travelers to find locations.
 - Safety rest area locations in more rural areas of the state could be considered as transfer points for public transportation partners.
- Nine percent of comments were unrelated to the plan and related to specific locations or non-safety rest area concerns.

Given the number of comments about electric vehicles, please refence an in-depth section on the topic in Appendix B- electric vehicles. Electric charging stations are not currently planned at safety rest areas. Federal regulation prohibits commercial activities in the right of way at safety rest areas, which includes the installation of electric vehicle charging stations that require payment. Current federal and state laws make the long-term ongoing maintenance and electricity costs unsustainable without private partnerships.

The public response was appreciated and will be saved for future Safety Rest Area Program working groups.

IN SUMMARY

Washington safety rest area stakeholders represent a diverse group, from race to level of education and in how each one interacts with the program. It is vital that, in all aspects of planning, such diversity is recognized and represented.

WSDOT worked diligently to include all of the state's voices in the development of this plan through virtual and inperson meetings, online surveys, field work, and public outreach. These efforts to reach all people where they are and to seek out voices not often heard helped to create a plan with the needs of all communities at its core.

2023 Washington State SAFETY REST AREA STRATEGIC PLAN

APPENDIX BPROGRAM OVERVIEW

CONTENTS

Appendix B

Program Overview
WASHINGTON SAFETY REST AREA STORY
TOTAL ANNUAL USERS
Peer State safety rest area renovation costs
PEER STATE REVIEW
SAFETY 85
Personal safety
Washington safety rest area rules and regulations
Human trafficking
Highway safety
2023 Washington State Safety Rest Area Site Evaluation Study
Crash costs for highway safety analysis
Spacing distance between safety rest area locations
PEOPLE LIVING UNSHELTERED AT SAFETY REST AREAS
Parking violations
Towing Vehicles at rest areas
Encampments
Smokey Point Northbound and Southbound
Gee Creek Southbound
Washington 211
FINANCIALLY SUSTAINABLE OPERATIONS
Safety rest area condition assessments
CUSTOMER EXPERIENCE
Operations
Types of safety rest areas
New concepts and emerging classifications
Safety rest area closures, new locations and expansion
Emergency closures
Intermittent/seasonal/economic closures
Maintenance closures
Safety rest area closure communication
New facilities or expansion of existing facilities

	Organization
	Preventive maintenance
	Corrective maintenance
	Water and waste treatment
CUS	TOMERS AND COMMUNITY INVOLVEMENT
	Inclusive and accessible safety rest areas
	Americans with Disabilities Act
	Addressing gender
	Community involvement
	Free coffee program
	Free coffee program and reduced participation
	Litter removal
	Community involvement and peer state findings
	Tourism
	Recreational vehicle users
	RV customer needs
	RV sanitary dumps
	Washington code specific to RV sanitary disposal stations
	RV sanitary disposal concerns
	RV sanitary disposal financial data
	Alternative RV sanitary disposal locations
VAL	UE-ADDED SERVICES
	Public-private partnerships
	Public-private partnerships near single point access
	Grants
FED	ERAL INTERSTATE OASIS PROGRAM
	Washington State Department of Services for the Blind and vending at safety rest areas
	Advertising and sponsorship
	StoreyCo, Inc advertising
	Federal and state laws – safety rest area vending and advertising
	Electric vehicles

COMMERCIAL TRUCKS
2021 Washington state truck parking workshop
2021 Washington State Joint Transportation Commission
2022 Washington truck parking assessment
Commerical truck-only parking facilities
Commercial truck crash data
RESILIENCY
Environmental sustainability at safety rest areas
Green Design and Sustainable Options
Biosolids as a source of renewable energy

Appendix B

Program Overview

WASHINGTON SAFETY REST AREA STORY

The first safety rest areas opened in the late 1950s, and the first-generation development of rest areas continued through the mid-1970s. The Federal Aid Highway Act of 1956¹ initiated funding for the Interstate Highway System, which included safety rest areas. They were initially planned to be funded on the same federal/state shared-funding basis as the rest of the highway system, with the federal government responsible for most of the expenditures and state governments accountable for the planning and implementation of the system. In 1959, just a year after the American Association of State Highway and Transportation Officials issued the guidelines for rest area development (A Policy on Safety Rest Areas for the National System of Interstate and Defense Highways), they drastically reduced federal funding allocations for rest area development.² The Bureau of Public Roads (later the Federal Highway Administration) notified state governments that funding for safety rest area construction would be limited, and states would be responsible for buildings, structures, and amenities.

In 1933, the Landscape Division was established in Washington state, and they were later responsible for state rest areas. Between 1945 and 1965, reports indicate they spent \$150,000 yearly on roadside beautification and rest areas.

The Highway Beautification Act of 1965 reinvigorated rest area development and new legislation required each state to develop a master plan for it. The act reinstated funding for all areas of rest area development, which supported the growth of safety rest areas throughout the country and Washington state. Washington State Director of Highways Charles G. Prahl was excited about the Beautification Act, writing, "It is requested that you pay particular attention to those projects on which you are now preparing reconnaissance and/or right of way plans, keeping in mind any natural beauty sites that can be protected by the acquisition of additional right of way. If so, they should be included in your submission of plans to this office. It is also suggested that your review those projects which have been completed with the thought in mind that it those areas possess undisturbed natural beauty spots, the acquisition of additional right of way could possibly preserve this natural beauty."

"It will give us the opportunity to demonstrate the highway builders' concern with, and ability to serve, the broad range of public interest and human values."

- Charles G. Prahl, Washington Director of Highways, 1967

The state planned to construct 12-15 new rest areas by 1967. Washington's safety rest area facilities were designed with the help of the Highway Commission. The models included restroom structures made from native stone and tinted buff concrete blocks with hand-hewn flat roofs.

Rest areas were received favorably, and developers began to see that safety rest areas were more than the practical function they served – they were state ambassadors. Developers saw their ability to provide excellent roadside facilities as a positive reflection on the quality of their state government and its citizens. Since most of the Interstate Highway System passed by existing towns, safety rest areas were the primary local contact that travelers would have within a state.³

The Blue Lake Safety Rest Area was the first safety rest area built in Washington in 1966. The oldest existing

¹ Federal-Aid Highway Act of 1956. Public Law 84-627. Enacted June 29, 1956

² AASHO. A Policy on safety rest areas for the National System of Interstate and Defense Highways 1958.

Washington Heritage Register. Horn School Safety Rest Area. Property ID 719322. 2019

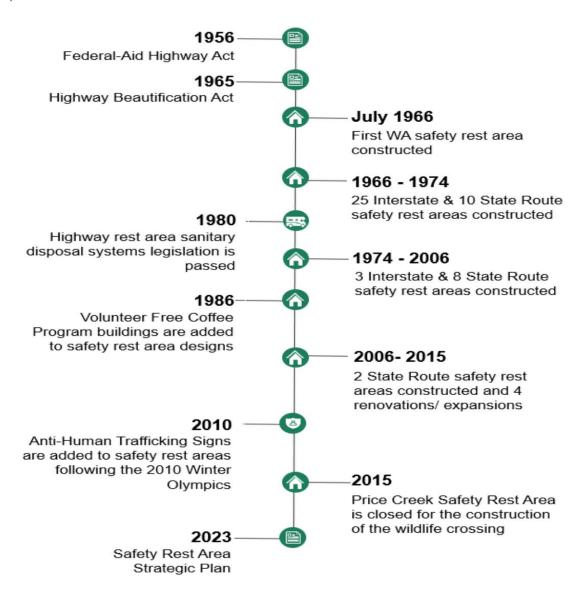
facility within the Safety Rest Area Program is Traveler's Rest in Snoqualmie Pass. Built in 1938, this facility was one of the Roosevelt-era New Deal projects. It was designed as a 40-toilet outhouse with an area for visitors to change into ski equipment. It was later converted to a rest area and updated when the Price Creek Safety Rest Area closed to accommodate the new wildlife crossing.

In 1980, a group of recreational vehicle users worked together to pass legislation to add eight RV sanitary disposal systems at safety rest areas, including I-5 northboung and southbound Gee Creek, I-5 soundbound Sea-Tac, I-5 southbound Silver Lake, I-90 eastbound and westbound Winchester, I-90 eastbound Sprague Lake, and I-82 northbound and southbound Selah Creek.

In 1986, WSDOT began constructing "free coffee" buildings at several safety rest areas. The 2010 Winter Olympics in Vancouver, British Columbia brought attention to human trafficking. During the event, temporary signs were added to safety rest areas. Following the event, the first versions of permanent anti-human trafficking signs were added to facilities throughout the state. In 2022, signs were updated and added to each restroom stall.

Today's program has grown and changed with a program that serves more than 24 million travelers annually and includes 47 safety rest areas and 20 RV sanitary dump stations at those locations.

FIGURE 27: Safety rest area timeline



TOTAL ANNUAL USERS

Usage of safety rest areas is calculated by the amount of water used at each location (i.e., the number of times the toilets are flushed at the facility). A 2004 Washington transportation summer study evaluated water usage and restroom-user counts and then compared the data with average annual daily traffic. They determined that water-usage data was more accurate than average annual daily traffic. Water usage is currently used to calculate total usage at 43 of the 47 safety rest areas in the program. Five locations have facilities that include vault toilets. These locations do not have access to water, and vault toilets do not flush. These locations are not included in the annual safety rest area user counts.⁴

The study found that about 73 percent of people entering safety rest areas use the restrooms. Data indicates that each person who utilizes the bathrooms uses approximately 4.00 gallons (± 0.39) of water. The Safety Rest Area Program has since updated the gallons-per-user data to account for water system changes.

There is no method to accurately capture total traffic at safety rest areas by vehicle type. In addition, more data is needed to evaluate the usage of RV sanitary dump stations.⁵ Current data has its limitations, but there are opportunities to invest in improving information in the future.

The usage of safety rest areas in Washington is rising.⁶ AADT data can also evaluate location usage. Assessing the stopping factor—which evaluates the total usage of the location compared to the usage of the section of highway it is located on⁷—will provide additional insight into how many people are using each safety rest area. Safety rest areas near urban areas have lower stopping factors, while safety rest areas situated in more rural areas with fewer options for stopping have higher stopping factors.

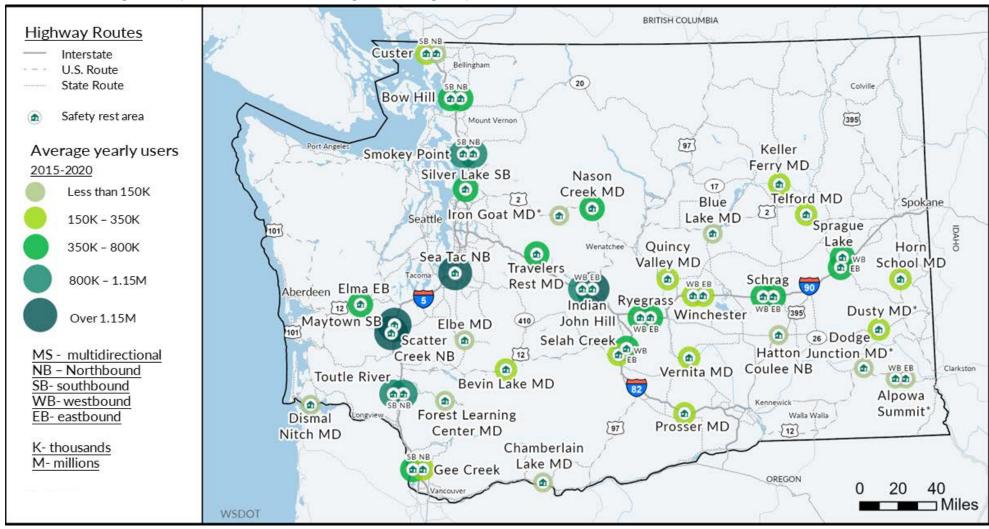
⁴ See Figure B-2: Washington safety rest areas usage map

⁵ Sewer meters are being installed at safety rest areas that will measure total waste and improve data collection moving forward.

⁶ Usage between 2011 and 2019 increased by 14.8 percent.

Washington's safety rest area stopping factor is between 1-39 percent.

FIGURE 28: Washington safety rest areas 2015-2020 average annual usage map



Of Washington's 47 SRAs, the busiest are along the I-5 and I-90 corridors (e.g., Scatter Creek, Maytown, Seatac, Indian John, and Smokey Point). Less busy SRAs are typically in areas with lower population density and may not have alternative stopping locations nearby (e.g., Custer, Dismal Nitch, Blue Lake, Telford, Horn School). Most user counts are calculated from water data based on toilet flushes. Vault toilet locations were estimated based on average annual daily traffic (AADT) and stopping factor.

TABLE B-1: Peer state rest area review

	Washington	Florida	California	Texas	Oregon	Arizona	Louisiana
Funding and locations							
Vehicle lane miles	167,632	275,376	396,540	683,533	162,101	146,465	134,115
Number of facilities	47	65	86	88	25	35	11
Annual capital, operations and maintenance budget	\$8,708,233	\$35,000,000	\$35,000,000	NA	\$15,289,996	\$12,300,000	\$5,672,727
Average per facility	\$185,282	\$538,462	\$402,299	NA	\$305,800	\$410,000	\$515,702
Standard amenities	•						
Restrooms	47	85	86	88	24	28	11
Running water	42	85	86	88	24	28	11
Picnic area	43	65	85	88	24	28	9
Vending machines	19	85	31	48	15	26	11
Designated truck parking	40	85	84	51	25	30	11
Expanded amenities			^				
Wi-Fi	0	12*	0	47	1	0	7
Digital interpretive displays	0	8*	86	36	LNA	0	2
EV charging stations	2	8*	28	0	0	0	0
Tourism or local exhibits	23	0	86	36	17	25	8
Children's play areas	0	0	0	35	0	0	0
RV sanitary dump stations	20	0	10	6	1	0	4
Security staff	0	65	0	66	0	Onsite caretakers	11
Law enforcement/ security office space	3	65	NA	30	0	NA	NA
Free coffee program	LNA	0	0	0	LNA	0	5
Horse area	0	0	0	0	2	0	0
*Welcome center or tolled facilities NA Data unavailable LNA Location information unavailable							

PEER STATE REVIEW

Peer state safety rest area renovation costs

State	Туре	Location	Year	Cost
Florida	New Location	I-10 Rest Area	2022	\$26,501,971
Florida	Renovation	I-75/SR 93A Rest Area NB Ramp	2020	\$16,902,111
Lousiana	Renovation	Mound Rest Area	2023	\$15,000,000
Florida	Renovation	I-75 Sumter County Southbound Rest Area	2022	\$14,629,525
Florida	Renovation	SR 93A Rest Area SB Ramp	2022	\$9,914,252
Arizona	Renovation	Haviland	2019	\$8,700,000
Arizona	Renovation	Senteniel	2022	\$7,100,000
Arizona	Renovation	McGuireville	2024	\$6,500,000
Arizona	Renovation	Sunset Point	2023	\$6,400,000
North Carolina	Renovation	Buncombe- County I-26	2022	\$5,000,000
CalTrans	Improvements	Gaviota Rest Stop [Wastewater & Electical]	2022	\$4,600,000

The Indiana Department of Transportation is calling for an investment of over \$600 million (an average of \$28.5 million per location) for improvements to 21 rest areas and welcome centers by 2030. This will support the execution of their 10-year plan to modernize facilities, construct new buildings, improve parking, and add more than 1,100 additional truck parking spaces.⁸

⁸ Clear Creek I-70 welcome center closing June 1 for two years. The Tribune-Star. May 11, 2023

SAFETY

Personal safety

Safety Rest Area Programs across the country have distinct ways of addressing safety within their facilities using staffing, private security, cameras, building design, and laws. Of the available safety options, clear laws and regulations supported by appropriate law enforcement seem to be consistent throughout the country. All peer-reviewed safety options were used in conjunction with law enforcement, and enforcement was a key theme for any safety rest area-related safety measure to be effective.

Many states rely on increased staff presence to reduce illicit activities at safety rest areas including providing onsite caretakers⁹ and attendants on duty 24 hours a day.¹⁰ Some states also provide private security and cameras.

An emerging trend is the connection of security equipment to state patrol. For example, Ohio is updating its safety rest areas with cameras and license plate readers that connect with the state patrol's system so that they can provide more efficient services and security measures.¹¹

Many states have additional regulations specific to safety rest areas. Oregon has more than 20 unique safety rest area regulations compared to Washington's six. In Oregon, individuals can be banned from a location for up to a year for breaking rules. Several states have stricter parking time limits. Florida and Illinois allow users to stay up to three hours and several states do not allow overnight parking. New Jersey regulations prohibit vehicles under five tons between 6 p.m. and 6 a.m. Sunday through Saturday. Saturday.

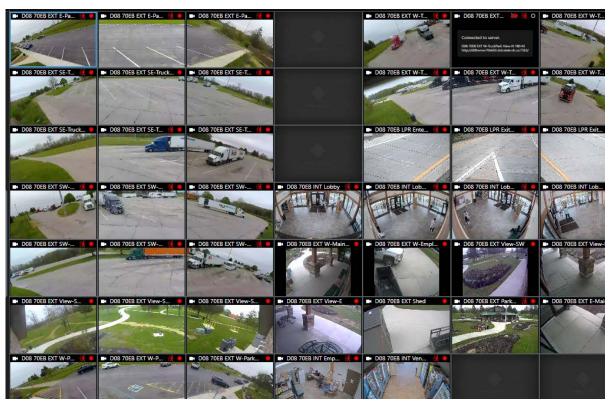


Image depicts security cameras included with updated safety rest area locations in Ohio. Image provided by the Ohio Department of Transportation.

⁹ Arizona Department of Transportation, Rest Areas Highway Maintenance. Rest Areas - Highway Maintenance | ADOT (azdot.gov)

Texas Department of Transportation, safety rest areas. Safety rest area list (txdot.gov)

Ohio Department of Transportation

Oregon Department of Transportation. Rule 734-030-0010 Prohibited Activities

New Jersey Transportation, Rest Areas - Route NJ 23, Traffic Regulations, Reference/Links

Washington safety rest area rules and regulations

Washington has limited rules for safety rest areas, and they have not been updated since 2003. This contrasts with neighboring and other states whose rules are stricter for parking, speed limits, camping, solicitation and other actions at safety rest areas.

Vehicles including cars, campers, trailers, and motorcycles can legally park for eight hours at Washington safety rest areas within any 24-hour period. Some stalls at safety rest areas have shorter parking time limits. Commercial trucks can legally park for an hour beyond federally mandated rest periods.¹⁴



Washington safety rest area rules and regulations

Washington Administrative Code (WAC) WAC 468-32-010 Rest Area Rules

defines the following regulations for the safety of the traveling public by governing the conduct and use of safety rest areas. The following restrictions apply to activities in safety rest areas:

- (1) Parking is only permitted in designated areas;
- (2) Litter containers are only for picnic and automobile litter;
- (3) Pets shall stay in designated areas and shall be on a leash at all times;
- (4) Open fires are prohibited;
- (5) Aggressive solicitation for money or goods with the intent to intimidate another person into giving money or goods is prohibited; and
- (6) Sanitary disposal systems are for dumping sanitary wastes only from recreational vehicles. Commercial vehicles are prohibited from using the sanitary disposal systems.

[Statutory Authority: Chapter 47.38 RCW. WSR 95-07-106 (Order 150), § 468-32-010, filed 3/20/95, effective 4/20/95.]

For more information, see <u>Appendix B Commercial Trucks</u>



Washington safety rest area rules and regulations

Revised Code of Washington (RCW) 47.38.020 | Limitations on use of rest areas

- (1) Except where specifically authorized by the department, it is unlawful for any person or persons to stop, stand, or park any vehicle, including but not limited to trailers, campers, and motorcycles, for more than eight hours within a twenty-four hour period, or for any person or persons to camp or to maintain a camp, tent, or other sleeping accommodation or facility, in any safety rest area within the limits of the right-of-way of interstate highways or other state highways or in other areas of state or interstate highways as designated in RCW 47.12.250¹⁵. The department may also designate zones within a safety rest area with shorter parking time limits for the purposes of maximum efficiency and safety. Commercial vehicles may park up to an hour beyond federally mandated rest periods.
- (2) Except where specifically authorized by the department, it is unlawful for any person or persons to stop, stand, or park any disabled vehicle, including but not limited to trailers, campers, and motorcycles, in any safety rest area for more than forty-eight hours, after which time the vehicle is subject to mandatory impoundment under RCW 46.55.080¹⁶.
- (3) The department shall post appropriate signage consistent with RCW $\underline{46.55.070}^{17}$ (1) at all safety rest areas regarding the parking time limits in this section.
- (4) The Washington state patrol shall enforce this section consistent with RCW <u>46.55.080</u>, and to the maximum extent practicable.

[2019 c 436 § 1; 1984 c 7 § 205; 1967 ex.s. c 145 § 30.]

RCW 6.13.040 Declaration of Homestead - Declaration of Abandonment

^{15 &}lt;u>RCW 47.12.250.</u> Acquisition of property for preservation, safety, buffer purposes

RCW 46.55.080. Law enforcement, authorized regional transit authority representative, other public official impound, private impound—Master log—Certain associations restricted.

¹⁷ RCW 46.55.070. Posting requirements—Exception.

Human trafficking

Human trafficking at safety rest areas remains a significant concern. Factors that make Washington more prone to human trafficking include international borders and ports, large rural areas, and a prevalence of agriculture workers. Human trafficking is a concern in rural areas because organizations that may be able to intervene on behalf of victims are further away.¹⁸

While safety rest areas offer the traveling public the chance to take a break from the road, victims of trafficking may stop with their traffickers to access facilities as well. To heighten awareness among both victims and travelers, WSDOT installed anti-human trafficking signage in safety rest area buildings that display the phone numbers for the local and national human trafficking hotlines.

That type of information should always be available to victims of human trafficking. Efforts started in 2010 when a volunteer advocacy group posted anti-human trafficking posters in safety rest areas during the Winter Olympics in Vancouver, British Columbia. The signs provided contact information to the national human trafficking hotline and were located on major interstates throughout Washington.

In 2022, with the support of several anti-human trafficking partners,¹⁹ new signs were created and installed in all safety rest areas in Washington. The signs are located within the bathroom stalls of each location so that victims might see the information while they are alone using the facilities and reach out for support.

According to Truckers Against Trafficking,²⁰ 7 percent of truckers have witnessed an incident of prostitution or sex trafficking in the last three years, and 26 percent recalled seeing an incident sometime during their careers. Truckers Against Trafficking has trained more than 1.5 million professionals. Additional information at travel kiosks directed toward the public or commercial truck drivers should also be available in the hopes of fostering a proactive, "see something, say something" anti-human trafficking culture.

Safety rest areas can be part of the system that puts an end to human trafficking. There is an opportunity to provide training to safety rest area staff throughout Washington. If WSDOT staff understands the basics of human trafficking such as red flags and reporting steps, they will be equipped and empowered to report suspicious activity and provide support to individuals in crisis.

Continued program collaboration with partners from the state Department of Commerce, the Anti-Human Trafficking Task Force, nonprofit organizations, and law enforcement will be essential in a comprehensive approach to ending human trafficking.

²⁰ Truckers Against Trafficking • TRUCKERS AGAINST TRAFFICKING

¹⁸ Human Trafficking in Rural America. Lisa Davis, Penn State Professor of Health and Policy Administration

Washington State Department of Commerce. Statewide Human Trafficking Task Force- Washington State Department of Commerce

Human Trafficking





Images depicts Anti-Human trafficking signage at safety rest areas.

RCW 47.38.080 Human trafficking information posters at rest areas

The department may work with human trafficking victim advocates in developing informational posters for placement in rest areas. The department may adopt policies for the placement of these posters in rest areas and these policies must address, at a minimum, placement of the posters in bathroom stalls. The posters may be in a variety of languages and include toll-free telephone numbers a person may call for assistance, including the number for the national human trafficking resource center at (888)373-7888 and the number for the Washington state office of crime victim's advocacy at (800)822-1067.

[2010 c 48 § 1.]

NOTES: Model notice on human trafficking: RCW 43.280.110.

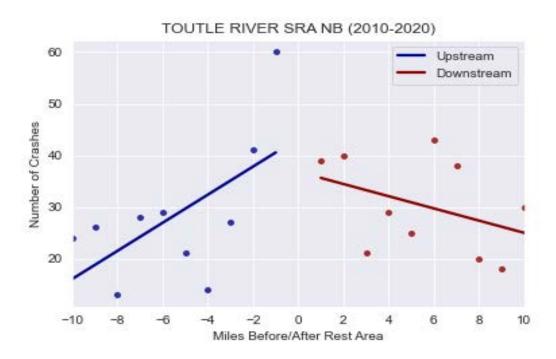
Highway Safety

2023 Washington State Safety Rest Area Site Evaluation Study

Crashes in Washington were evaluated upstream and downstream from safety rest areas to determine their effectiveness on highway safety. Washington evaluated a database of more than 4 million crash records to support the analysis from 2006-2020. The analysis filtered crashes based on the proximity to safety rest area locations reducing the total to more than 180,000 crashes, nearly 10,000 of which involved commercial trucks.

The analysis uses a regression discontinuity design to estimate the effects of safety rest areas on the number of crashes. The evaluation compares crashes approaching an safety rest area when drivers might be drowsy with crashes occurring past the safety rest area. Each safety rest area allows drivers to rest, heighten alertness, and decrease the risk of crashes following the stop. See the illustration below for I-5 northbound Toutle River Safety Rest Area.

FIGURE 29: I-5 north bound Toutle River Safety Rest Area collisions



The analysis indicated that, on average, safety rest areas are estimated to have contributed to the reduction of 2.94 crashes per rest area over the 2010-2020 study period. With a total reduction of 39.65 crashes over the 10-year study period, Toutle River NB is estimated to contribute the most to crash reduction, or nearly four crashes avoided each year. Each location should still be evaluated with other relevant safety data to understand additional factors that may create variances in the data. The analysis will be used in conjunction with other crash data to evaluate the safety effectiveness of each safety rest area location.

Crash costs for highway safety analysis

The economic benefit of safety rest areas was calculated using the FWHA Safety Program's Crash Costs for Highway Safety Analysis. Crash costs are often used as part of network screening to identify the locations with highest potential for safety improvements. In this assessment, collisions for safety rest area locations were used to evaluate the potential financial impact of safety rest areas based on collisions and severity during 2016-2020 for each safety rest area. Based on the analysis, WSDOT's safety rest areas provided a \$798 million dollar impact during that time, or \$3.4 million annually per location.

Collisions were evaluated based on whether they occurred upstream or downstream (15 miles each) from each safety rest area. The collusion costs were then calculated by multiplying the severity cost of each collision type for all safety rest areas.

All collision cost equivalencies were taken from the FWHA Safety Program's Crash Costs for Highway Safety Analysis. ²¹ Collisions are rated on the KABCO scale in which K is fatal, A is suspected serious injury, B is suspected minor injury, C is possible injury, and O is no apparent injury or property-damage only. The data set available for collisions in Washington safety rest areas only rated severity as fatal, injury, or property-damage only. Thus, a weighted average of those three types was used. The weights were drawn from the average distribution of these collision types as calculated from a 10-year sample of collision reports in Washington.

Equivalent collision costs saved by presence of Washington safety rest areas in 2023 dollars									
Fatal	\$296,504,250								
Injury	\$392,268,569	Total \$798,356,944							
Property damage only	\$109,584,125								

Spacing distance between safety rest area locations

Spacing distance between existing or planned new locations of safety rest areas is a key evaluating factor for changes to an existing Safety Rest Area Program. Spacing recommendations by states vary according to its department of transportation but most align with the guidance of The American Association of State Highway and Transportation Officials, which recommends spacing intervals of 60 miles. They also recognize the challenges with rigid spacing rules based on location availability and state that "professional judgment should be used concerning final spacing for their best use. The obvious point from which to assess this spacing is to calculate distance from the previous [rest] area."

When evaluating the distance between safety rest areas throughout the state, noting the location of the distance between safety rest areas and the prevalence of alternative service locations is important. Locations with greater distances between safety rest areas and few alternative service locations along the route are more critical than locations with many stopping locations.

In Washington, SR-14 multidirection Chamberlain Lake, I-5 nortbound SeaTac, I-82 eastbound Selah Creek, and I-90 eastbound Winchester are fewer than 60 miles from the next closest location. However, all the locations have several nearby alternative service locations.²²

²¹ Federal Highway Administration Office of Safety. Crash Costs for Highway Safety. 2018

Table B-2 shows safety rest areas locations with distance in miles to the closest safety rest area, distance in miles to the closest alternative service location, and total 24-hour alternative service location count. Rest areas marked "None" have no convenience store,

TABLE B-2: Safety rest area alternative service location information

Safety rest area	Distance to closest safety rest area (miles)	Distance to closest alternative service location (miles)	Alternative service location count		
SR-12 Alpowa Summit EB	25.3	47.2	2		
SR-12 Alpowa Summit WB	22.6	47.2	2		
SR-12 Bevin Lake MD	45.5	5.4	7		
SR-17 Blue Lake MD	37.4	9.4	6		
I-5 Bow Hill NB	29.5	10.6	15		
I-5 Bow Hill SB	31.2	16.2	17		
SR-14 Chamberlain Lake MD	81.5	8.8	5		
I-5 Custer NB	29.5	2	9		
I-5 Custer SB	37.4	3.1	9		
SR-401 Dismal Nitch MD	76.8	24.1	1		
US-12 Dodge Junction MD	22.6	16.7	2		
SR-26 Dusty/Mader MD	27.7	0.5	4		
SR-7 Elbe MD	45.5	17	9		
SR-8 Elma EB	35.4	1.9	15		
SR-504 Forest Learning Center MD	37.7	33.7	8		
I-5 Gee Creek NB	43.3	4.4	10		
I-5 Gee Creek SB	45.1	1.8	10		
SR-26 Hatton Coulee MD	29.6	21.2	9		
US-195 Horn School MD	37.9	30.6	4		
I-90 Indian John Hill EB	36.8	24.9	8		
I-90 Indian John Hill WB	36.6	17.1	8		
US-2 Iron Goat MD	23.7	none	0		
SR-21 Keller Ferry MD	31.4	15.4	1		
I-5 Maytown SB	38.7	5.9	15		
US-2 Nason Creek MD	23.7	none	0		
I-82 Prosser MD	41.9	0.3	2		
SR-28 Quincy Valley MD	24.3	15.4	6		
I-90 Ryegrass EB	35.4	16.5	16		
I-90 Ryegrass WB	39.5	34.9	16		
I-5 Scatter Creek NB	49.7	2.9	15		
I-90 Schrag EB	29.6	26.6	7		
I-90 Schrag WB	36.4	23.6	7		
I-5 Sea Tac NB	66.6	3.4	18		
I-82 Selah Creek EB	81.5	26.3	11		

gas station, or store type ASLs within a 30-mile radius that operate 24/7 and are within half a mile of the highway. *Indicates locations that are seasonal or have alternative hours or lack parking for all safety rest area users, such as commercial trucks or RVs.

Safety rest area	Distance to closest safety rest area (miles)	Distance to closest alternative service location (miles)	Alternative service location count	
I-82 Selah Creek WB	46.4	7	11	
I-5 Silver Lake SB	50.3	2.3	22	
I-5 Smokey Point NB	39.3	4.2	22	
I-5 Smokey Point SB	25.8	1.6	22	
I-90 Sprague EB	42.9	20.3	6	
I-90 Sprague WB	52	26.8	6	
US-2 Telford MD	31.4	16.5	2	
I-5 Toutle River NB	49.2	6.7	6	
I-5 Toutle River SB	38.7	11.1	6	
SR-906 Travelers Rest MD	36.6	22.5	7	
SR-24 Vernita MD	41.9	30.6	4	
I-90 Winchester EB	68	19.6	7	
I-90 Winchester WB	30.9	26.3	7	

PEOPLE LIVING UNSHELTERED AT SAFETY REST AREAS

Homelessness is a systemic, nationwide issue whose effects are evident in Washington including state rights of way and at the state's safety rest areas. There are many root causes at play, including unemployment, poverty, physical and mental health issues and addiction, but the overarching need to move people on the path to safe, stable housing is affordable housing.

As a transportation agency, WSDOT does not have the staff, resources, or expertise to address the underlying causes of homelessness alone – and so must work with various partners including local governments, social service outreach and law enforcement.²³

Support for homelessness with the state's right of way, including safety rest areas, must come from a multi-agency response.

Parking violations

Safety rest areas are intended for short-term visits by the traveling public and freight haulers. They are necessary for preventing drowsy driving, and it is essential that parking is always available.

Safety rest area parking limits:

- Automotive and recreational vehicle travelers 8 hours within 24 hours²⁴
- Commercial vehicles 11 hours within 24 hours







Parking images: Illegally parked RV and trucks, one hour parking only signs, 26 illegally parked vehicles at Silver Lake Safety Rest Area.

Towing Vehicles at rest areas

Towing vehicles that have stayed past parking limits is one of many tools to consider in rest area management, but state Supreme Court rulings about RVs as homesteads ²⁵, and the agency's compassionate approach to provide services and info about available housing to people experiencing homelessness, also need to be considered in the overall approach to rest area management

²³ Public Health Associated with Homeless Encampments on Department Owned Rights of Way. Nov 2022

²⁴ Several locations may include parking spaces that have shorter parking time limits.

²⁵ City of Seattle v. Long. Justia US Law

FIGURE 30: Washington safety rest areas encampment density

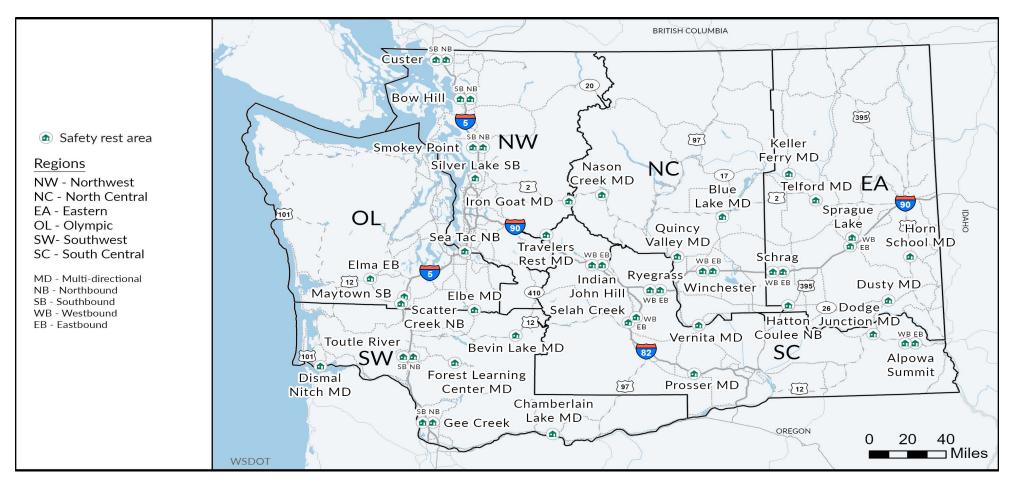


Image depicts encampment density near safety rest area locations.

Encampments

Homeless encampments are a public safety concern at safety rest areas. Smokey Point near Marysville has had ongoing challenges with users staying beyond legal parking limitations. In June 2022, Washington State Patrol, in conjunction with WSDOT and the state Department of Commerce as part of the state Right of Way Safety Initiative, increased enforcement, including providing contacts for government and nonprofit groups to individuals experiencing homelessness.

Encampments come with social and safety challenges. In Seattle, encampments average 33 medical responses and five fire responses per day and two reports of gunfire per week.²⁶

- Safety rest areas located near urban communities, especially along the I-5 corridor, tend to experience the highest levels of homeless encampments.
- Individuals living in WSDOT's safety rest areas affect WSDOT employees in varying ways. WSDOT staff often feel helpless to connect individuals with the resources they need and may have concerns for their own safety because of drug use or aggressive behavior.
- As part of the strategic planning process, we have collaborated with 211 and Volunteers of America to explore
 ways to better support people experiencing homelessness at safety rest areas, including connecting them with
 services.

I-5 Smokey Point Northbound and Southbound

In partnership with Washington State Patrol and the state Department of Commerce, WSDOT closed these locations July 18-29, 2022, to create a plan to keep people from staying beyond posted parking limits and to organize support and outreach for people experinecing homelessness at the site. To support change:

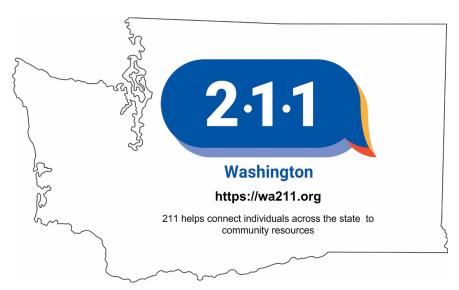
- Washington State Patrol added more patrols.
- WSDOT installed new parking signs clearly labeling a commercial trucks-only parking lot.
- WSDOT, Washington State Patrol, the state Department of Commerce and service provider Volunteers of America collaborated to provide outreach, support and housing for individuals experiencing homelessness.
- WSDOT also closed the RV parking lot at the Smokey Point Safety Rest Areas until further notice to prevent people from staying there long-term. The rest of the rest area, including RV dump sites, remains open.

I-5 Gee Creek Southbound

 The southbound Gee Creek rest area, north of Vancouver, was temporarily closed to the public on July 21, 2022, due to police activity for a report of weapon-brandishing between two individuals residing in the RV parking lot. Like Smokey Point, the RV parking at I-5 Gee Creek SB is closed until further notice,, but the rest of the safety rest area remains open.

²⁶ One Seattle Homeless Action Plan. City of Seattle

Washington 211



UWW 211 PSA Final HD - YouTube

Connecting people to resources is one of the first steps to helping them overcome life's challenges. Safety rest areas are often located where it is more challenging to provide services. In-person interviews with people living in safety rest areas and employees working at those locations indicated a lack of connection to local community resources.

WSDOT research found that 211 offers an opportunity to support that gap throughout the state. WSDOT recommends adding signage to safety rest areas statewide with 211 information as an additional resource to the agency's other partner-based outreach. Individuals experiencing crisis or homelessness can connect to 211's database of more than 27,000 local resources in their community, including housing, food, health, childcare, elder care, crisis intervention, and more.²⁷

As part of WSDOT's focus on resiliency, 211 provides resources during times of crisis and disaster. As part of the Washington Emergency Management Plan, it provides an established number for non-life threatening situation information, including disaster status, evacuation routes, road closures, shelter location, and coordination with local resources.

FINANCIALLY SUSTAINABLE OPERATIONS

Safety rest area condition assessments

Safety rest areas are evaluated at the site level using a facility condition rating system, and WSDOT completed condition assessments on 47 safety rest areas in 2021. Given that the most critical structures to safety rest area operations include water, sewer, and pavement, the site rating is the most accurate representation of the condition of each location.

Safety rest areas align with WSDOT's Capital Facilities division's condition-assessment standards, which aim for evaluation consistency statewide so that funding is appropriately designated to the greatest need. The standards were updated in 2022 to align with the International Facility Management Association. The condition assessments are one tool for determining the prioritization of critical projects.

Historically, planned projects have been programmed based on the greatest need. Given the number of failing assets and limited capital moving forward, Safety Rest Area Program weights will also be used to inform the prioritization of projects.

In the 2021 condition assessments, 87 percent of the safety rest areas were rated in critical condition, and 28 safety rest area buildings will reach 50 years of age or more in the next five years. A review of safety rest area condition since 2015 shows a decline in locations rated in good condition and a sizable increase in the total sites rated in critical condition²⁸. With the deterioration in condition ratings and safety rest areas reaching 50 years in age, there is an urgent need for considerable investment in the replacement or rehabilitation of safety rest areas.

The Safety Rest Area Program is committed to serving as good stewards for the state by continuing to invest funds in developing and maintaining the facilities that best meet user needs. Based on available funding, WSDOT may be forced to make decisions to close some safety rest areas. In those instances, the findings will be carefully considered with the community's involvement and informed by public safety needs, the Safety Rest Area Program weights, and the Code of Federal Regulation (23 CFR 752).

The typical cost to close a full-service rest area is \$600,000-750,000²⁹. Over the next 15 years, WSDOT will need to invest \$375-\$525 million to upgrade or renovate the aging facilities. If funding is not available to support updates, tradeoff decisions will need to be made. It is recommended that locations that are unlikely to be prioritized for funding should plan for timed closures to coincide with major building improvement needs ³⁰ or untimed closures when locations experience building repairs in excess of \$50,000.

²⁸ See Figure B-5: safety rest area condition assessments

²⁹ Building removal is estimated to be \$350,000. In addition, water, sewer, and Federal ROW funding credits are variable and would need to be evaluated at each location.

Major building improvement needs could be based on condition assessments or the timing of critical system failures. As locations not prioritized for funding have major infrastructure failures, WSDOT teams will complete a location trade-off and funding analysis to determine recommendations for the specific location.

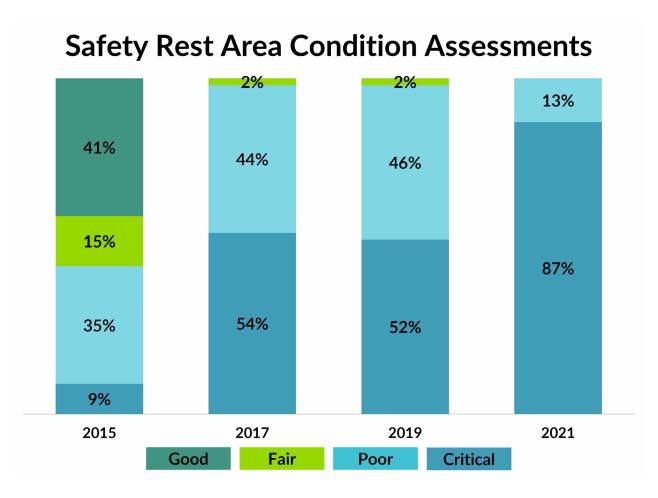
FIGURE 31: Washington safety rest area condition rating map



Condition rating is the average of the rating of building and site elements at each rest area site. Building ratings are calculated from the backlog and replacement costs.

Condition Rating	Description
	System components are in good condition, with some elements showing signs of deterioration
Good ³¹	that require attention, but are typically safe and reliable with minimal capacity issues and low risk
	of failure.
	The facility shows signs of deterioration and requires attention, some elements exhibit significant
Fair	deficiencies in condition and functionality, and there is an increased risk of failure with some
	components approaching the end of their service life.
	A large portion of systems exhibit significant deterioration, and condition and capacity are of
Poor	serious concern. There is a strong risk of component/ system failure. These multiple major
	deficiencies will lead to unexpected repairs and unplanned costs.
	A large portion of systems exhibit significant deterioration, and condition and capacity are of
Critical	serious concern. There is a strong risk of major component/ critical system failure that will lead
Citical	to a need for significant structural repairs, renovation, or replacement. The potential for whole
	building closure is high.

FIGURE 32: safety rest area condition assessments



Gray Notebook 83 - quarter ending September 30, 2021 (wa.gov)

CUSTOMER EXPERIENCE

Operations

Types of safety rest areas

WSDOT uses safety rest area classifications based on the amenities they provide. All safety rest areas are ADA accessible and provide restroom facilities and parking lots.

- Class 1 facilities are open 24 hours daily, offering drinking water, travel displays, and vending machines. Washington has 16 Class 1 facilities, all located on interstate highways. These safety rest areas are typically located on larger (15-30 acres) sites. They feature picnic areas, lighted walkways, and parking lots for commercial trucks and recreational vehicles. They may also contain pet areas, scenic views, and regional or historical interpretative information.
- Class 2 facilities may be open 24 hours per day but may also be seasonally operated. They range in size from 5-15 acres and include flushing or vaulted toilets. They feature picnic facilities and paved parking at a minimum. They may also contain pet areas, scenic views, and regional or historical information. Washington has 25 Class 2 facilities: 11 on interstate highways and 14 are on non-interstate highways.
- Class 3 facilities are vaulted-toilet facilities that include picnic facilities, paved lots, and historical or interpretive displays. They may be open 24 hours per day, but many are seasonal locations. They are located on smaller sites ranging from 1-5 acres. Washington has six Class 3 facilities. They are all situated on non-interstate highways.

New concepts and emerging classifications

- Two additional classifications are emerging but have not been incorporated into the safety rest area facility classifications: urban format safety rest areas and truck-only locations.
 - An urban format safety rest area is a new concept with amenities of Class 1 facilities. The locations under consideration are all located on interstate highways near more prominent urban areas with smaller RV/ trailer parking facilities and expanded truck parking facilities.
 - Truck-only locations are a new concept. Most offer a minimum of gravel parking lots, port-a-potties, and trash service. Truck-only locations are emerging around the country, and some locations provide full restroom facilities.

TABLE B-3 - Safety rest area amenities list

TYPE	Safety rest area location	ADA	Drinking water	Travel info	RV dump	Vending	Picnic area	EV charging	Hours of operation	Truck parking spaces
C-1	I-5 Bow Hill NB MP 238	√	√	√			√		24/7/365	11
C-1	I-5 Bow Hill SB MP 238	\checkmark	\checkmark	\checkmark			\checkmark		24/7/365	13
C-1	I-5 Gee Creek NB MP 11	\checkmark	\checkmark	\checkmark	√	\checkmark	\checkmark		24/7/365	22
C-1	I-5 Gee Creek SB MP 12	\checkmark	\checkmark	\checkmark	√	\checkmark	\checkmark	\checkmark	24/7/365	11
C-1	I-5 Maytown SB MP 93	\checkmark	\checkmark	\checkmark		\checkmark	\checkmark		24/7/365	12
C-1	I-5 Scatter Creek NB MP 90	\checkmark	\checkmark	\checkmark	\checkmark		\checkmark		24/7/365	37
C-1	I-5 Sea Tac NB MP 140	\checkmark	\checkmark	\checkmark	\checkmark	\checkmark	\checkmark		24/7/365	18
C-1	I-5 Silver Lake SB MP 188	\checkmark	\checkmark	\checkmark	\checkmark	\checkmark	\checkmark		24/7/365	12
C-1	I-5 Smokey Point NB MP 207	\checkmark	\checkmark	\checkmark	\checkmark	\checkmark	\checkmark		24/7/365	11
C-1	I-5 Smokey Point SB MP 207	√	√	√	√	√	√		24/7/365	10
C-1	I-5 Toutle River NB MP 54	√	√	√			√		24/7/365	25
C-1	I-5 Toutle River SB MP 54	√	√	√			√		24/7/365	25
C-1	I-82 Prosser MD MP 80	√	√	√	√		√		24/7/365	7
C-1	I-82 Selah Creek WB MP 22	\checkmark	\checkmark		\checkmark		\checkmark		24/7/365	11
C-1	I-90 Indian John Hill EB MP 89	\checkmark	\checkmark	\checkmark	\checkmark	\checkmark	\checkmark		24/7/365	23
C-1	I-90 Indian John Hill WB MP 89	\checkmark	\checkmark	\checkmark	\checkmark	\checkmark	\checkmark		24/7/365	19
C-2	I-5 Custer NB MP 267	\checkmark	\checkmark	\checkmark		\checkmark	\checkmark	\checkmark	24/7/365	14
C-2	I-5 Custer SB MP 269	\checkmark	\checkmark			\checkmark	\checkmark		24/7/365	11
C-2	I-82 Selah Creek EB MP 24	√	\checkmark	√	√		√		24/7/365	11
C-2	I-90 Ryegrass EB MP 125	√	\checkmark			√	√		24/7/365	9
C-2	I-90 Ryegrass WB MP 126	√	\checkmark			√	√		24/7/365	8
C-2	I-90 Schrag EB MP 198	√	√			√	√		24/7/365	18
C-2	I-90 Schrag WB MP 198	√	√		√	√	√		24/7/365	19
C-2	I-90 Sprague EB MP 241	√	√		√	√	√		24/7/365	20
C-2	I-90 Sprague WB MP 242	√	√			√	√		24/7/365	15
C-2	I-90 Winchester EB MP 161	√	√		√		√		24/7/365	8

ТҮРЕ	Safety rest area location	ADA	Drinking water	Travel info	RV dump	Vending	Picnic area	EV charging	Hours of operation	Truck parking spaces
C-2	I-90 Winchester WB MP 161	√	√		√		√		24/7/365	9
C-2	SR-12 Bevin Lake MD MP 126	\checkmark	\checkmark				\checkmark		24/7/365	6
C-2	SR-14 Chamberlain MD MP 73	\checkmark	\checkmark	\checkmark			\checkmark		24/7/365	6
C-2	SR-17 Blue Lake MD MP 89	\checkmark	\checkmark				\checkmark		SEASONAL	0
C-2	SR-21 Keller Ferry MD	\checkmark	\checkmark				\checkmark		24/7/365	0
C-2	SR-24 Vernita MD	\checkmark	\checkmark		\checkmark		\checkmark		24/7/365	6
C-2	SR-26 Hatton Coulee MD	\checkmark	\checkmark		\checkmark		\checkmark		24/7/365	9
C-2	SR-28 Quincy Valley MD	\checkmark	\checkmark				\checkmark		24/7/365	6
C-2	SR-401 Dismal Nitch MD	√	√	√			√		24/7/365	7
C-2	SR-504 Forest Learning MD	\checkmark	\checkmark	\checkmark			\checkmark		24/7/365	7
C-2	SR-8 Elma EB	√	√		√	√	√		24/7/365	36
C-2	SR-906 Travelers Rest MD	√	√						24/7/365	0
C-2	US-195 Horn School MD	√	√				√		24/7/365	5
C-2	US-2 Nason Creek MD	√	√		√	√	√		SEASONAL	18
C-2	US-2 Telford MD	√	√				√		24/7/365	9
C-3	SR-12 Alpowa Summit EB	√		√			√		24/7/365	4
C-3	SR-12 Alpowa Summit WB	√		√			√		24/7/365	4
C-3	SR-26 Dusty/Mader MD	√							24/7/365	0
C-3	SR-7 Elbe MD	√		√			√		LIMITED	0
C-3	US-12 Dodge Junction MD	√							24/7/365	0
C-3	US-2 Iron Goat MD	√							SEASONAL	0

Safety rest area closures, new locations and expansion

Emergency closures

Emergency closures are unanticipated and are required to preserve public health or safety. Safety rest area services are suspended immediately when a condition is determined to be a public health or safety hazard, such as:

- Water safety concerns.
- Utility outages.
- A building has a structural issue that will impact the safety of users for the location.
- Law enforcement, including Washington State Patrol, deems it necessary to close the location for the public's safety.

Intermittent/seasonal/economic closures

Intermittent/seasonal closures are planned and scheduled to respond to seasonal issues such as weather or an expected and documented reduction in demand during a specific timeframe. Economic closures are planned closures or the temporary suspension of services to respond to unexpected budget concerns. Financial closures may occur after careful consideration in reducing program costs.

Closure schedules will be recommended by regions for approval by the Safety Rest Area Program so that notification can be given to safety rest area partners and communication groups.

Maintenance closures

Maintenance closures are planned and scheduled to perform semi-annual maintenance at larger safety rest areas where more major plumbing, electrical, or parking lot maintenance activities must be completed. It allows for completing tasks that would pose safety risks with the safety rest area open to the public.

Safety rest area closure communication

Communication comes from many places within WSDOT, and communication with the traveling public is a common concern from the traveling public. Commercial truck drivers want to be able to plan appropriately for safety rest area closures. WSDOT has teams that work together to communicate information to the traveling public.

The WSDOT teams that support communications include regions and regional communicators, headquarters, and headquarters communications. Safety rest area maintenance leads, supervisors, and superintendents report planned maintenance closures to the regional communicators and the HQ safety rest area teams. Information is shared with freight communication partners with details on the planned closure. Information is emailed to affected stakeholders ahead of the closure and then made available online in traveler alerts during the closure. Safety rest area region staff also support notifications with signs at the rest area.

Unplanned closures have less reaction time, and the closure length is usually unknown. The information is shared through traveler alerts as soon as possible, and communication through regular teams may miss steps creating barriers to communication with all impacted parties. Examples of unplanned closures include loss of power, water safety concerns, or significant safety incidents.

New facilities or expansion of existing facilities

Decisions for opening new locations should not be made lightly given the long-term impacts on the program. Funding availability, program weights³² and Federal Highway Administration requirements will be considered.

Expansion or the evaluation of new locations was initially outlined in the 2008 Washington Safety Rest Area Strategic Plan. It aligns with AASHTO guidelines, and the core <u>program evaluation criteria</u> that evaluate locations based on safety. If funding opportunities become available to support expansion or new locations it should be evaluated in a tradeoff-off assessment and meet four qualifiers.

Safety rest area expansion or new location criteria

Trade-Off Assessment

An initial tradeoff assessment should be conducted to understand if the existing program's overall financial sustainability is possible for existing locations and whether the funding is able to maintain existing operations. Would the new location be a better option for the traveling public than existing locations that may not receive long-term funding due to the expense of opening a new location?

Initial Qualifier: Alternative Service Locations

The Safety Rest Area Program, like the Federal Highway Administration (FHWA), has adopted The American Association of State Highway and Transportation Officials (AASHTO) guidelines for safety rest area spacing. The program's goal for statewide coverage is to ensure the traveling public has effective stopping opportunities every 60 miles along interstates and state routes. Partnership opportunities can influence the program into evaluating a site within 60 miles of another effective stopping opportunity in the interest of improved services to the traveling public. In large urban areas with numerous options for stopping, a location may be less necessary than on routes with few alternative options.

Secondary Qualifier: Safety Benefit analysis based on average annual traffic volume, collision data, and societal costs per type of collision to determine the site selection rating. This is included in the Safety metrics of Appendix C. The second step in the potential expansion process is an analysis of the AATV and collision data. New safety rest areas are expected to reduce fatigue-related accidents by 10 to 30 percent. The collision data within 30 miles of the location for the six years prior to the evaluation is used for analysis. The ratio between AATV and fatigue-related collision data and consideration for the annual societal cost of the collisions will identify which areas could have the most societal benefit.

Third Qualifier: Additional location information, such as scenic byways and existing highway safety measures, will be used to increase or decrease the value of a proposed site. The third qualifier is additional information to determine the desirability of the evaluated site. It considers if the site location is on a scenic byway, which would increase its benefit. It also considers the existing use of highway safety measures such as rumble strips, roadway lighting, and guardrail in the evaluated area which would reduce a new safety rest areas total benefit to the area.

Last Qualifier: Feasibility analysis to identify available utilities, adjacent land conditions, etc. This step will determine what the site can potentially handle for traffic and use volumes. The last qualifier is an evaluation of site characteristics which will determine the feasibility of constructing a new safety rest area in the vicinity and the classification of the new safety rest area, according to the The American Association of State Highway and Transportation Officials Guide for Development of New Safety Rest Areas. Tradeoffs and compromises must be made when evaluating new locations. Professional judgment must be applied, which will be detailed in the project prospectus when a new facility is proposed.

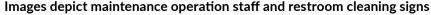
FIGURE 33: Washington safety rest area condition rating map



Condition rating is the average of the rating of building and site elements at each rest area site. Building ratings are calculated from the backlog and replacement costs.

Organization

Safety rest areas are managed and operated collaboratively by WSDOT's HQ Maintenance Operations Division and six regional maintenance divisions. The Facilities Office manages policy, planning, capital budget and compliance; the operations budget is completed by the Maintenance Office; and each region's maintenance division manages daily operations.







Maintenance activities

The Maintenance team performs tasks within safety rest area that are grouped into preventive and corrective maintenance.

Preventive maintenance

This is regular maintenance that keeps the facility in good repair. It is estimated by evaluating the building and equipment inventories and developing preventive maintenance schedules and procedures that support tracking performance, hours, and material costs.

Corrective maintenance

This is characterized by unplanned one-time, emergency, breakdown, or corrective repairs. Corrective maintenance is done in a tactical and reactive approach. With limited resources and funding, corrective maintenance may replace planned preventive maintenance activities.

Water and waste treatment

WSDOT manages water systems at all safety rest areas. While some safety rest areas are located on interstates and connect to municipal water and sewer services, most are supported by wells and septic systems. Drinking water obtained from drilled wells and springs must be safe for consumption and conform to state and federal laws. These locations are managed with regulatory oversight from the EPA and the state Department of Health.

The Clean Water Act³³ gives the state Department of Health³⁴ regulatory responsibility for overseeing public water systems. The critical requirements of these public water systems include monthly water quality sampling, contaminant monitoring, a certified operator to manage the Safety Rest Area Program, regular inspections, and obtaining an annual operating permit for each location.

WSDOT is evaluating opportunities for adding technology capabilities to support cloud-based resource monitoring systems to improve program effectiveness.

³³ Environmental Protection Agency (EPA), Clean Water Act 1972

Washington Title 70A RCW Environmental Health and Safety

CUSTOMERS AND COMMUNITY INVOLVEMENT

Inclusive and accessible safety rest areas

WSDOT is committed to providing facilities that are welcoming and inclusive to all users. Most safety rest areas were not built to support modern inclusivity needs. Today's population includes aging people with accessibility needs, modern families, and single parents traveling with young children. As well, more women are working in careers such as commercial trucking.³⁵

Americans with Disabilities Act

Existing Washington Safety Rest Areas meet Americans with Disability Act accessibility guidelines. Safety rest area design guidance follows the ADA Accessibility Guidelines for Buildings.

Washington Safety Rest Area ADA Resources

Chapter 1710 Washington Safety Rest Area Design Guidance

Americans with Disabilities Act (ADA) Accessibility Guidelines for Buildings and Facilities; Architectural Barriers Act (ABA) Accessibility Guidelines






Image depicts ADA signage and adult changing table

Accessibility

Safety rest areas were not built to support many of today's modern accessible amenities. While locations meet the ADA guidelines, they do not necessarily meet all the needs of the Washington traveling public. Feedback from the 2022 Safety Rest Area Customer Survey³⁶ brought about requests for adult changing tables, roomier ADA stalls, and additional ADA stalls.

Safety rest areas have not undergone a statewide accessibility audit since before 2008. There is an opportunity to improve communication and understand specific locations where deficiencies exist. The Virginia Department of

See Appendix A Amenities and facilities

³⁶ Ibid

Transportation approaches gathering ADA information at its safety rest areas by duplicating the federal inspection checklist in a user-friendly mobile application, allowing for an interactive process with users at individual locations. The information is then collected and stored in interactive dashboards within ArcGIS.³⁷

"Help with toileting is a common need for aging adults with disabilities and other conditions. Many adults and children need access to changing spaces larger than a baby changing table. Everyone deserves a safe, dignified, and clean toileting experience." The Tennessee Department of Transportation is investing \$1 million to install adult changing tables in their safety rest areas and welcome centers. In Arizona, a new law requires publicly funded renovations or new buildings to include an adult changing table in family restrooms.

Addressing gender

Addressing gender at safety rest areas is essential to providing a welcoming environment to the traveling public. Inperson site visits throughout the state found situational examples of existing gender disparities, making people feel unwelcome.

Survey responses included feedback on why individuals do not utilize safety rest areas. At the I-5 southbound Maytown Safety Rest Area, a man standing outside the women's restroom felt compelled to explain that he wasn't a danger to anyone and was waiting for his 8-year-old daughter who was using the bathroom. "We needed to stop, and I certainly am not going to take her into the men's restroom."

A female commercial truck driver indicated that the building was designed with entrances for both men's restrooms on the truck parking lot. She couldn't see the doors to the women's restrooms where she needed to park, reducing her sense of safety.

A transgender person explained that they were uncomfortable using either restroom. It makes other people uncomfortable, making them feel uncomfortable. They never know if anyone will say anything, and it doesn't feel safe. In Washington, state law supports individuals to use the restroom consistent with their gender identity⁴⁰. "For transgender people, deciding between using the men's or women's bathroom can be tough, even harmful. Nearly 70 percent of transgender people, particularly trans women, have undergone verbal harassment in gender-segregated bathrooms while almost 10 percent have reported physical assault."

Timmons Group GIS. Measuring VDOT Safety Rest Area ADA Compliance (arcgis.com)

³⁸ TDOT. TDOT Makes Accessibility Improvements at Tennessee Rest Areas and Welcome Centers. 2022

³⁹ Council on Developmental Disabilities. True Accessibility Means Dignity in Public Restrooms

WAC 162-32-060 | Gender-segregated facilities

⁴¹ Archdaily. Designing around Debate: The Gender-Neutral Bathroom | ArchDaily. 2022

Washington State Gender Laws

WAC 162-32-060 | Gender-segregated facilities

(1) Facility use. All covered entities shall allow individuals the use of gender-segregated facilities, such as restrooms, locker rooms, dressing rooms, and homeless or emergency shelters, that are consistent with that individual's gender expression or gender identity.

In such facilities where undressing in the presence of others occurs, covered entities shall allow access to and use of a facility consistent with that individual's gender expression or gender identity.

- (2) Cannot require use inconsistent with gender expression or gender identity. A covered entity shall not request or require an individual to use a gender-segregated facility that is inconsistent with that individual's gender expression or gender identity, or request or require an individual to use a separate or gender-neutral facility.
- (a) If another person expresses concern or discomfort about a person who uses a facility that is consistent with the person's gender expression or gender identity, the person expressing discomfort should be directed to a separate or gender-neutral facility, if available.
- (b) Any action taken against a person who is using a restroom or other gender-segregated facility, such as removing a person, should be taken due to that person's actions or behavior while in the facility, and must be unrelated to gender expression or gender identity. The same standards of conduct and behavior must be consistently applied to all facility users, regardless of gender expression or gender identity.
- (3) Provision of options encouraged. Whenever feasible, covered entities are encouraged to provide options for privacy, such as single-use gender-neutral bathrooms or private changing areas, that are available to any individual desiring privacy.

[Statutory Authority: RCW 49.60.120(3). WSR 15-24-071, § 162-32-060, filed 11/25/15, effective 12/26/15.]

Community involvement

Free coffee program

Safety rest areas host a free coffee program at designated locations throughout the state. The program promotes safe highways by offering free coffee to reduce drowsy driving. Travelers can learn more about the participating volunteer group and make a voluntary donation for the free coffee service.

The program was created to help combat drowsy driving by offering coffee to weary drivers. Initially, the Washington program required volunteers to provide coffee for 24 hours to ensure coverage during the peak overnight crash timeframe. Due to safety concerns and the changing needs of volunteer groups, the overnight requirement is no longer in place, reducing the safety benefits provided by the program.

The public supports the program and appreciates the smiling faces, the added feeling of safety that additional visible volunteers provide, and the sense of community that the program supports.

FIGURE 34: Washington safety rest areas recreation locations map

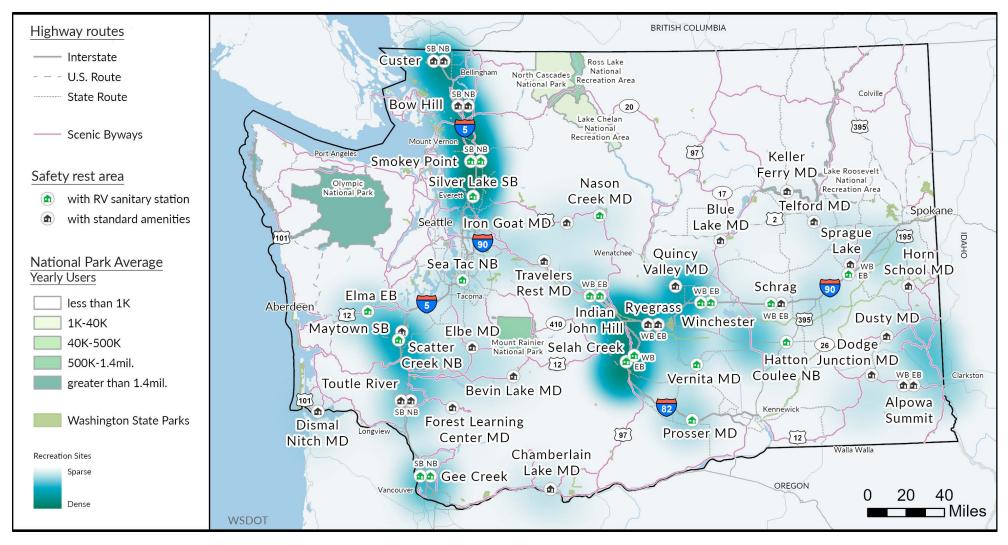




Image depicts Free Coffee Program volunteers

Free coffee program and reduced participation

The program reopened following a COVID-related closure, and the 2022 participation levels were significantly lower than in prior program years.

WSDOT interviewed several free coffee program volunteers who had participated with nonprofit groups prior to the COVID-19 pandemic. They shared several reasons that they were no longer participating, including:

- Volunteer organizations have been unable to recover adequate membership to support the program after the pandemic.
- Concerns about post-pandemic/lockdown contact with larger groups.
- Safety concerns at several safety rest areas.

With its reopening, the coffee program was streamlined so that rules were consistent across the state.⁴² Several members were discouraged when they could no longer offer baked goods as part of the program.

Litter removal

Litter removal had the most interest of recommended volunteer activities in the 2022 safety rest area customer survey.⁴³ Given the interest, evaluating the opportunity for litter pickup may be a natural extension for safety rest areas. The locations are highly visible to the traveling public as people exit their vehicles, and litter can leave a poor impression on traveling visitors. With existing maintenance budgets, litter pickup is a lower priority than bathroom cleaning activities.

In a 2022 study, the state Department of Ecology reported that, with 1,758 pieces of litter per 1,000 square feet, safety rest areas had the most litter per square foot of all public places it surveyed. WSDOT's Adopt-a-Highway and the Department of Ecology's Youth Corps programs partner on cleanup efforts along highways where available and safe to do so, as litter has an impact on the environment, wildlife, economy, communities and road safety.⁴⁴ Volunteer efforts are appreciated, but there are not enough volunteers to cover the existing highway system.

Rest area free coffee program | WSDOT (wa.gov)

⁴³ See Appendix A volunteering opportinites

Washington Department of Ecology. Not littering... Simple As That

A workgroup would need to evaluate the feasibility of a litter-removal program at safety rest areas given state law⁴⁵ and existing WSDOT resources.

Community involvement and peer state findings

Keeping safety rest areas looking beautiful with creative uses of space supportive of their communities provides a connection for many states. Michigan safety rest areas partner with Michigan State University and its Master Gardener Volunteer Projects to design, install, and maintain several annual flowers displays at rest areas. They are on hand during several holiday weekends to educate visitors about gardening.⁴⁶

Source: Michigan State University







The Virginia DOT launched a volunteer-based pollinator habitat program. The program places plants that attract monarch butterflies and other pollinators and provide educational stations that teach visitors about food and pollinator issues. The program reduces mowing costs for its Safety Rest Area Program.⁴⁷ WSDOT piloted a pollinator program at the I-5 northbound Scatter Creek Safety Rest Area. This program provides an opportunity for expansion with community support.

Ohio has recently announced plans to incorporate Storybook Trails into safety rest area locations and enroll children under five in Dolly Parton's Imagination Library to get free books.⁴⁸

Considerations for new community activities with safety rest areas would require clarification on whether new activities would violate RCW 41.06.280, which prohibits the state from replacing state employees.

Community program financial needs

As demonstrated with the free coffee program, WSDOT resources are required to support community programs. The free coffee program has required the involvement of WSDOT employees, and administrative support is needed to help coordinate volunteer groups. In addition, maintenance staff support the volunteers on their assigned days by providing access to facilities, providing location-specific instructions and answering volunteer group questions. This comes at an average of two hours per volunteer group, a trade-off consideration as it reduces activities that can be supported in other areas.

In addition, the financial implications for activities that community programs require should also be considered. Many free coffee kiosks were built in the late 1980s and are declining; considerations for maintenance and the long-term capital improvements of these buildings will be needed.

To support additional or new community programs, the program recommends the following:

See Appendix B State Laws RCW 41.06.38

⁴⁶ Michigan State University. Extension Master Gardner Projects- Rest Stop Beautification

National Geographic. Are Highway Rest Stops Pollinators' Last Hope? 2015

⁴⁸ ODOT. Governor DeWine Unveils Re-Imagined Preble County Welcome Center and Unveils Ohio Rest Area Plan. 2023

- Creating statewide policies and guidance for community activities within safety rest areas .
- Developing an efficient, simple volunteer intake process that removes barriers to participation and promotes volunteer and community activities.
- Assessing and updating signage within safety rest areas to ensure that spaces are welcoming to all users.

Tourism

Tourism is vital to the economy of Washington, and safety rest areas support economic growth by providing locations for travelers to learn about local attractions and destinations. However, tourism-related materials at safety rest areas have decreased due to a lack of state funding.

- Tourism is the fourth largest industry in Washington, employing 182,000 workers and generating \$21.4 billion in annual spending.⁴⁹
- Two-thirds of Washington travelers are state residents who enjoy Washington's recreation and activities. Washington has 14 national recreation areas and parks and 124 state parks.
- Every safety rest area in the state is within 50 miles of a state park; some safety rest areas have as many as 72 locations within a 50-mile radius.
- 29 safety rest areas are within 50 miles of a national park, and six safety rest areas are within 50 miles of a scenic byway.⁵⁰
- In 2021, Washington national parks hosted 8.2 million park visitors.51 Washington state parks hosted 40 million users.
- Commercial advertising has been provided at many safety rest areas since 1992.⁵²

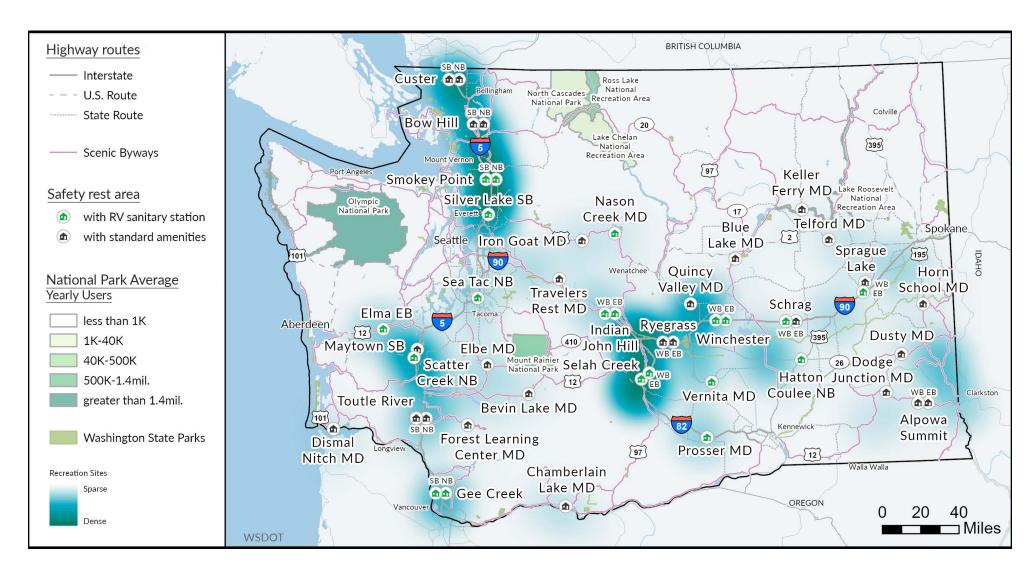
⁴⁹ Washington Department of Commerce- Tourism. Tourism Marketing Authority (wa.gov)

⁵⁰ See Figure 32 | Washington Safety Rest Areas recreation locations map

National Park Service Visitor Spending Effects - Economic Contributions of National Park Visitor Spending - Social Science (U.S. National Park Service) (nps.gov)

⁵² See Appendix B StoreyCo Inc.

FIGURE 35: Washington safety rest areas recreation locations map



Welcome centers

Travel information centers, visitor centers, and regional welcome centers are part of many states' safety rest area programs. They offer expanded customer service and are staffed to support increased tourism revenue coming through the state.

Texas highlights its geography by providing unique rest areas, which are themed with the physical and historical significance of the surrounding areas. Maryland's welcome centers are non-interstate facilities. They provide travelers with the benefits of safety rest areas, extending vending options, playgrounds, traveler information, and community and meeting spaces. They are generally located near state lines. Two welcome center facilities generated over \$40 million in revenue from sales in 2007.⁵³

Oregon raises funding for tourism, including welcome centers, through a state lodging tax.⁵⁴ Oregon's tourism research indicates that travelers who visit welcome centers spend \$1,200 more on average during their Oregon vacation. One of the newest welcome centers was built in partnership between the Oregon Department of Transportation and Travel Southern Oregon and showcases local businesses and artisans.⁵⁵



Source: Asheland Oregon Welcome Center. Travel Oregon 56

Safety rest areas at borders provide basic rest area services but sometimes lack the experiential opportunities that welcome centers can provide. The state Department of Commerce supports tourism in Washington by providing a website and tools that direct tourists to the locations many safety rest area travelers are headed toward. There are opportunities for operational changes at gateway locations to the state that may serve a great purpose in supporting tourism.⁵⁷ Entry points are important first impressions to tourists visiting Washington.

Florida Department of Transportation. Statewide Rest Area Long Range Plan 2009

State of Oregon. <u>Transient Lodging Tax</u>

⁵⁵ Travel Oregon. Travel Oregon Celebrates Brand-New State Welcome Center in Ashland - Travel Oregon

⁵⁶ Ibid

⁵⁷ Safety rest area locations include Custer SB, Gee Creek NB, SeaTac NB

Recreational vehicle users

RV customer needs

A comprehensive evaluation including work sessions with RV stakeholders will need to be conducted separately to determine the most customer-focused, financially sustainable path forward for the RV sanitary program.

The 2022 safety rest area customer survey ⁵⁸ provides analysis of RV user needs and indicates opportunities and challenges with service levels today. Like most of the Safety Rest Area Program, the assets are aging and need improvements, and additional planning work will need to be completed to determine the best path forward in supporting services for RV users.



Image depicts RV sanitary station

RV sanitary dumps

The 47 safety rest areas in Washington include 20 RV sanitary dump stations. Recreational use is rising: Department of Licensing data indicates a 12.3 percent increase in total RV (camper, motorhome, and travel trailers registrations since 2016. RV sanitary disposal systems benefit the public by providing a location for RV users to dump their waste safely.

RV sanitary dump stations were initiated in 1980 with the support of RV groups. The legislation allowed for eight RV sanitary disposal systems at the following locations:

- I-5 NB/SB Gee Creek
- I-5 NB Sea-Tac
- I-5 SB Silver Lake
- I-90 EB/WB Winchester
- I-90 EB Sprague Lake
- I-82 SB Selah Creek

⁵⁸ See Appendix A RV Users

Since 1980, 12 different additional RV sanitary disposal systems have opened at the following safety rest area locations:

- SR-8 EB Elma
- I-5 NB/SB Smokey Point
- SR-26 MD Hatton Coulee
- I-90 EB/WB Indian John Hill
- US-2 MD Nason Creek
- I-82 MD Prosser
- I-5 NB Scatter Creek
- I-90 WB Schrag
- I-82 EB Selah Creek
- SR-24 MD Vernita

FIGURE 36: Washington safety rest areas RV sanitary dump stations

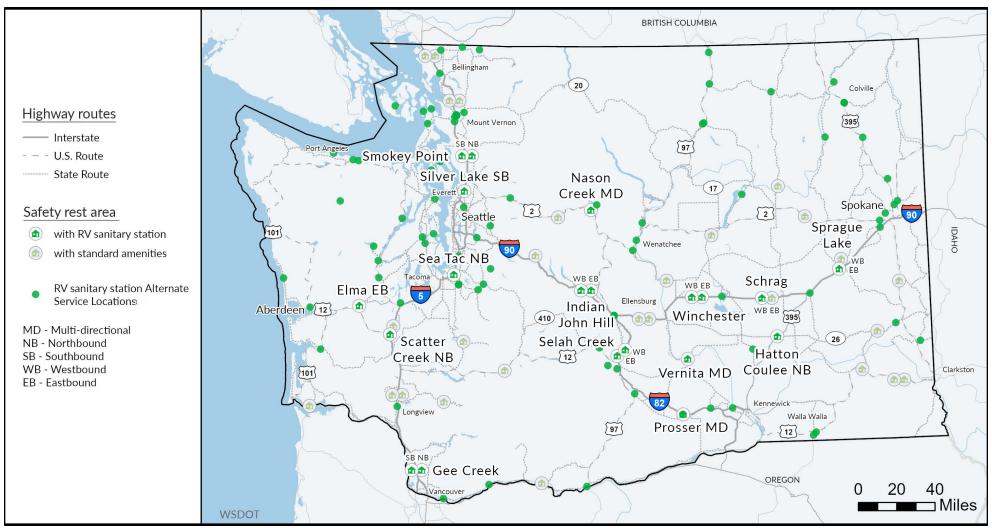


Figure depicts safety rest areas and alternate service locations for RV sanitary dump stations. WSDOT safety rest areas include 20 RV sanitary stations within the facilities. All locations have alternative service options located within 4-38 miles from each location.

Washington code specific to RV sanitary disposal stations

Washington has several codes pertaining to RV sanitary disposal stations. The table below summarizes the Washington code related to RV sanitary disposal station usage and locations, along with RV funding information.

	Washington RV sanitary disposal stations code
	Washington Code RCW 47.38.050 Roadside safety rest areas- recreational vehicle sanitary disposal systems
<u>RCW</u> <u>47.38.050</u>	Washington Code RCW 47.38.050 Roadside safety rest areas- recreational vehicle sanitary disposal systems RCW 47.38.050 Recreational vehicle sanitary disposal systems require that the department "shall construct and maintain recreational vehicle sanitary disposal systems in the following safety rest areas lying along highways which are a part of the interstate highway system": (1) I-5 northbound and southbound Gee Creek Safety Rest Area (2) I-5 northbound SeaTac Safety Rest Area (3) I-5 southbound Silver Lake Safety Rest Area (4) I-90 eastbound and westbound Winchester Wasteway Safety Rest Area (5) I-90 Sprague Safety Rest Area (6) SR-28 multidirectional Selah Creek Safety Rest Area (7) I-90 eastbound and westbound Indian John Hill Safety Rest Area (8) I-5 northbound and southbound Smokey Point Safety Rest Area (9) I-90 westbound Schrag Safety Rest Area Washington's existing code outlines 12 locations.
RCW 46.68.170	Washington Code RCW 46.68.170 Motor Vehicle – RV Account RCW 46.68.170 established the RV fund account allowing funds to be used "by the department of transportation for the construction, maintenance, and operation of recreational vehicle sanitary disposal systems at safety rest areas in accordance with the department's highway system plan." The code allowed for funding to be used for construction, maintenance, and operations.
RCW_ 46.17.375	Washington Code RCW 46.17.375 Motor Vehicle – Vehicle Fees – Recreational vehicle sanitary disposal fee. RCW 46.17.375 required a \$3.00 fee when registering a recreational vehicle. A recreational vehicle is defined as "a camper, motor home, or travel trailer." Fee increase: The fee was last increased in 1996 from \$1 to \$3.
RCW 47.01.460	Washington Code RCW 47.01.460 Roadside safety rest areas- Adjustments to recreational vehicle fees outlines when the fee can be adjusted. RCW 47.01.460 states that WSDOT may increase the fee "by a percentage that exceeds the fiscal growth factor. After consultation with citizen representatives of the recreational vehicle user community, the department of transportation may implement RV account fee adjustments no more than once every four years. RV account fee adjustments must be preceded by an evaluation of the following factors: (a) Maintenance of a self-supporting program; (b) Levels of service at existing recreational vehicle sanitary disposal facilities; (c) Identified needs for improved recreational vehicle service at safety rest areas statewide. (d) Sewage treatment costs; and (e) Inflation. (2) If the department of transportation chooses to adjust the RV account fee, it shall notify the department of licensing six months before implementation of the fee increase. Adjustments in the RV account fee must be in increments of no more than fifty cents per biennium.

	Washington RV sanitary disposal stations code
WAC 468-32- 010	Washington Administrative Code WAC 468-32-010 Rest Area Rules WAC 468-32-010 outlines use of the RV sanitary stations and states, "Sanitary disposal systems are for dumping sanitary wastes only from recreational vehicles. Commercial vehicles are prohibited from using the sanitary disposal systems."
Definitions	Travel trailer. RCW 46.04.623 Camper RCW 46.04.085 Motor Home RCW 46.04.305

RV sanitary disposal concerns

- 1. WSDOT has experienced problems with onsite septic systems due to extreme loading. RV waste has at least 10 and up to 20 times⁵⁹ the waste strength of typical domestic waste.
 - Some municipal treatment plants have refused to allow a service connection if an RV dump is onsite. Some
 will only allow a hookup with a pretreatment tank⁶⁰ before connecting to the sewer main. This is expensive,
 as RV waste decomposes slowly and requires frequent tank pumping and disposal.
- 2. Highly corrosive gasses are generated in septic tanks and pressure sewer mains serving an RV dump tank. The high strength of RV waste produces hazardous and corrosive H2S gas, which can significantly shorten the life of any concrete or steel component.
- 3. Illegal use of RV dumps by commercial vehicles. 61
 - With an RV dump unsupervised and available 24/7, illicit use is a problem. WSDOT has experienced waste dumping by buses, carpet cleaners, and even septic tank pumpers.
 - WSDOT has also witnessed tankers pull up and load up to 5,000 gallons of water from the potable water filler.
- 4. Washington RV sanitary disposal systems are not operated by employees, creating a risk for illegal dumping activities.
 - Items that have gone into the RV sanitary dump include clothing, diapers, sanitary napkins, drug paraphernalia, rubber gloves, and trash.
- 5. Formalized operational training programs must be revised to support onsite maintenance operations.
- 6. RV sanitary disposal systems are often vandalized with hoses cut, signs run over, and other damage because of commercial vehicles.⁶²

⁵⁹ WA Parks and Recreation. Comprehensive RV Waste Treatment Facility Assessment. 1999

⁶⁰ A pretreatment tank is a septic tank.

⁶¹ See Figure B-8: Illegal dumping activities at RV sanitary disposal systems


⁶² Commercial vehicles drive through the RV Sanitary Stations overweight and with wide-loads creating damages.

Safety rest area design manual - RV sanitary disposal facilities

It is WSDOT's existing policy for construction only to consider locations at sites served by municipal sewage disposal systems.⁶³

Construct RV sanitary disposal facilities (dump stations) only at sites served by municipal sewage disposal systems or at locations operated by sewage lagoons with adequate capacity. Onsite septic systems with drain fields are not an option for RV dump stations because of sewage volume, technical/maintenance requirements, and costs.

FIGURE 37: Illegal dumping activities at RV sanitary disposal systems





Images depict commercial company dumping waste and an individual filling a 150gal water jug in the back of their vehicle with water from the RV Sanitary Disposal System.

RV sanitary disposal financial data

A \$3 annual registration fee funds RV sanitary disposal stations. The fee was last increased in 1996 from \$1 to \$3.

RV sanitary disposal funding from the RV account is not currently supporting ongoing RV sanitary disposal maintenance costs. The Safety Rest Area Program has subsidized costs for the operations of the RV dump stations. The RV account is currently used on capital projects but not on charges related to water, sewer, trash collection, or minor repairs, affecting the available funding for maintenance for other safety rest area activities. This has led to the growth of additional locations without available funding to support long-term operational costs and total program impacts.

It is challenging to determine the ongoing maintenance and operations costs associated with an RV sanitary disposal system because those systems are connected to the sewer of the safety rest area. The water used at safety rest areas is needed to mix with the solids of the disposal station so that the waste with be accepted by municipalities. To ensure that the limited budget is not subsidizing RV services, an effort must be made to estimate the total count.

Customer feedback from the safety rest area survey indicated that 15 percent of RV users who use the safety rest

WSDOT Safety Rest Areas 1710.05(13) Recreational Vehicle Sanitary Disposal Facilities

area and pay the registration fee do not use RV sanitary disposal stations. In the 2022 customer survey, WSDOT received feedback from users who do not want to pay for a service they do not utilize. Their recommendations included eliminating the annual fee and changing the program to a usage-based fee. This type of program update would be a significant change.

Alternative RV sanitary disposal locations

Nationally, dump stations charge \$10-\$25 per use.⁶⁴ For Washington's 20 RV Sanitary disposal station, all locations have an alternative location within 38 miles that range from free to \$10 per use.

Safety rest area	Alternative location	Miles from safety rest area	Cost of RV dump
Elma SRA EB	Elma RV Park	4.1	\$5.00
Gee Creek SRA NB	Paradise Point State Park	6.6	\$5.00
Gee Creek SRA SB	Paradise Point State Park	8.5	\$5.00
Hatton Coulee SRA MD	Coyote Run RV Park	12.6	\$7.00
Indian John Hill SRA EB	Ellensburg Wastewater Plant	21.0	free
Indian John Hill SRA WB	Lake Easton State Park	20.9	\$5.00
Nason Creek SRA MD	Lake Wenatchee State Park	8.3	\$5.00
Prosser SRA MD	Columbia Point Marina Park	29.7	free
Scatter Creek SRA NB	Millersylvania State Park	7.6	\$5.00
Schrag SRA WB	Conoco - Moses Lake	19.2	\$5.00
Sea Tac SRA NB	Sumner Wastewater Treatment Plant	13.0	free
Selah Creek SRA EB	Aubrey's RV Center	11.5	free
Selah Creek SRA WB	Ellensburg Wastewater Plant	24.6	free
Silver Lake SRA SB	Evergreen RV Supply	13.3	\$3.00
Smokey Point SRA NB	Mount Vernon Lions Club	20.1	\$3.00
Smokey Point SRA SB	Mount Vernon Lions Club	22.6	\$3.00
Sprague SRA EB	Love's Travel Stop 221 -Ritzville	20.0	\$10.00
Vernita SRA MD	Columbia Point Marina Park	38.2	free
Winchester SRA EB Conoco - Moses Lake		18.6	\$5.00

Question: How Much Does It Cost To Dump RV Waste? https://bikehike.org

VALUE-ADDED SERVICES

Federal restrictions on commercial use of the right of way limit the opportunities for value-added services or commercialization in Washington safety rest areas.

Joint development of services at existing state-owned facilities is only allowed in state-owned and -funded safety rest areas. Currently there are seven state-owned and -funded safety rest areas exempt from federal regulation on commercialization, most of which are not located in remote areas that would not be appealing to developers.

Table 4 - Washington safety rest areas exempt from federal commercialization laws

Safety rest area	Reason		
Blue Lake	Location is remote and does not have the market for privatization.		
Dismal Nitch	Location is remote and does not have the market for privatization.		
Forest Learning Center ⁶⁵	Location is remote, seasonal and is operated through a partnership ⁶⁶ with Weyerhaeuser. They provide a free exhibit to the public, a giftshop, and a playground.		
Keller Ferry	Location is remote and does not have the market for privatization.		
Prosser	Prosser has services in an adjoining parking lot including a Travel Plaza, Starbucks, McDonalds, and others.		
Traveler's Rest	Traveler's Rest shares a building with a coffee/deli business, Red Mountain Coffee. WSDOT maintains the public restrooms.		
Vernita	Location is remote and does not have the market for privatization.		

Public-private partnerships

An example of a public-private partnership on privately controlled land could involve WSDOT leasing land to a private partner. The private partner might benefit by being given support for the maintenance of the facility, such as an annual maintenance fee. Aside from a few existing locations⁶⁷ outlined above, existing federal law does not allow the privatization of safety rest areas. What is the opportunity for private-party partnerships? Safety rest areas require ongoing maintenance, and as WSDOT's sustainability of ongoing services outlines, there is limited funding for supporting rebuilding and expanding services. A private-party partnership offers the funding necessary to support locations with limited tax base support. In 2017, The New Hampshire Department of Transportation opened a welcome center through a private-party partnership. The 35-year lease was projected to bring in 4 million annual visitors and \$38 million in revenue over term of the lease.⁶⁸

⁶⁵ Weyerhaeuser Forest Learning Center

WSDOT provides a contractor for restroom cleaning.

⁶⁷ Table 4 - Washington safety rest areas alternate RV sanitary stations map

The Bond Buyer. New Hampshire transforms highway rest stops to revenue. Aug 11, 2017

To provide the value-added services and amenities in existing locations, federal legislation would need to be passed to change laws about selling commercial goods in Federal Code 23 CFR 752.5 and then be aligned with state code. WSDOT needs the statutory authority to commercialize existing safety rest areas. To make changes for private-party partnerships at existing safety rest areas, Washington would need to seek amendments to the existing law.

There have been many attempts in the past decade to overturn the federal ban on commercialization at safety rest areas, and every attempt has failed. There is intense lobbying pressure on the issue by the National Association of Truck Stop Operators. The group has blocked attempts because of the belief that any effort would "represent government intrusion into the private sector"⁶⁹ and impact businesses operating along the country's interstate system.

There has been renewed interest in changing these laws because of the need for electric-vehicle charging stations and concerns with funding to keep safety rest areas open. To support making changes in the existing laws, Washington could partner with California or Oregon to work to seek changes to federal rules. In addition to legal changes, additional stakeholder considerations include employment opportunities for blind individuals, environmental concerns, local business concerns, and parking constraints within existing locations.

A secondary option is a public-private partnership with commercial services at new locations outside the highway right of way. The safety rest area customer survey indicated that most users prefer the convenience of safety rest areas because it is on the highway. This option might be supported in a few scenarios:

- 1. A new location that replaces a current safety rest area in a location that has limited alternative service alternatives.
- 2. A new location that replaces an existing location with the advantages of additional truck parking and RV sanitary services.

Public-private partnerships near single point access

Single-point rest areas located at an interchange support an opportunity for supplemental services provided by commercial businesses adjacent to the safety rest area. Opportunities to supplement services could include shared access from the street to the safety rest area and businesses; shared parking; additional service locations; added security at the safety rest area as a result of the adjacent commercial business; lower maintenance costs as a result of travelers using similar facilities at the retail business; and shared uses between the two properties, such as access to food from the commercial business and picnic areas from the safety rest areas.

Grants

Grants are financial awards that support ideas and projects to provide public services and stimulate the economy. Grants would not cover the costs of building a new safety rest area but might support educational, historical, sustainability, social, or other programs within an safety rest area. Some examples of grants the Safety Rest Area Program might support include recreation, conservation, or similar activities that add to the overall customer experience at safety rest areas. Ohio safety rest areas have partnered with the Ohio Department of Natural Resources and the Dolly Parton Imagination Library of Ohio to build Storybook Trails⁷⁰ at new safety rest areas in the state. The trails are approximately a half-mile long with 16 child-height panels featuring pages of a children's book and an activity to accompany the text. They also feature A Little Free Library on each site. ⁷¹

⁶⁹ Coalition Speaks Out Against Rest Stop Commercialization. 2/14/2012. Convenience Store News

The Tribune Chronicle. ODNR grants combine love of reading, outdoors. 2023

⁷¹ The Highland County Press. Governor DeWine unveils reimagined Preble County Welcome Center, Ohio rest area plan. 2023







Ohio safety rest areas include Storybook Trails supported through grant funding. Images provided by the Ohio Department of Transportation.

FEDERAL INTERSTATE OASIS PROGRAM

The Federal Interstate Oasis program was created to address safety concerns because of limited opportunities for road users to stop and rest and insufficient truck parking. This provides highway signing for private firms within 3 miles of urban locations and up to 15 miles off the interstate in rural areas. Partners provide services like travel plazas and are responsible for the maintenance of their locations. The program benefits travelers with value-added services and reduces the financial burden of maintaining public rest areas.

The partnership allows states to partner to provide basic safety rest area services in exchange for highway signing with the Interstate Oasis designation.

By designating and signing commercial operations that meet the minimum eligibility criteria for an Interstate Oasis, the state may expand guaranteed free parking and restroom services to augment the services available at existing safety rest areas without having to construct and maintain expensive new facilities.

The Interstate Oasis Program is focused on interstates and does not cover state routes. If there was an opportunity, a separate state route program would need to be established with specific state criteria.

Interstate Oasis program

Federal Highway Administration Interstate Oasis Program SAFETEA-LU Section:1310

Safe Accountable Flexible Efficient Transportation Equity Act: A Legacy for Users (SAFETEA-LU) in 2005⁷²

To be eligible for designation, the facility must, at a minimum:

- Offer products and services to the public.
- Provide 24-hour access to a restroom.
- Have parking for heavy trucks and automobiles.

Federal Register: Interstate Oasis Program⁷³

The Federal Highway Administration describes the purpose of the Interstate Oasis Program as being:

"To enhance safety and convenience for Interstate highway users by allowing States, in accordance with this policy, to designate and provide signing to certain facilities off the freeway that will provide increased opportunities for stopping to rest, using restroom facilities, and obtaining basic services. A facility near an Interstate highway but not within the Interstate right-of-way, designated by a State after meeting the eligibility criteria of this policy that provides products and services to the public, 24-hour access to public restrooms, and parking for automobiles and heavy trucks."

The Federal Highway Administration (FHWA) requires 7 criteria to be considered an Interstate Oasis Program.

- 1. Distance from Interchange.
 - No more than 3 miles from an interchange or up to 15 for rural locations.
- 2. Access from the Route
 - Accessible from a route that can safely accommodate all vehicles that would be traveling to the facility.
- 3. Physical Geometry of the Site Layout
 - Engineering of the site shall accommodate movement and safety on the site for all vehicle types.
- 4. Rest Rooms
 - Available to the public at all times and include drinking water.
- 5. Parking
 - Parking spaces available to the public for cars and commercial trucks, well-lit for up to 10 hours of parking. Parking amounts follow demand formulas in AASHTO's "Guide for Development of Rest Areas on Major Arterials and Freeways."
- 6. Products and Services Provided
 - Products and services that must be available to the public include public phones, food, and fuel.
- **7.** Security and Staffing
 - Staffed by at least one person 24 hrs per day, 365 days a year

⁷² Federal Highway Administration. Fact Sheet on Provisions- Interstate Oasis Program. 2005

Federal Highway Administration. Federal Register-Interstate Oasis Program. 2006

Washington State Department of Services for the Blind and vending at safety rest areas

Vending services are offered at many safety rest areas across the state through a vending contract with the Department of Services for the Blind. The Department of Services for the Blind⁷⁴ is given priority for vending through The Randolph-Sheppard Act- Chapter 6A of Title 20 of the US Code. WSDOT safety rest areas do not currently receive any money from vending machines at safety rest areas.

The program, enacted into law in 1936,⁷⁵ provides blind persons with enhanced opportunities for employment. The program includes state, county, and municipal cafeterias, snack bars, and vending machines. Revenue is currently generated by vending contract, which is deposited into the Right of Way Revolving Fund (Account 880).

Since COVID-19, vendors have been operating at a limited capacity because of a smaller customer base and are interested in exploring new ideas for increasing sales within safety rest areas. An analysis of locations with vending services revealed gaps in services for various reasons, including a lack of security at sites to ensure a profitable opportunity or a lack of approved vending partners available to cover specific safety rest area locations.

Advertising and sponsorship

Rest area sponsorship is a partnership where a private partner funds the services at rest areas in exchange for advertising rights within the rest area. This advertising would be limited to a single, free-standing sign approaching the rest area exit and limited to locations within the rest area building(s). In addition, Federal Code 23 CFR 752.7 requires that advertising is limited to matters relating to and of interest to the traveling public.

One example of rest area sponsorship can be found with the Virginia Department of Transportation, which offers sponsorship to "gain exposure to millions of people traveling in Virginia each year through valuable signage." In addition, they offer an auction 76 format for each location.

StoreyCo, Inc advertising





Image depicts StoryCo traveler information advertising at WSDOT safety rest areas.

Department Services for the Blind. https://dsb.wa.gov/

⁷⁵ Rehabilitation Services Administration. Randolph Sheppard Vending Facility Program. https://rsa.ed.gov/program/rand-shep

⁷⁶ Sponsorships - Business | Virginia Department of Transportation

WSDOT safety rest areas have held a commercial advertising contract with StoreyCo since 2007 for 38 travel information kiosks in Washington. The locations provide public information on one side of the kiosk and advertising information on the other side of the display.

Federal and state laws - safety rest area vending and advertising

Federal and state laws -safety rest area vending and advertising

RCW 74.18.220 Business enterprises program—Vending facilities in public buildings.

- (1) The department is authorized to license blind persons to operate vending facilities and machines on federal property and public buildings.
- (2) The state, political subdivisions thereof, and agencies of the state, or political subdivisions thereof shall give priority to licensees in the operation of vending facilities and vending machines in public buildings.

The Randolph-Sheppard Act Chapter 6A of Title 20 of The US Code

107 (a) Authorization

For the purposes of providing blind persons with remunerative employment, enlarging the economic opportunities of the blind, and stimulating the blind to greater efforts in striving to make themselves self-supporting, blind persons licensed under the provisions of this chapter shall be authorized to operate vending facilities on any Federal property.

107 (b) Duty of State licensing agencies to Prefer blind

Duty of State licensing agencies to prefer blind The State licensing agency shall, in issuing each such license for the operation of a vending facility, give preference to blind persons who are in need of employment. Each such license shall be issued for an indefinite period but may be terminated by the State licensing agency if it is satisfied that the facility is not being operated in accordance with the rules and regulations prescribed by such licensing agency. Such licenses shall be issued only to applicants who are blind within the meaning of section 107e of this title.

RCW 47.12.125 Lease of unused highway land or air space—Disposition of proceeds.

All moneys paid to the state of Washington under any of the provisions of RCW 47.12.120 shall be deposited in the department's advance right-of-way revolving fund, except moneys that are subject to federal aid reimbursement and moneys received from rental of capital facilities properties, which shall be deposited in the motor vehicle fund. However, moneys paid under RCW 47.12.120(5) shall be deposited into the motor vehicle fund to be used solely within the corridors described in RCW 47.12.380(2)(b).

All moneys paid to the state of Washington under any of the provisions of RCW <u>47.12.120</u> shall be deposited in the department's advance right-of-way revolving fund, except moneys that are subject to federal aid reimbursement and moneys received from rental of capital facilities properties, which shall be deposited in the motor vehicle fund. However, moneys paid under RCW <u>47.12.120(5)</u> shall be deposited into the motor vehicle fund to be used solely within the corridors described in RCW <u>47.12.380(2)(b)</u>.

[2022 c 59 § 3; 1999 c 94 § 15; 1991 c 291 § 3; 1961 c 13 § 47.12.125. Prior: 1949 c 162 § 2; Rem. Supp. 1949 § 6400-123.]

NOTES: Legislative finding-Effective dates-1999 c 94: See notes following RCW 43.84.092.

Federal and state laws -safety rest area vending and advertising

RCW 47.12.120 Lease of unused highway land or air space.

The department may rent or lease any lands, improvements, or air space above or below any lands that are held for highway purposes but are not presently needed. The rental or lease:

- (1) Must be upon such terms and conditions as the department may determine;
- (2) Is subject to the provisions and requirements of zoning ordinances of political subdivisions of government;
- (3) Includes lands used or to be used for both limited access and conventional highways that otherwise meet the requirements of this section;
- (4) In the case of bus shelters provided by a local transit authority that include commercial advertising, may charge the transit authority only for commercial space; and
- 5) In the case of the project for community purposes established in RCW <u>47.12.380</u>, must be consistent with the provisions of that section.

[2022 c 59 § 1; 2003 c 198 § 2; 1977 ex.s. c 151 § 50; 1969 c 91 § 1; 1961 c 13 § 47.12.120. Prior: 1949 c 162 § 1; Rem. Supp. 1949 § 6400-122.]

US Code Part 750 - Highway Beautification

Subpart A - National Standards for Regulation by States of Outdoor Advertising Adjacent to the Interstate System Under the 1958 Bonus Program

RCW 47.38.040 Information centers.

In order to provide information in the specific interest of the traveling public, the department may establish information centers at safety rest areas and permit maps, informational directories, and advertising pamphlets to be made available there for the purpose of informing the public of places of interest within the state and providing such other information as the department deems desirable.

[1984 c 7 § 206; 1967 ex.s. c 145 § 32.]

Electric vehicles

Two Washington safety rest areas—I-5 southbound Gee Creek and I-5 southbound Custer—have pilot level 2 electric vehicle chargers.

Electric vehicle chargers were commonly requested during the 2022 safety rest area public survey.⁷⁷ safety rest areas offer locations that may be important to EV drivers based on the limited opportunities for alternative charging service locations nearby. Current federal and state laws make the long-term ongoing maintenance and electricity costs unsustainable with private partnerships. Unfortunately, federal regulations prohibiting commercial activities in the right of way also preclude the installation of EV charging stations that require payment.

EV charging stations come with additional associated maintenance and costs. According to a recent study in the Bay Area, more than 27 percent of associated charging stations were non-operable. In addition, the electrical service and maintenance costs would need to be passed on to the consumer. Caltrans added EV charging to a few safety rest areas in 2016. Using calculations from the California Energy Commission, Caltrans estimated that maintenance and operation of the stations would cost up to \$370,000 a year.

Any additions to the Safety Rest Area Program must be financially sustainable, and EV charging stations cannot currently be funded without changes to current federal laws. There are no plans to add EV charging stations in any safety rest area locations. If federal laws were to change, the program would reevaluate support for expanding EV charging. More information is available online about the Green Highway Initiative⁷⁸ and the Washington State Plan for Electric Vehicle Infrastructure Deployment.⁷⁹

⁷⁷ See Appendix A Survey Response

⁷⁸ West Coast Green Highway

WSDOT. Washington State Plan for Electric Vehicle Infrastructure Deployment. 2022

COMMERCIAL TRUCKS

2021 Washington state truck parking workshop⁸⁰

At the 2021 workshop, the group explored ways to find solutions and opportunities for truck parking in Washington. Some of the topics the group discussed specific to safety rest areas:

- Expanding capacity is challenging due to resource limitations, design requirements, lack of data, and the lack of a "shovel-ready" project list. Most locations are decades-old, and budgets are strained for maintenance and cleaning needs.
- There are opportunities for low-cost solutions to expand rest area capacity. Following the workshop, WSDOT
 confirmed that it had considered safety rest area parking solutions, and that some parking lots were restriped in
 previous years to increase parking capacity.
- Competition between trucks and RVs for parking at safety rest areas has become a concern for commercial trucks. The work group request that a determination should be reached as to whether RVs can instead park in a designated portion of traditional car parking areas.

2021 Washington State Joint Transportation Commission

A 2021 Washington State Joint Transportation Commission study and survey affirmed previous findings that truck parking for 10-hour breaks and logistical staging areas were needed. In 2019, Washington changed rest area parking rules to allow commercial vehicles to park up to 11 hours to meet break requirements. Participants also identified a lack of available parking near urban areas, at passes, and at borders.⁸¹ In the survey, participants rated the idea of expanding safety rest areas very highly, with "expanding truck parking at rest areas" deemed the most popular strategy among those who responded.

The study suggested building trucking facilities on or near I-5 and building truck parking spaces along I-90. Challenges with some of these strategies include costs, environmental clearances, design and construction. The study didn't consider significant water and wastewater challenges of safety rest area locations. The I-90 recommendation included expansion recommendations for the I-90 eastbound Indian John Hill site. This location includes an 18-acre site and 6.5 acres of stormwater treatment ponds that serve both the eastbound and westbound locations. It is not an ideal candidate for major expansion given the existing wastewater systems at the location and limitations on water rights.

2022 Washington truck parking assessment 82

According to the 2022 Washington truck parking assessment, "locations that experience the highest concentrations of truck parking are located at safety rest areas along the interstate."

The analysis of undesignated truck parking for this assessment found that undesignated truck parking in Washington state is highest in urban areas and along key corridors, notably in the Puget Sound region; along I-5, I-90, and I-82; and near state borders. The analysis of undesignated parking indicates where unmet truck parking demand exists.

Undesignated truck parking clusters occur in urban areas and key corridors. The assessment also noted other undesignated truck parking clusters not located near other clusters. Undesignated clusters provide data indicating where there may not be enough truck parking to support the number of commercial trucks traveling through the area.

⁸⁰ 2021 Washington State Truck Parking Workshop. WSDOT. June 2021

Action Plan Supplement (wa.gov)

²⁰²² WSDOT Freight System Plan- Appendix H: Washington Truck Parking Assessment. 2022

Safety rest areas with undesignated truck parking at or near their location include I-90 eastbound and westbound Indian John Hill, I-5 northbound SeaTac, I-5 northbound and southboud Gee Creek, I-5 northbound Scatter Creek, I-5 southbound Maytown, I-90 eastbound and westbound Sprague Lake, SR-28 multidirectional Quincy Valley, I-5 northbound and southbound Toutle River, I-5 southbound Silver Lake, I-5 northbound and southbound Smokey Point, I-90 eastbound and westbound Ryegrass and I-90 eastbound and westbound Schrag.

High concentrations of undesignated parking near safety rest areas						
Urban areas	Key corridors	Other locations				
Seattle/Tacoma/EverettTri-CitiesSpokaneYakima/Selah/Union Gap	 I-5 between Olympia and the Washington/Oregon border I-90 between North Bend and Ellensburg I-90 between Ellensburg and Spokane I-82 between Tri-Cities and the Washington/Oregon border 	 Near safety rest areas including: I-5 NB Smokey Point I-5 SB Smokey Point I-5 SB Silver Lake SR-28 MD Quincy Valley 				



Image depicts Indian John Truck Parking.

Safety rest area location analysis

The safety rest area location analysis evaluated previous reporting and data from the 2021 Washington State Joint Transportation Commission recommendations, the 2021 Washington State Truck Parking Workshop⁸³, the 2022 Washington Truck Parking Assessment⁸⁴, the 2022 WSDOT Freight Plan⁸⁵, and the 2022 Safety Rest Area Customer Survey⁸⁶ to analyze existing Washington state safety rest areas for truck parking opportunities.

This analysis focused on the existing 532 truck parking spaces at safety rest area locations statewide because limited capital funding would be focused on existing assets before an expansion of the Safety Rest Area Program could be considered.

⁸³ 2021 Washington State Truck Parking Workshop. WSDOT. June 2021

^{84 2022} WSDOT Freight System Plan- Appendix H: Washington Truck Parking Assessment. 2022

²⁰²² WSDOT Freight System Plan. 2022

⁸⁶ See Appendix A Key findings

FIGURE 38: Washington safety rest area truck parking map

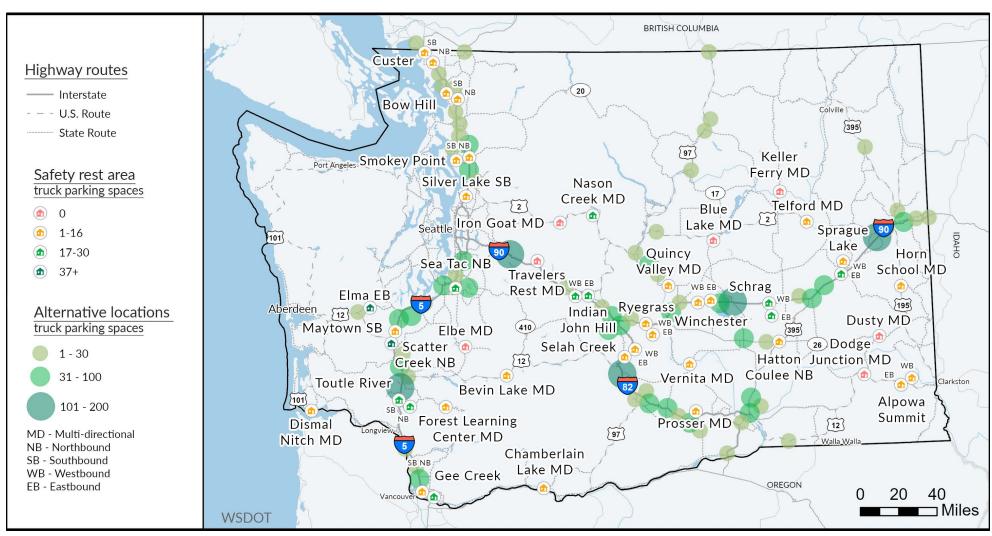


Figure illustrating safety rest areas and alternative service location truck parking spaces by location.

The analysis includes truck parking opportunities at safety rest area locations that could have the greatest effect on the commercial truck driving community and an initial assessment of which locations might support truck parking changes. The results of this analysis can be used to evaluate expanding truck parking opportunities at safety rest areas and adjacent property, along with alternative truck parking near each location. Based on regional interviews, truck parking expansion have been assessed and completed in the last ten years to expand opportunities where possible.

WSDOT evaluated safety rest areas based on truck freight economic corridor designation.⁸⁷ High-volume freight corridors carrying at least four million gross truck tons annually were deemed corridors of interest. Alternate freight routes used less frequently were considered to a lesser degree. The primary purpose was to eliminate the consideration of safety rest area locations with limited service to the truck community.

Sites were prioritized based on undesignated parking using the 2022 truck parking study.⁸⁸ This data helped to prioritize locations based on truck parking needs.

The third evaluation factor was existing water rights. Facilities were eliminated from consideration based on existing water rights and the wastewater needs to support each facility. Several existing safety rest areas do not have the water rights or space to support expansion.

The analysis identified Smokey Point NB/SB, Silver Lake SB, Sea-Tac NB, and Gee Creek NB/SB as high-potential options for truck parking expansion opportunities. These safety rest areas are located on freight corridors with the highest congestion; have ample water rights or availability of municipal water to support expansion; and have concerns with undesignated parking in the area, indicating a need for additional truck parking.

Commercial truck hours of service and electronic logging

Federal Motor Carrier Safety Administration (FMCSA) hours of service regulations

Hours of service⁸⁹ regulations are issued by the FMCSA and govern the working hours of anyone operating a commercial motor vehicle (CMV) in the United States. These regulations apply to truck drivers, commercial and intercity bus drivers, and school bus drivers who operate CMVs.

The regulations that effect most commercial truck drivers are:

- Property-carrying drivers: may drive a maximum of 11 hours after 10 consecutive hours off duty.
- Passenger-carrying drivers: May drive a maximum of 10 hours after eight consecutive hours off duty.
- 30-minute driving break: drivers must take a 30-minute break when they have driven for a period of eight cumulative hours without at least a 30-minute interruption.

WSDOT - Freight Data Truck Freight Economic Corridors WSDOT - Freight Data Truck Freight Economic Corridors | Washington State Geospatial Open Data Portal

²⁰²² WSDOT Freight System Plan- Appendix H: Washington Truck Parking Assessment. 2022

⁸⁹ Federal Motor Carrier Safety Administration. Hours of service

Commercial truck hours of service and electronic logging

Electronic logging device (ELD)

ELDs are electronic hardware attached to CMV engines that record driving hours for reporting against hours-of-service regulations.

Federal Motor Carrier Safety Administration 49 CFR Parts 385, 386, 390, and 395

[Docket No. FMCSA-2010-0167] RIN 2126-AB20 Electronic Logging Devices and Hours

of Service Supporting Documents

In 2016, the FMCSA⁹⁰ amended rules to require the mandatory use of ELDs. The ruling gave drivers until 2019 to comply with the new ruling.

⁹⁰ Endora

FIGURE 39: Safety rest areas and alternate service locations for RV sanitary dump stations.

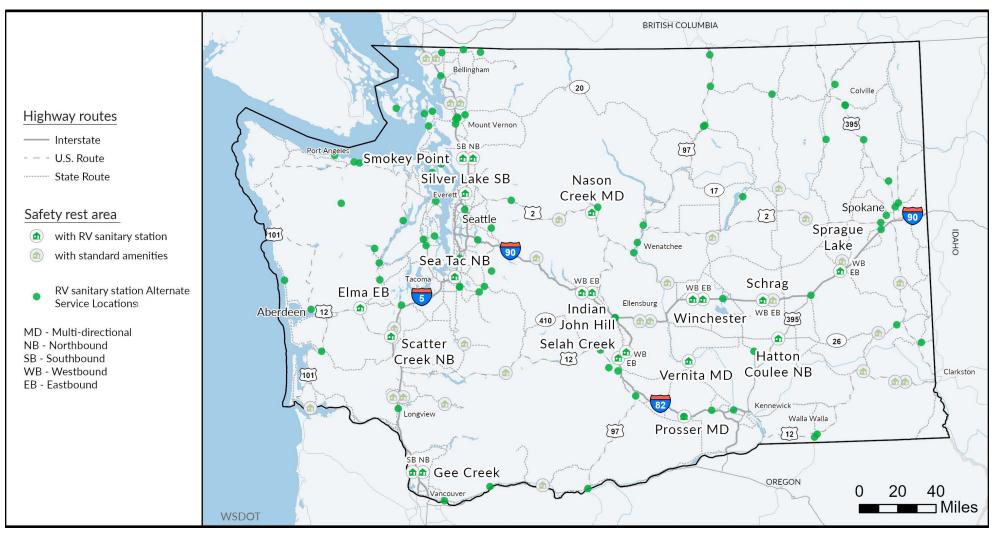


Figure depicts safety rest areas and alternate service locations for RV sanitary dump stations. WSDOT safety rest areas include 20 RV sanitary stations within the facilities.

All locations have alternative service options located within 4-38 miles from each location.

Commerical truck-only parking facilities

Commericial truck-only rest areas are an emerging trend in many states. Initially, these facilities were developed at abandoned rest areas (primarily in urban areas) but more creative solutions are on the rise.

Restrooms and trash cans are essential amenities for any truck parking location. Undesignated and unofficial truck parking locations need these basic amenities to avoid litter and waste pollution. This issue affects WSDOT maintenance workers when undesignated truck parking occurs on state right of way and state-owned facilities and in communities where undesignated truck parking occurs.





Satellite Google images depict Missouri truck only parking on Eisenhower Highway and added truck parking lot to existing Wamsutter, Wyoming truck stop.

Several states are beginning to shift towards truck-only facilities. For example, in Missouri, rather than abandoning safety rest areas, MoDOT converted or has plans to convert several locations to truck-only facilities. ⁹¹ Missouri notes that the criteria to establish the facilities in the 1960s are no longer needed for the public, as more private businesses provide the same opportunities. The locations have additional truck parking and vault-style restrooms. In Idaho and Nebraska, truck-only locations have minimal services. Nebraska has converted several safety rest areas into truck parking. The locations offer no services at the site except for trash bins⁹². The Wyoming Department of Transportation has created additional truck parking spaces adjacent to existing truck stops with existing food and shelter.⁹³

Some states have had concerns with truck-only locations as those facilities lose the added security that comes with an additional set of eyes from the traveling public. Truck-only locations might require additional security to ensure they do not become unintended locations of easy access to human trafficking. Other states have security concerns related to vandalism. The Virginia DMV and Virginia State Police decided to close weigh stations for truck parking after incidents of litter, destruction, and unsanitary practices. ⁹⁴ Security would need to be considered to minimize activities often seen at truck stop locations.

⁹¹ Northwest Missouri Rest Area Modifications | Missouri Department of Transportation (modot.org)

⁹² FHA. National Coalition on Truck Parking: Parking Capacity Working Group - Creative Uses of the Right-of-way and Adjacent Areas

⁹³ FHWA. National Coalition on Truck Parking: Funding, Finance, and Regulations Working Group - Public-Private Partnerships (P3) Examples and Considerations. 2018

Virginia DMV won't allow truck drivers to park overnight at Troutville weigh station after "increasing incidents of vandalism" (msn.com)

Commercial truck crash data

An evaluation of crashes involving commercial trucks indicated that fatal accidents involving trucks within 15 miles of safety rest areas are rising. Between 2012 and 2017, there were only two fatal truck accidents reported. This rose to five between 2018 and 2020. Overall, there was a 2 percent decrease in total accidents but an 18-percent increase in injury and fatal commercial truck accidents near safety rest areas from 2018 to 2019 compared to 2017-2018 data.

Truck driver fatigue resulting from inadequate sleep, lengthy hours of work, physical or mental exertion or other strenuous activities is a major factor in safety. Federal hours-of-service requirements allow drivers to operate their truck up to 11 hours a day with allocated rest periods. The Washington State Patrol's Commercial Vehicle Bureau focuses enforcement on fatigued, heavy-truck drivers through four statewide fatigue driving campaigns each year and by using heavy-truck crash location data to target enforcement efforts.⁹⁵

In many instances, it is not clear whether the safety rest area affected the crash. For example, several accidents have occurred near I-5 northbound Scatter Creek Safety Rest Area during 2019 and 2022. But reports do not indicate that drowsy driving was involved. However, in a New York survey in 1997, about four-fifths of respondents said they could not find parking at night, and many of these drivers admitted to falling asleep at the wheel. Research has indicated that fatigue contributes to 30-40 percent of all heavy-truck accidents.

Commercial truck drivers parking on ramps is a genuine safety concern. In 2019, a semi-truck driver had parked on the left shoulder of an Ohio rest area and was asleep when an SUV rear-ended the parked semi. The SUV driver was killed.

⁹⁵ 2022 Washington Freight Transportation Needs, Issues and Potential Improvements

⁹⁶ Rollover crash slows traffic on northbound I-5 near Grand Mound. Olympian 1/22/2022

Longview truck driver killed in Highway 12 crash. September 25, 2012. The Daily News Driver dies after hitting a barrier on I-5 in Thurston Co. The Olympian. June 17, 2022

⁹⁷ https://dot.ca.gov/-/media/dot-media/programs/research-innovation-system-information/documents/final-reports/ca09-1092-finalreport-a11y.pdf

SS9502.pdf (ntsb.gov)

RESILIENCY

Environmental sustainability at safety rest areas

Green Design and Sustainable Options

Sustainability/ conservation	Sustainability options for safety rest areas			
	Waterless urinals			
	Motion-activated faucets			
Water conservation	Harvest rainwater			
vvater conservation	Use of gray water for toilet flushing			
	Xeriscaping			
	Minimizing mowing			
	Energy-efficient lighting			
	Motioned-activated lighting			
Energy conservation	Keep vending machines inside buildings where possible			
	Produce alternative energy sources			
	Evaluate opportunities for onsite renewable energy options as facilities are replaced			
	Evaluate opportunities for recycling with regionally located partners_99			
	Seek out compostable packaging options for vending machine snacks			
Operations	Use non-toxic cleaning products			
Operations	Consider local wildlife movement and maintain wildlife habitat areas, including			
	minimizing fencing that would impede movement			
	Consider naturally occurring options for bug management such as bat boxes			
	Incorporate messaging about sustainability practices at safety rest areas			
Education	Demonstrate financial savings at each location to show sustainability benefits			
Laucation	Continue developing research partnerships with location educational institutions to			
	support renewable energy sources			

Biosolids as a source of renewable energy

The Washington Safety Rest Area Program has been working on a biosolids program with Saint Martin's University for more than three years, with each year's students creating newer concepts for a final product. Funding for a prototype or pilot in a safety rest area could be meaningful in reducing the number of biosolids produced by the safety rest area and the amount of energy the location provides.

In Grand Junction, Colorado, the city used a digester in the wastewater treatment plant and spent \$3 million on natural gas refining equipment. While the effort could have created electricity, it was used to support providing fuel (natural gas) to their garbage trucks and buses.

Recycling presents challenges for safety rest areas. Some are located in areas that do not have facilities that support recycling. In locations with options for recycling, the labor needed to support the effort isn't possible with existing funding.

Peer state sustainability review





Sustainable examples pictured Goose Creek Safety Rest Area from MnDOT and Butte La Rose Rest Area, Meyer Engineers, Louisiana

North Carolina includes sustainability practices in new safety rest area construction and renovation projects. The Wilkes County Rest Area incorporated several sustainability features, including geothermal heating and cooling, solar water heating, daylight and passive solar energy, and rainwater harvesting. The energy efficiency has reduced energy consumption by 33 percent. The harvested rainwater is used for flushing toilets, reducing potable water consumption. On average, 125,000 gallons of water per year are used to flush toilets.

Colorado underwent a sustainability study¹⁰⁰ of its safety rest areas. The study identified sustainability practices that could be integrated into each location. Included in the analysis was identifying the most significant sources of emissions at each location. Some notable findings from the study included:

- Harvesting rainwater would save an estimated \$450-\$800 annually per site.
- Trash compactors would have a 4.5-year return on investment and save \$15,000 annually.
- Commercial truck idling was identified as the most significant contributor to the carbon footprint in all studied locations, with electrical consumption from lighting and heating coming in second.

Vermont's 2016 State Energy Plan includes safety rest area sustainability. Energy usage is tracked across buildings in Vermont and then ranked by usage and cost of energy to support improvements. For safety rest areas, analysis has shown that they have high energy intensity due to the amount of outdoor lighting. Improvements are funded through revolving loan funds, and cost savings from the project are used to pay back the loans. Vermont has also improved insulation with weather-stripping, energy-efficient heating options, and ventilation systems; updated its exterior lighting to LED; and installed sensors detecting when buildings are in use.

Montana safety rest areas¹⁰¹ now have advanced wastewater-treatment systems that remove 95 percent of the nitrogen sent to drain fields.



Montana safety rest areas wastewater treatment, Source: CDM Smith Contracting

Assessment of Colorado Department of Transportation Rest Areas for Sustainability Improvements and Highway Corridors and Facilities for Alternative Energy Use. 2011

Montana Department of Transportation. Building Better Roadside Rest Areas in Montana

FIGURE 40: Washington safety rest areas resilience criticality map



Figure illustrating safety rest areas that are considered critical for resiliency.

Safety rest area	Services impacted community	Critical to support resiliency	FEMA national risk	Social vulnerability	Emergency or evacuation potential use
ALPOWA SUMMIT SRA EB	no	no	Very high	Relatively Low	High risk
ALPOWA SUMMIT SRA WB	no	no	Very low	Very low	Low
BEVIN LAKE SRA MD	no	yes	Relatively moderate	Relatively High	Moderate
BLUE LAKE SRA MD	yes	yes	Relatively low	Very high	Low
BOW HILL SRA NB	yes	yes	Relatively moderate	Relatively moderate	Moderate
BOW HILL SRA SB	yes	yes	Relatively moderate	Relatively moderate	Moderate
CHAMBERLAIN LK SRA MD	yes	yes	Relatively low	Relatively moderate	Moderate
CUSTER SRA NB	yes	yes	Relatively moderate	Relatively moderate	High risk
CUSTER SRA SB	yes	yes	Relatively moderate	Relatively moderate	High risk
DISMAL NITCH SRA MD	no	yes	Relatively low	Relatively high	Low
DODGE JUNCTION SRA MD	no	no	Very low	Very low	Low
DUSTY/MADER SRA MD	no	no	Very low	Very low	Low
ELBE SRA MD	yes	yes	Relatively high	Relatively moderate	High risk
ELMA SRA EB	yes	yes	Relatively moderate	Very high	Low
FOREST LEARNING CENTER SRA MD	yes	no	Relatively moderate	Relatively High	Moderate
GEE CREEK SRA NB	yes	yes	Relatively high	Relatively low	High risk
GEE CREEK SRA SB	yes	yes	Relatively high	Relatively low	High risk
HATTON COULEE SRA MD	yes	yes	Very low	Relatively moderate	High risk
HORN SCHOOL SRA MD	no	yes	Very low	Very high	Moderate
INDIAN JOHN HILL SRA EB	no	yes	Relatively moderate	Relatively low	High risk
INDIAN JOHN HILL SRA WB	no	yes	Relatively moderate	Relatively low	High risk
IRON GOAT SRA MD	no	yes	Relatively moderate	Relatively moderate	High risk
KELLER FERRY SRA MD	yes	no	Very low	Relatively moderate	High risk
MAYTOWN SRA SB	yes	yes	Relatively high	Relatively low	Moderate
NASON CREEK SRA MD	no	yes	Relatively moderate	Relatively high	High risk
PROSSER SRA MD	yes	yes	Relatively moderate	Relatively moderate	Moderate
QUINCY VALLEY SRA MD	yes	yes	Relatively low	Very high	Low

Safety rest area	Services impacted community	Critical to support resiliency	FEMA national risk	Social vulnerability	Emergency or evacuation potential use
RYEGRASS SRA EB	no	yes	Relatively moderate	Relatively low	High risk
RYEGRASS SRA WB	no	yes	Relatively moderate	Relatively low	High risk
SCATTER CREEK SRA NB	yes	yes	Relatively high	Relatively low	Moderate
SCHRAG SRA EB	yes	yes	Very low	Very high	Low
SCHRAG SRA WB	yes	yes	Very low	Very high	Low
SEA TAC SRA NB	yes	yes	Very high	Relatively low	High risk
SELAH CREEK SRA EB	yes	yes	Relatively moderate	Very high	High risk
SELAH CREEK SRA WB	yes	yes	Relatively moderate	Very high	High risk
SILVER LAKE SRA SB	yes	yes	Relatively high	Relatively low	High risk
SMOKEY POINT SRA NB	yes	yes	Relatively high	Relatively low	High risk
SMOKEY POINT SRA SB	yes	yes	Relatively high	Relatively low	High risk
SPRAGUE SRA EB	no	yes	Very low	Very high	High risk
SPRAGUE SRA WB	no	yes	Very low	Very low	Low
TELFORD SRA MD	yes	yes	Very low	Very low	Low
TOUTLE RIVER SRA NB	yes	yes	Relatively moderate	Relatively high	High risk
TOUTLE RIVER SRA SB	yes	yes	Relatively moderate	Relatively high	High risk
TRAVELERS REST SRA MD	no	yes	Relatively moderate	Relatively low	High risk
VERNITA SRA MD	yes	no	Relatively low	Very high	Low
WINCHESTER WASTEWAY SRA EB	yes	yes	Relatively low	Very high	Low
WINCHESTER WASTEWAY SRA WB	yes	yes	Very low	Very low	High risk

2023 Washington State SAFETY REST AREA STRATEGIC PLAN

APPENDIX C SAFETY REST AREA PROGRAM EVALUATION CRITERIA

CONTENTS

Appendix C

Safety Rest Area Program Evaluation Criteria............................14
SAFETY
Location crash data
Percent of fatal and injury collisions
Change in collision data
Distance to the closest safety rest area location
24-HOUR ALTERNATIVE SERVICE LOCATIONS
Seasonality and truck parking
Distance to the closest alternative service location
Alternative service location counts
TRUCK PARKING
Truck parking availability
Truck parking demand
Locations on economic freight corridor
Proximity to undesignated truck parking
Format change potential
RV, TOURISM, AND RECREATION
Safety rest area RV sanitary station
RV alternative service location counts
Recreation site, state park, national park, and scenic byway counts
USAGE
Total annual average users
Stopping factor
Average rate of change of usage
RESILIENCY
Services impacted community
Critical to support resiliency
Impact on endangered species
FEMA national risk
Social vulnerability
Emergency or evacuation potential use

FACILITIES
Condition assessment
Average building age
Categorization
Water and sewer connectivity
Operation status
CUSTOMER FEEDBACK AND OTHER FACTORS
Safety rest area importance
Safety rest area inclusivity
Safety rest area commercialization
Extra-agency affiliations
CUSTOMER FEEDBACK AND OTHER FINDINGS
Summary

Appendix C

Safety Rest Area Program Evaluation Criteria

INTRODUCTION

WSDOT is committed to acting as a good steward by investing taxpayer dollars into safety rest area maintenance activities, locations, and improvements that will best meet the needs of Washington's transportation system.

Program evaluation criteria were designed to bring data into the decision-making process. With limited resources and declining assets, there will be trade-off decisions to ensure that we are utilizing available funding to support reaching program goals while supporting the mission of the Safety Rest Area Program moving into the future. The program evaluation areas are built upon the mission of the Safety Rest Area Program of supporting the public with a safe, sustainable option for rest during road trips.

In addition, the evaluation criteria is designed to give consideration to Federal Code 23 CFR 752.5 subsection (e), which implies that rural and less-developed areas should be prioritized over rest areas located in the urban areas. With program evaluation criteria, we can give weighting criteria to rural areas through scoring on alternative service locations, weighting usage by evaluating the stopping factor of each location.

FIGURE 41: Program evaluation criteria scoring

As part of the evaluation criteria, WSDOT developed evaluation tools to document characteristics and data associated with safety rest areas and identify their potential needs using scores and weights to objectively compare locations.

The evaluation and weighting areas are:

1. Safety: 17 percent

2. 24-hour alternative service location: 15 percent

3. Truck parking: 15 percent

4. RV, tourism, and recreation: 15 percent

5. Usage: 13 percent

6. Customer feedback: 10 percent

7. Facilities: 10 percent

8. Other factors: 5 percent



The evaluation criteria that make up each area are designed to give higher priority when the criterion itself is determined to advance or align with the mission and vision of the Safety Rest Area Program.

Program Measure	Evaluation criteria
Safety • 17 percent Safety is the reason safety rest areas were developed. It is their primary function in the Washington transportation system. Safety evaluation measures the safety benefits provided by each location.	 Location crash data % of fatigue related collisions % of fatal and injury related collisions Change in collision data Distance to the next-closest safety rest area
24-hour alternative service location ● 15 percent Alternative service locations evaluate how many additional stopping locations are near a given safety rest area location.	 Seasonality and truck parking Distance to closest alternative service location Alternative service location total count
Truck parking ● 15 percent Parking is important to supporting commercial truck partners. Safety Rest Area Truck Parking assesses the truck parking situation at each safety rest area location.	 Total safety rest area truck parking count Truck parking demand Locations on the economic freight corridor Proximity to undesignated truck parking Format change potential
RV, tourism and recreation • 15 percent Assesses the use of the location by the RV, tourism, and recreational user based on amenities, alternative RV user locations, and proximity to recreational and tourism activities.	 Safety rest area RV sanitary dump stations RV alternative service location count Count of tourist attractions Count of state parks, national parks, and scenic byways
Usage and customers • 13 percent Evaluates the locations' criticality to the highway system based on usage and total users stopping at the location.	 Total annual users of each safety rest area Average rate of change of users Average annual daily traffic Stopping factor
Resiliency • 10 percent Evaluates the locations' criticality based on existing and potential need due to weather changes and environmental changes.	 Services an impacted community Critical to supporting resiliency FEMA national risk Emergency or evaluation potential Social vulnerability Count of endangered species within 30 miles
Facilities • 10 percent Evaluates the location based on facility factors such as existing condition, age, amenities, operations, and water and sewer connectivity.	 Condition assessments Average building age Safety rest area categorization based on amenities Safety rest area water and sewer connectivity Operations status
Customer feedback and other factors • 5 percent Evaluates the locations based on customer feedback, inclusivity, the existing ability for commercialism and whether the location is currently affiliated with external agencies such as historical significance.	 Customer feedback scores Inclusivity Commercialization Affiliation with external agencies



SAFETY

Safety is the reason safety rest areas were developed – it is their primary function in the Washington transportation system. The Safety Rest Area Program measures the safety benefits provided by each location. A location's safety score is determined by location crash data, percent of fatal and injury collisions, changes in collision data, and the distance to the closest safety rest area location.¹

Location crash data

In a Washington State University study on safety rest areas' effect on crash reduction, a coefficient was calculated for each rest area reflective of this effect. Scoring gives more points to locations with a coefficient

suggesting a strong correlation between the presence of that location and crash reduction downstream of it and fewer points to the opposite. This is to prioritize safety rest areas that reduce crashes, thus increasing highway safety.

Percent of fatal and injury collisions

Crash data was narrowed to crashes that resulted in a fatality or injury, and a percentage was calculated. More points are given to safety rest areas with a lower rate for the same reason of improved highway safety.

Change in collision data

Location crash data were available for 15 miles upstream and 15 miles downstream of each safety rest area. The percentage change in crashes from upstream to downstream of each rest area was calculated for scoring. More points are given to safety rest areas demonstrating a decrease in crashes; no points were given to rest areas indicating no change or an increase in crashes.

Distance to the closest safety rest area location

A safety rest area's proximity to other rest areas is important in creating a network that mitigates issues when one rest area must be temporarily closed and increases the likelihood that one will be available when a driver needs one. Distances from each safety rest area to the next-closest facility in the general direction of travel determine this proximity, which is scored by giving more points to those with shorter distances to other rest areas.

¹ Additional Safety measures area captured in other program evalutation categories.

Evaluation category	Description	Scoring criteria
Location crash data	Does the location have a statistically significant decrease in accidents following the location	No= 0 Yes = 1
Percentage of fatal and injury collisions	Percentage of fatal and injury collisions within in a 30-mile radius	>41% = 0 16-40%= 1 0-15%-=2
Change in collision data	Percentage change in collisions within a 30-mile radius	>0%= 0 0%= 1 <0%=2
Distance to closest safety rest area	Distance to closest safety rest areas based on distance to travel	>71 miles= 0 61-70 miles= 1 <=60 miles =2

FIGURE 42: Safety location results

Safety rest area	Location crash data	% of fatigue related collisions	% of fatal & injury collisions	Change in collision data	Distance to closest safety rest area
I-5 NB BOW HILL	-28.3	25%	18%	-45%	29.5
I-5 NB CUSTER	-15.1	16%	19%	-89%	29.5
I-82 WB SELAH CREEK	-4.3	22%	14%	-84%	46.4
I-90 WB WINCHESTER	-93.1	29%	15%	-38%	30.9
I-5 NB GEE CREEK	-2.7	25%	22%	-97%	43.3
I-90 WB SPRAGUE LAKE	-7.3	48%	28%	-72%	52
SR-12 EB ALPOWA SUMMIT	-5	48%	19%	-77%	25.3
SR-17 MD BLUE LAKE	-3.3	27%	32%	-24%	37.4
SR-24 MD VERNITA	4.7	38%	15%	-8%	41.9
SR-26 MD HATTON COULEE	-4	56%	38%	-77%	29.6
US-195 MD HORN SCHOOL	-8	44%	31%	-39%	37.9
I-5 NB SCATTER CREEK	-27.8	26%	18%	20%	49.7
I-5 NB SMOKEY POINT	132.1	13%	23%	-74%	39.3
I-5 NB TOUTLE RIVER	-39.7	35%	22%	6%	49.2
I-5 SB MAYTOWN	12.8	21%	19%	-68%	38.7
I-5 SB SILVER LAKE	-89.1	7%	23%	72%	50.3
I-5 SB SMOKEY POINT	-29	15%	25%	249%	25.8
I-90 EB INDIAN JOHN HILL	2.5	31%	25%	-62%	36.8
I-90 EB SCHRAG	0.7	45%	30%	-44%	29.6
I-90 EB WINCHESTER	-29.7	42%	8%	57%	68

Safety rest area	Location crash data	% of fatigue related collisions	% of fatal & injury collisions	Change in collision data	Distance to closest safety rest area
I-90 WB RYEGRASS	0	48%	26%	-54%	39.5
I-90 WB SCHRAG	-0.8	37%	14%	164%	36.4
SR-28 MD QUINCY VALLEY	5.9	20%	24%	-12%	24.3
SR-906 MD TRAVELERS REST	5.8	23%	23%	-14%	36.6
I-5 NB SEA TAC	16.4	9%	25%	-26%	66.6
I-5 SB CUSTER	-12.6	15%	17%	824%	37.4
I-5 SB GEE CREEK	-4.4	10%	24%	770%	45.1
I-5 SB TOUTLE RIVER	15.6	39%	18%	0%	38.7
I-90 WB INDIAN JOHN HILL	-2.5	28%	21%	81%	36.6
SR-12 WB ALPOWA SUMMIT	-2.2	50%	27%	44%	22.6
US-12 MD DODGE JUNCTION	-0.6	51%	20%	55%	22.6
US-2 MD TELFORD	-2.8	24%	19%	10%	31.4
I-5 SB BOW HILL	21.1	21%	21%	99%	31.2
I-82 MD PROSSER	9.2	31%	27%	6%	41.9
I-90 EB RYEGRASS	0	37%	32%	456%	35.4
I-90 EB SPRAGUE LAKE	1.8	34%	32%	19%	42.9
SR-12 MD BEVIN LAKE	4	47%	33%	4%	45.5
SR-14 MD CHAMBERLAIN	1	24%	31%	-4%	81.5
SR-21 MD KELLER FERRY	0	50%	50%	0%	31.4
SR-26 MD DUSTY/MADER	0.2	52%	24%	7%	27.7
SR-7 MD ELBE	1.4	47%	38%	48%	45.5
SR-8 EB ELMA	11.1	32%	19%	221%	35.4
US-2 MD IRON GOAT	2.9	61%	25%	31%	23.7
US-2 MD NASON CREEK	2.9	44%	25%	29%	23.7
SR-401 MD DISMAL NITCH	13.9	31%	8%	17%	76.8
SR-504 MD FOREST	0	36%	45%	167%	37.7
I-82 EB SELAH CREEK	8	21%	21%	1007%	81.5



24-HOUR ALTERNATIVE SERVICE LOCATIONS

Alternative service locations are an important safety measure because safety rest areas can become inaccessible from time to time. At the same time, an abundance of alternative service locations around a safety rest area diminishes the usefulness of that location. This program balances these considerations and scores rest areas accordingly.

If a safety rest area's location is densely populated, there will likely be many alternative stopping locations nearby for breaks. In less densely populated areas, there may be few locations available for stopping. The presence of 24-hour alternative service locations is 15% of the total location evaluation.

Seasonality and truck parking

There are three safety rest areas in Washington that operate on a non-standard schedule and several with no truck parking. This is an important distinction when considering the importance of alternative service locations nearby. If a safety rest area does not operate year-round and/or does not provide truck parking, an alternative is less significant because there is only occasional demand at that location. Thus, more points are given to 24/7/365 locations that provide truck parking. Additionally, safety rest areas not fitting that characterization had their scores in the following categories reduced.

Distance to the closest alternative service location

The intention of scoring rest areas in relation to alternative service locations is to determine which locations are the sole rest providers on the highway. To this effect, safety rest areas with a short distance to an alternative are given fewer points than those with further distances between them.

Alternative service location counts

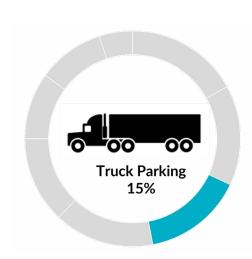
Similar to how the distance to an alternative service location is evaluated, safety rest area locations with a lower alternative location count are given more points than those with a high count.

Evaluation category	Description	Scoring criteria
Seasonality and truck parking	Does the safety rest area operate on a seasonal schedule, and does it have truck parking?	[Seasonal = Y] and [Truck parking = N] = 0 [Seasonal = Y] or [Truck parking = N] = 1 [Seasonal = N] and [Truck parking = Y] = 2
Distance to closest alternative service location	Distance from the safety rest area (in miles) to the closest alternative service location (store, gas station, or convenience store) open 24/7 and within ½ mile of the highway	No alternative service locations = 4 >10 miles = 3 5-9.9 miles = 2 1-4.9 miles = 1 <1 mile = 0
Alternative service location counts	Count of alternative service locations (same type as above) within a 30-mile radius of the safety rest area	No alternative service locations = 3 1-3 = 2 4-10 = 1 >10 = 0

FIGURE 43: 24-Hour alternative service location results

Safety rest area	Seasonality and truck parking	Distance to closest alternative service location	Alternative service location counts
SR-401 MD DISMAL NITCH	2	24.1	1
US-2 MD NASON CREEK	2	23.7	1
SR-21 MD KELLER FERRY	1	15.4	3
SR-12 EB ALPOWA SUMMIT	2	25.3	5
SR-12 WB ALPOWA SUMMIT	2	22.6	5
US-195 MD HORN SCHOOL	2	22.2	6
US-2 MD TELFORD	2	13.3	6
SR-12 MD BEVIN LAKE	2	5.4	8
SR-14 MD CHAMBERLAIN LAKE	2	7.6	5
US-12 MD DODGE JUNCTION	1	16.7	5
SR-906 MD TRAVELERS REST	1	22.5	9
I-5 NB BOW HILL	2	10.6	21
I-5 SB BOW HILL	2	16.2	23
I-90 WB INDIAN JOHN HILL	2	13.4	12
I-90 EB RYEGRASS	2	10.8	22
I-90 WB RYEGRASS	2	24.5	17
I-90 EB SCHRAG	2	26.2	13
I-90 WB SCHRAG	2	23.2	13
I-82 EB SELAH CREEK	2	25.9	16
I-90 EB SPRAGUE LAKE	2	10.8	11
I-90 WB SPRAGUE LAKE	2	17.3	13
SR-24 MD VERNITA	2	30.6	10
I-90 EB WINCHESTER	2	11.6	14
I-90 WB WINCHESTER	2	18.4	14
SR-7 MD ELBE	1	11.8	12
I-5 SB MAYTOWN	2	5.9	21
SR-28 MD QUINCY VALLEY	2	5	11
I-5 NB TOUTLE RIVER	2	5.5	12
I-82 MD PROSSER	2	0.3	4
SR-504 MD FOREST LEARNING	1	31	6
I-5 NB CUSTER	2	2	12
I-5 SB CUSTER	2	3.1	12
SR-8 EB ELMA	2	1.9	17
I-5 NB GEE CREEK	2	4.2	13
I-5 SB GEE CREEK	2	1.8	13
SR-26 MD HATTON COULEE	2	1.3	16
I-90 EB INDIAN JOHN HILL	2	4.3	14

Safety rest area	Seasonality and truck parking	Distance to closest alternative service location	Alternative service location counts
I-5 NB SCATTER CREEK	2	2.9	20
I-5 NB SEA TAC	2	3.4	22
I-82 WB SELAH CREEK	2	4.4	15
I-5 SB SILVER LAKE	2	2.3	28
I-5 NB SMOKEY POINT	2	4.2	26
I-5 SB SMOKEY POINT	2	1.6	26
I-5 SB TOUTLE RIVER	2	2.9	12
US-2 MD IRON GOAT	0	23.7	2
SR-17 MD BLUE LAKE	0	9.4	12
SR-26 MD DUSTY/MADER	1	0.5	10



TRUCK PARKING

Commercial truck drivers represent a large portion of safety rest area users and adequate truck parking is an important need. This program assesses the truck parking situation at each location. Truck parking measures make up 15% of the total location evaluation.

Truck parking availability

More points are given to locations at each rest area with more truck parking spaces available.

Truck parking demand

Truck parking demand is gleaned from the responses to two customer survey questions. One question asked commercial truck drivers if they had adequate truck parking during their last visit, and the second asked what they would do if they were still looking for a spot. Each question was scored individually and then combined for the final score.

Safety rest areas where drivers did not find adequate parking are given more points, and locations where actions were taken that implied the safety rest area was the driver's only option for rest (i.e., stopping on the side of the highway) are also given more points. Ultimately, more points are given to rest areas perceived to have inadequate truck parking, which reinforces the location's importance.

Locations on economic freight corridor

Economic freight corridor designations help understand how the industry uses freight connectors and are often used in transportation planning. Scoring reflects the importance of the highway section that a safety rest area serves as denoted by that designation.

Proximity to undesignated truck parking

In developing its freight plan, WSDOT conducted a truck parking study to identify locations where trucks often parked in undesignated areas. Some safety rest areas were called out directly as locations where this usually occurs, implying a lack of parking supply. Scoring, then, reflects the need for parking at safety rest area locations by giving more points to those locations.

Format change potential

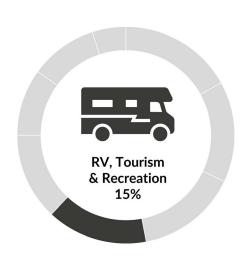
To address the truck parking shortage in the state, all rest areas were evaluated for their potential to undergo a format change prioritizing truck parking. Safety rest areas with the potential for this format change receives more points than those without.

Evaluation category	Description	Scoring criteria
Total safety rest area truck parking count	Safety rest area truck parking count	No parking =0 1-10 =1 >10 =2
Format change potential	Potential for rest area to be evaluated for format change	0= Identified with clear barriers to expansion 1= Ability to evaluate for further expansion 2= Prioritize study for expansion *
Truck parking demand	Truck parking demand assessed by customer responses	0 = No parking or little/no demand 1 = Some demand for parking 2 = Demand for parking
Locations on economic freight corridor	Safety rest area located on a major economic corridor	No =0 Yes =1
Proximity to undesignated truck parking areas	How close the safety rest area is to an undesignated truck parking location and is the rest area one of these locations	Not identified =0 Near the safety rest area =1 At the safety rest area =2

FIGURE 44: Truck parking results

Safety rest area	Truck parking availability	Format change potential	Truck parking demand	Locations on economic freight corridor	Proximity to undesignated truck parking
I-90 WB SCHRAG	19	No	Demand for parking	Yes	At rest area
I-90 EB SPRAGUE LAKE	20	Priority	Demand for parking	Yes	At rest area
I-5 NB SCATTER CREEK	37	Priority	Some demand	Yes	At rest area
I-90 EB SCHRAG	18	No	Some demand	Yes	At rest area
I-90 EB INDIAN JOHN HILL	23	Priority	Demand for parking	Yes	At rest area
I-90 WB SPRAGUE LAKE	15	Priority	Demand for parking	Yes	At rest area
I-5 NB GEE CREEK	22	High	Some demand	Yes	At rest area
I-90 WB INDIAN JOHN HILL	19	No	Some demand	Yes	At rest area
I-5 SB MAYTOWN	12	No	Some demand	Yes	At rest area
I-5 NB SEA TAC	18	High	Some demand	Yes	At rest area
I-5 NB TOUTLE RIVER	25	No	Some demand	Yes	At rest area
I-5 SB TOUTLE RIVER	25	No	Some demand	Yes	At rest area
I-5 SB GEE CREEK	11	High	No parking / limited demand	Yes	At rest area
I-90 EB RYEGRASS	9	No	Demand for parking	Yes	At rest area
I-82 WB SELAH CREEK	11	Priority	Some demand	Yes	Not Identified
I-5 SB SILVER LAKE	12	High	Demand for parking	Yes	Near rest area

Safety rest area	Truck parking availability	Format change potential	Truck parking demand	Locations on economic freight corridor	Proximity to undesignated truck parking
SR-28 MD QUINCY VALLEY	6	Priority	No parking OR little/no demand	Yes	Near rest area
I-90 WB RYEGRASS	8	No	Some demand	Yes	At rest area
I-82 EB SELAH CREEK	11	Priority	No parking / limited demand	Yes	Not Identified
I-5 NB SMOKEY POINT	11	High	Some demand	Yes	Near rest area
I-90 EB WINCHESTER	8	Priority	Some demand	Yes	Not Identified
I-5 NB BOW HILL	11	Priority	Some demand	Yes	Not Identified
I-5 SB BOW HILL	13	Priority	Some demand	Yes	Not Identified
SR-14 MD CHAMBERLAIN	6	No	No parking / limited demand	Yes	Not Identified
I-5 NB CUSTER	14	Priority	Some demand	Yes	Not Identified
I-5 SB CUSTER	11	Priority	Some demand	Yes	Not Identified
SR-8 EB ELMA	36	Priority	Some demand	Yes	Not Identified
US-195 MD HORN SCHOOL	5	Priority	No parking / limited demand	Yes	Not Identified
I-5 SB SMOKEY POINT	10	High	Some demand	Yes	Near rest area
SR-24 MD VERNITA	6	Priority	No parking/ limited demand	Yes	Not Identified
US-2 MD NASON CREEK	18	No	No parking / limited demand	Yes	Not Identified
I-90 WB WINCHESTER	9	No	Demand for parking	Yes	Not Identified
SR-12 MD BEVIN LAKE	6	No	Some demand	Yes	Not Identified
SR-26 MD HATTON COULEE	9	Priority	Some demand	Yes	Not Identified
I-82 MD PROSSER	7	Priority	Some demand	Yes	Not Identified
US-2 MD TELFORD	9	No	Some demand	No	Not Identified
SR-906 MD TRAVELERS	0	No	Some demand	Yes	Not Identified
SR-12 EB ALPOWA SUMMIT	4	No	Some demand	No	Not Identified
SR-12 WB ALPOWA	4	No	Some demand	No	Not Identified
SR-401 MD DISMAL NITCH	7	No	Some demand	No	Not Identified
SR-26 MD DUSTY/MADER	0	No	No parking / limited demand	Yes	Not Identified
SR-7 MD ELBE	0	No	No parking / limited demand	Yes	Not Identified
US-2 MD IRON GOAT	0	No	No parking / limited demand	Yes	Not Identified
SR-504 MD FOREST	7	No	No parking / limited demand	No	Not Identified
SR-17 MD BLUE LAKE	0	No	No parking / limited demand	No	Not Identified
US-12 MD DODGE JUNCT.	0	No	No parking / limited demand	No	Not Identified
SR-21 MD KELLER FERRY	0	No	No parking / limited demand	No	Not Identified



RV, TOURISM, AND RECREATION

This program represents another group of users in safety rest areas and measures each location's ability to meet its unique needs.

Alternative service locations for RV users include camping, RV parks, and parks. Measures of travel and tourism locations are based on whether locations of safety rest areas are on a highway that connects to major tourist destinations, in proximity to state parks, national parks, and border entries RV, tourism and recreation measures make up 15% of the total location evaluation.

Safety rest area RV sanitary station

Rest areas equipped with an RV sanitary dump station receive points.

RV alternative service location counts

This follows the same scoring philosophy found in the 24-hour alternative service location program evaluation criteria, where safety rest areas with few alternatives nearby are receive more points.

Recreation site, state park, national park, and scenic byway counts

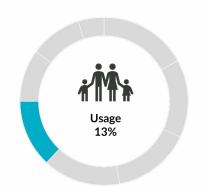
These evaluation categories effectively estimate the induced demand for rest areas by proximity to recreational areas. As such, the scoring is inverse to that of the alternative service location counts because a safety rest area with many of these areas is likely to see increased use. Safety rest areas with a high count receive more points.

Evaluation category	Description	Scoring	criteria	
RV sanitary dump station	Is the safety rest area equipped with an RV sanitary dump stationv?	No = 0 Yes = 1		
RV alternative service location count	Count of alternative service locations (campgrounds and RV parks) within a 30-mile radius of the safety rest area	No alternative service locations = 3 1-3 = 2 4-7 = 1 >7 = 0		
Recreation site count	Count of alternative recreation service locations within a 30-mile radius of the safety rest area	None = 0 1-10 = 1	11-20 = 2 >20 = 3	
State park count	Count of state parks within a 50-mile radius of the safety rest area	>49 = 4 30-49 = 3 10-29 = 2	1-9 = 1 None = 0	
National park count	Count of national parks within a 50-mile radius of the safety rest area	>3 = 4 3 = 3 2 = 2	1 = 1 None = 0	
Scenic byway count	Count of scenic byways within a 50-mile radius of the safety rest area	>19 = 4 15-19 = 3 10-14 = 2	1-9 = 1 None = 0	

FIGURE 45: RV, recreation and tourism results

Safety rest area	Safety rest area has a RV sanitary dump	RV alternative service location count	Recreation site count	State Park count	National Park count	Scenic Byway count
I-5 NB SMOKEY POINT	Yes	8	23	70	5	24
I-5 SB SMOKEY POINT	Yes	8	23	72	5	24
I-5 SB SILVER LAKE	Yes	6	19	70	2	24
I-5 NB SEA TAC	Yes	9	14	53	2	27
SR-8 EB ELMA	Yes	2	7	53	1	17
I-5 NB SCATTER CREEK	Yes	2	10	39	2	18
I-90 EB INDIAN JOHN HILL	Yes	2	12	15	1	11
I-90 WB INDIAN JOHN HILL	Yes	2	12	15	1	10
US-2 MD NASON CREEK	Yes	1	18	17	2	9
I-90 EB SPRAGUE LAKE	Yes	1	12	10	1	11
SR-7 MD ELBE	No	2	23	36	1	14
SR-504 MD FOREST	No	0	11	17	1	16
I-90 EB WINCHESTER	Yes	1	16	12	0	9
I-90 WB WINCHESTER	Yes	1	16	12	0	9
SR-12 MD BEVIN LAKE	No	0	23	7	1	12
I-5 SB MAYTOWN	No	2	8	38	2	19
I-5 NB GEE CREEK	Yes	1	12	7	0	7
I-5 SB GEE CREEK	Yes	1	13	8	0	8
SR-26 MD HATTON COULEE	Yes	1	11	7	0	6
US-2 MD IRON GOAT	No	0	18	23	2	9
I-82 MD PROSSER	Yes	2	13	7	0	7
I-5 NB TOUTLE RIVER	No	1	11	17	1	16
I-5 SB TOUTLE RIVER	No	1	11	17	1	16
SR-906 MD TRAVELERS REST	No	0	11	21	1	13
SR-24 MD VERNITA	Yes	1	16	8	0	8
I-5 NB CUSTER	No	5	20	41	3	8
I-5 SB CUSTER	No	5	17	40	3	8
I-82 EB SELAH CREEK	Yes	6	14	8	1	8
I-82 WB SELAH CREEK	Yes	6	13	8	1	8
SR-28 MD QUINCY VALLEY	No	0	15	16	0	11
I-90 EB RYEGRASS	No	2	22	12	0	11
I-90 WB SPRAGUE LAKE	No	1	12	10	1	11
I-5 NB BOW HILL	No	11	27	62	4	14
I-5 SB BOW HILL	No	11	27	62	4	14
I-90 WB SCHRAG	Yes	1	6	7	0	7
SR-14 MD CHAMBERLAIN	No	0	12	12	0	4

Safety rest area	Safety rest area has a RV sanitary dump	RV alternative service location count	Recreation site count	State Park count	National Park count	Scenic Byway count
US-12 MD DODGE JUNCTION	No	0	16	8	1	8
SR-17 MD BLUE LAKE	No	0	5	17	1	9
I-90 WB RYEGRASS	No	2	20	12	0	11
SR-12 EB ALPOWA SUMMIT	No	2	25	8	0	9
SR-12 WB ALPOWA SUMMIT	No	2	25	8	0	9
SR-401 MD DISMAL NITCH	No	0	9	20	0	8
SR-26 MD DUSTY/MADER	No	1	14	8	0	10
US-195 MD HORN SCHOOL	No	1	11	9	0	10
US-2 MD TELFORD	No	0	7	9	1	7
SR-21 MD KELLER FERRY	No	1	4	7	1	8
I-90 EB SCHRAG	No	1	6	7	0	7



USAGE

Usage and customers evaluate locations according to demand as determined by user counts and traffic volume. Those measures include total annual average users, average annual daily traffic, stopping factor, and average rate of change of total usage by location.

Total annual average users

The yearly average user count is calculated for each safety rest area, and those serving the most customers receive more points in this cateogory. Total annual average users does not indicate that a safety rest area is the

most important location that is available.

Average annual daily traffic

Average annual daily traffic data is pulled from the highway section directly adjacent to each location, and those with higher traffic volumes receive more points.

Stopping factor

The stopping factor is the percentage of users passing a safety rest area on a highway that stop to use the location. This is calculated from user counts and average annual daily traffic. A higher percentage receives more points.

Average rate of change of usage


The average rate of change of users is calculated for each rest area using available yearly counts and adjusted with annual average daily traffic. More points are given to locations displaying a significant increase in usage, fewer points for those showing little increase or decrease, and no points are given for a considerable decrease.

Evaluation category	Description	Scoring criteria
Total annual users	Average annual user count	<100,000 = 0 100,001- 250,000 = 1 250,001-400,000 = 2 400,001-600,000=3 600,001 < = 4
Average annual daily traffic	Total usage of a route passing the safety rest area	<1,000= 0 1,001-17,000 = 1 17,001-80,000 = 2 80,001 < =3
Stopping factor	The percentage of average annual daily traffic that stops at the safety rest area	<2% = 0 2.01%- 8.99%= 1 9% < = 2
Average rate of change of users	Average rate of change of users Usage change over time adjusted by annual average daily traffic to reveal significance	

FIGURE 46: Usage location results

Safety rest area	Total average annual users	Average annual daily traffic	Stopping factor	Average rate of change of users
I-90 WB SCHRAG	617,395	12,000	14.1%	6
I-90 EB INDIAN JOHN HILL	1,075,693	30,000	9.8%	3
I-5 SB MAYTOWN	2,381,751	65,000	10.0%	3
I-90 EB SPRAGUE LAKE	737,851	21,000	9.6%	0
US-2 MD TELFORD	321,511	2,700	32.6%	6
US-2 MD NASON CREEK	520,707	5,800	24.6%	0
I-90 EB SCHRAG	461,381	12,000	10.5%	1
SR-21 MD KELLER FERRY	316,990	260	13.8%	11
I-5 NB SEA TAC	1,447,522	186,000	2.1%	0
I-5 NB SMOKEY POINT	908,745	86,000	2.9%	0
I-5 SB SMOKEY POINT	774,793	86,000	2.5%	0
US-195 MD HORN SCHOOL	262,535	4,300	16.7%	-1
I-5 NB SCATTER CREEK	1,316,498	65,000	5.5%	-1
I-90 WB SPRAGUE LAKE	634,197	21,000	8.3%	0
I-5 NB TOUTLE RIVER	1,063,949	43,000	6.8%	0
I-5 SB TOUTLE RIVER	1,046,501	43,000	6.7%	0
SR-12 MD BEVIN LAKE	179,681	2,700	18.2%	0
SR-401 MD DISMAL NITCH	137,203	3,000	12.5%	4
SR-26 MD DUSTY/MADER	146,037	2,900	13.8%	0
SR-24 MD VERNITA	201,587	5,300	10.4%	-1
I-5 NB BOW HILL	579,947	43,000	3.7%	1
I-82 WB SELAH CREEK	411,382	19,000	5.9%	1
SR-906 MD TRAVELERS REST	493,896	35,000	3.9%	0
I-5 SB BOW HILL	382,059	43,000	2.4%	1
I-5 SB CUSTER	373,261	21,000	4.9%	0
SR-8 EB ELMA	399,211	20,000	5.5%	0
I-82 MD PROSSER	336,420	25,000	3.7%	-2
I-82 EB SELAH CREEK	295,088	19,000	4.3%	-1
I-90 EB RYEGRASS	408,039	17,000	6.6%	2
I-5 SB GEE CREEK	723,055	107,000	1.9%	0
I-5 NB CUSTER	200,364	21,000	2.6%	-2
I-90 WB INDIAN JOHN HILL	910,514	30,000	8.3%	1
I-90 WB RYEGRASS	352,929	17,000	5.7%	1
I-5 SB SILVER LAKE	544,918	164,000	0.9%	0
I-90 EB WINCHESTER	265,548	16,000	4.5%	-1
I-90 WB WINCHESTER	316,286	16,000	5.4%	0
SR-7 MD ELBE	150,292	5,200	7.9%	1

Safety rest area	Total average annual users	Average annual daily traffic	Stopping factor	Average rate of change of users
SR-26 MD HATTON COULEE	161,090	9,400	4.7%	0
SR-28 MD QUINCY VALLEY	159,414	11,000	4.0%	0
SR-504 MD FOREST	95,643	670	39.1%	-16
I-5 NB GEE CREEK	379,028	114,000	0.9%	-1
SR-12 EB ALPOWA SUMMIT	66,501	2,800	6.5%	0
SR-12 WB ALPOWA SUMMIT	66,501	2,800	6.5%	0
SR-17 MD BLUE LAKE	34,491	2,400	3.9%	0
US-12 MD DODGE JUNCTION	47,501	2,000	6.5%	0
US-2 MD IRON GOAT	13,092	5,700	8.5%	0
SR-14 MD CHAMBERLAIN	127,244	4,800	7.3%	-5



RESILIENCY

The highway system connects the state. This is important in many regards but is especially so when it comes to resiliency. In the cases of natural disasters or other large-scale emergencies, maintaining this connectivity is vital, and rest areas have a role to play. This program evaluates each safety rest area's likelihood of being used in this fashion.

A rest area's likelihood of use is determined using existing and potential needs due to adverse weather events and environmental changes. Several sustainability indexes (FEMA national risk, social vulnerability, etc.) and an internal resiliency assessment are used to calculate both needs. Resiliency measures make up 10% of the total location evaluation.

Services impacted community

This criterion determines whether a safety rest area is near (within 10 miles) an impacted community as determined by the Climate and Economic Justice Screening Tool. Locations where this is true receive more points.

Critical to support resiliency

WSDOT assessed all rest areas to determine which locations are essential to support emergency services in the case of adverse weather events. Those identified as such receive more points.

Impact on endangered species

The intent of scoring safety rest areas based on their proximity to endangered species is to minimize further disruption. A count of endangered species within 30 miles of each rest area was created using data from the Washington Department of Fish and Wildlife. Locations with a lower count receive more points.

FEMA national risk

FEMA scored all counties' risks of natural hazards from very low to very high. Rest areas in high-risk counties are more likely to be used for refuge in such events. Accordingly, they receive more points.

Social vulnerability

The Centers for Disease Control scored all counties in the country based on social vulnerability or the adverse effects of external stresses on human health. More vulnerable communities are more likely to suffer during any extreme event, natural or otherwise. Rest areas in vulnerable communities receive more points to account for this additional need.

Emergency or evacuation potential use

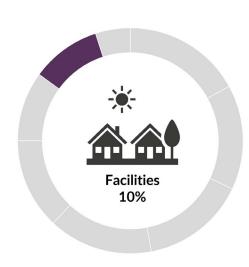
Many natural hazards can occur across the state, from wildfires to ice storms. FEMA scored all counties on their risk to such events. Using these scores together identifies the highest-risk communities and can further identify rest area locations that may be needed for emergency response or evacuation efforts. Sites receive more points for an increased likelihood of use in such situations.

Evaluation category	Description	Scoring criteria
Services impacted community	Whether or not an safety rest area services an impacted community as identified by the Climate and Economic Justice Screening Tool	No = 0 Yes =1
Critical to support resiliency	Whether or not a safety rest area was identified as necessary to support emergency services in emergency situations	No =0 Yes = 1
Count of endangered species	Count of endangered species within 30 miles of a safety rest area	0-3 = 4 4-7 = 3 8-11 = 2 12-13 = 1 >13 = 0
FEMA national risk	Level of risk a safety rest area has based on the county it is in	Very low = 0 Relatively low = 0 Relative moderate =1 Relatively high = 2 Very high = 3
Social vulnerability	How vulnerable a safety rest area is based on the county it is in	Very low = 0 Relatively low = 0 Relative moderate =1 Relatively high = 2 Very high = 3
Emergency or evacuation potential use	How likely a safety rest area is to be used for emergency or evacuation purposes based on its county's risk to several natural hazards	Minimal or none = 0 Low = 1 Moderate = 2 High risk = 3

FIGURE 47: Resiliency location results

Safety rest area	Services impacted community	Critical to support resiliency	Count of endangered species	FEMA National risk	Social vulnerability	Emergency evaculation potential use
I-5 NB SEA TAC	Yes	Yes	7	Very high	Relatively low	High risk
I-82 EB SELAH CREEK	Yes	Yes	3	Relatively moderate	Very high	High risk
I-82 WB SELAH CREEK	Yes	Yes	3	Relatively moderate	Very high	High risk
SR-7 MD ELBE	Yes	Yes	7	Relatively high	Relatively moderate	High risk
I-5 NB GEE CREEK	Yes	Yes	3	Relatively high	Relatively low	High risk
I-5 SB GEE CREEK	Yes	Yes	3	Relatively high	Relatively low	High risk
I-5 NB SMOKEY POINT	Yes	Yes	3	Relatively high	Relatively low	High risk
I-5 SB SMOKEY POINT	Yes	Yes	3	Relatively high	Relatively low	High risk
I-5 NB CUSTER	Yes	Yes	0	Relatively moderate	Relatively moderate	High risk

Safety rest area	Services impacted community	Critical to support resiliency	Count of endangered species	FEMA National risk	Social vulnerability	Emergency evaculation potential use
SR-8 EB ELMA	Yes	Yes	13	Relatively moderate	Very high	Low
I-5 SB MAYTOWN	Yes	Yes	7	Relatively high	Relatively low	Moderate
I-82 MD PROSSER	Yes	Yes	0	Relatively moderate	Relatively moderate	Moderate
I-90 EB SCHRAG	Yes	Yes	2	Very Low	Very high	High risk
I-90 WB SCHRAG	Yes	Yes	2	Very Low	Very high	High risk
I-5 SB SILVER LAKE	Yes	Yes	5	Relatively high	Relatively low	High risk
I-5 NB TOUTLE RIVER	Yes	Yes	6	Relatively moderate	Relatively high	High risk
I-5 SB TOUTLE RIVER	Yes	Yes	6	Relatively moderate	Relatively high	High risk
I-5 NB SCATTER CREEK	Yes	Yes	9	Relatively high	Relatively low	Moderate
I-5 SB CUSTER	Yes	Yes	10	Relatively moderate	Relatively moderate	High risk
SR-26 MD HATTON	Yes	Yes	1	Very Low	Very high	Moderate
I-5 NB BOW HILL	Yes	Yes	14	Relatively moderate	Relatively moderate	Moderate
I-5 SB BOW HILL	Yes	Yes	14	Relatively moderate	Relatively moderate	Moderate
SR-17 MD BLUE LAKE	Yes	Yes	9	Relatively low	Very high	Low
US-2 MD IRON GOAT	No	Yes	4	Very high	Relatively low	High risk
SR-28 MD QUINCY	Yes	Yes	13	Relatively low	Very high	Low
US-2 MD TELFORD	Yes	Yes	10	Very Low	Very Low	High risk
I-90 EB WINCHESTER	Yes	Yes	13	Relatively low	Very high	Low
I-90 WB WINCHESTER	Yes	Yes	13	Relatively low	Very high	Low
US-2 MD NASON	No	Yes	3	Relatively moderate	Relatively high	High risk
SR-504 MD FOREST	Yes	No	4	Relatively moderate	Relatively high	Moderate
SR-24 MD VERNITA	Yes	No	0	Relatively moderate	Relatively moderate	High risk
SR-12 MD BEVIN LAKE	No	Yes	1	Relatively moderate	Relatively high	Moderate
SR-14 MD CHAMBERLAIN	Yes	Yes	10	Relatively low	Relatively moderate	Moderate
US-195 MD HORN SCH.	No	Yes	1	Very Low	Relatively moderate	High risk
SR-906 MD TRAVELERS	No	Yes	4	Relatively moderate	Relatively low	High risk
I-90 EB INDIAN JOHN HILL	No	Yes	3	Relatively moderate	Relatively low	High risk
I-90 WB INDIAN JOHN HILL	No	Yes	3	Relatively moderate	Relatively low	High risk
I-90 EB RYEGRASS	No	Yes	3	Relatively moderate	Relatively low	High risk
I-90 WB RYEGRASS	No	Yes	3	Relatively moderate	Relatively low	High risk
SR-401 MD DISMAL	No	Yes	12	Relatively low	Relatively high	Low
SR-26 MD DUSTY	No	No	2	Very Low	Relatively moderate	High risk
I-90 EB SPRAGUE LAKE	No	Yes	10	Very Low	Very Low	Low
I-90 WB SPRAGUE	No	Yes	10	Very Low	Very Low	Low
SR-21 MD KELLER	Yes	No	14	Very Low	Very Low	Low
SR-12 EB ALPOWA	No	No	1	Very Low	Very Low	Low
SR-12 WB ALPOWA	No	No	1	Very Low	Very Low	Low
US-12 MD DODGE JUNT.	No	No	2	Very Low	Very Low	Low



FACILITIES

The facilities within a safety rest area are what allow it to function. This program scores safety rest areas on the state and type of its facilities to determine if the investment is worthwhile. Facility measures make up 10% of the total location evaluation.

Condition assessment

All safety rest areas are evaluated and rated according to International Facility Management Aligned rating tiers. This assessment expresses how close a safety rest area is to needing replacement. Thus, rest areas further from this point receive more points.

Average building age

As safety rest area buildings age, some features become outdated and break down, requiring more work to provide the same level of service as those constructed more recently. Thus, rest areas with a low average building age receive more points.

Categorization

Safety rest areas fit into one of three categories (C-1, C-2, C-3) based on its amenities. Safety rest areas in the C-1 category have all amenities possible and receive more points, C-2 locations receive fewer points, and C-3 locations receive none.

Water and sewer connectivity

Rest areas get water from a well or a nearby municipal water connection. Municipal water and sewer connections are preferable for reliability and maintenance. Accordingly, locations with such a connection receive more points.

Operation status

While most rest areas operate 24/7 year-round, a few do not, and they receive fewer points.

Evaluation category	Description	Scoring criteria
		Critical = 0
Condition assessments	Site condition accomment replies	Poor = 1
Condition assessments	Site condition assessment ranking	Fair = 2
		Good = 3
		More than 30 years old = 0
Average building age	Average age of the facility	11-29 years old = 1
		Less than 10 years old = 2
Safaty wast away satagonization based	Safaty root area categorization based on	C3 = 0
Safety rest area categorization based	Safety rest area categorization based on	C2 = 1
on amenities	amenities	C1 = 2
Safety rest area water and sewer	Whether the safety rest area is	Serviced by well = 0
connectivity	supported by municipal water services	Municipal service= 1
On susting all status	Whether the safety rest area is impacted	Seasonal = 0
Operational status	by seasonal closures	Year-round= 1

FIGURE 48: Facility location results

Safety rest area	Condition assessments	Average building age	Categorization	Water & sewer connectivity	Operation status
I-5 SB GEE CREEK	Critical	14	C-1	Municipal	24/7/365
I-82 MD PROSSER	Poor	32	C-1	Municipal	24/7/365
I-5 NB BOW HILL	Critical	55	C-1	Municipal	24/7/365
I-5 SB BOW HILL	Critical	55	C-1	Municipal	24/7/365
I-5 NB GEE CREEK	Critical	43	C-1	Municipal	24/7/365
I-5 NB SEA TAC	Critical	30	C-1	Municipal	24/7/365
I-5 SB SILVER LAKE	Critical	51	C-1	Municipal	24/7/365
I-5 NB SMOKEY POINT	Critical	51	C-1	Municipal	24/7/365
I-5 SB SMOKEY POINT	Critical	51	C-1	Municipal	24/7/365
I-5 NB CUSTER	Critical	36	C-2	Municipal	24/7/365
I-5 SB CUSTER	Critical	36	C-2	Municipal	24/7/365
I-90 EB SCHRAG	Poor	20	C-2	Group A	24/7/365
I-82 EB SELAH CREEK	Critical	10	C-2	Group A	24/7/365
I-90 EB SPRAGUE LAKE	Poor	23	C-2	Group A	24/7/365
SR-906 MD TRAVELERS REST	Critical	84	C-2	Municipal	24/7/365
I-5 NB TOUTLE RIVER	Poor	31	C-1	Group A	24/7/365
I-5 SB TOUTLE RIVER	Poor	36	C-1	Group A	24/7/365
SR-26 MD DUSTY/MADER	Poor	28	C-3	N/A	24/7/365
SR-12 MD BEVIN LAKE	Critical	24	C-2	Group A	24/7/365
I-90 WB SCHRAG	Critical	20	C-2	Group A	24/7/365
I-90 WB SPRAGUE LAKE	Critical	23	C-2	Group A	24/7/365
SR-24 MD VERNITA	Critical	11	C-2	Group A	24/7/365
I-90 EB INDIAN JOHN HILL	Critical	36	C-1	Group A	24/7/365
I-90 WB INDIAN JOHN HILL	Critical	45	C-1	Group A	24/7/365
I-5 SB MAYTOWN	Critical	39	C-1	Group A	24/7/365
I-5 NB SCATTER CREEK	Critical	44	C-1	Group A	24/7/365
I-82 WB SELAH CREEK	Critical	49	C-1	Group A	24/7/365
SR-12 EB ALPOWA SUMMIT	Critical	29	C-3	Group A	24/7/365
SR-12 WB ALPOWA SUMMIT	Critical	29	C-3	Group A	24/7/365
US-12 MD DODGE JUNCTION	Critical	19	C-3	N/A	24/7/365
SR-14 MD CHAMBERLAIN LAKE	Critical	53	C-2	Group A	24/7/365
SR-401 MD DISMAL NITCH	Critical	53	C-2	Group A	24/7/365
SR-8 EB ELMA	Critical	39	C-2	Group A	24/7/365
SR-504 MD FOREST LEARNING	Critical	27	C-2	Group A	Seasonal
SR-26 MD HATTON COULEE	Critical	41	C-2	Group A	24/7/365
US-195 MD HORN SCHOOL	Critical	35	C-2	Group A	24/7/365
SR-21 MD KELLER FERRY	Critical	123	C-2	Group A	24/7/365
US-2 MD NASON CREEK	Critical	55	C-2	Group A	24/7/365
SR-28 MD QUINCY VALLEY	Critical	55	C-2	Group A	24/7/365

Safety rest area	Condition assessments	Average building age	Categorization	Water & sewer connectivity	Operation status
I-90 EB RYEGRASS	Critical	44	C-2	Group A	24/7/365
I-90 WB RYEGRASS	Critical	34	C-2	Group A	24/7/365
US-2 MD TELFORD	Critical	37	C-2	Group A	24/7/365
I-90 EB WINCHESTER	Critical	47	C-2	Group A	24/7/365
I-90 WB WINCHESTER	Critical	47	C-2	Group A	24/7/365
SR-7 MD ELBE	Critical	101	C-3	N/A	24/7/365
US-2 MD IRON GOAT	Critical	16	C-3	N/A	Seasonal
SR-17 MD BLUE LAKE	Critical	55	C-2	Group A	Seasonal



CUSTOMER FEEDBACK AND OTHER FACTORS

This program measure is intended to quantify the value of rest areas based on customer perception, commercialization capability, and the value added by other parties. Measures include customer responses to safety rest area survey questions for importance and inclusivity, opportunity for commercial services and extra-agency affiliations. Customer feedback and other measures make up 5% of the total location evaluation.

Safety rest area importance

Safety rest area importance is evaluated based on the user's perception of the significance of each safety rest area. This information was captured in the customer survey by evaluating results from several survey questions

such as, "If closed for maintenance, where would you have stopped?" and "If this safety rest area was closed for maintenance, how much of an inconvenience would that have been?"

Responses from "If closed for maintenance, where would have stopped?" were grouped under common themes, including "No idea/no other options." It is assumed that a safety rest area with many of these responses indicating no other options is more important due to the perceived lack of alternatives in the area. The more critical a location is perceived, the more points it receives.

Safety rest area inclusivity

Inclusivity was evaluated with the customer survey question, "How inclusive is the safety rest area?" Users responded on a scale from "extremely" to "not at all." Locations with higher perceived inclusivity scores receive more points.

Safety rest area commercialization

Safety rest areas are public, which allows them to be open to all who need rest and refuge on the highway but limits what they can provide. All locations were evaluated on their potential to be commercialized, thus allowing for a more comprehensive array of services: rest areas where commercialization is legal receive points and those where it is not legal receive none.

Extra-agency affiliations

Some safety rest areas in the state have unique features due to the presence of other agencies such as Washington Department of Fish & Wildlife. Locations with such affiliations receive more points.

Evaluation category	Description	Scoring criteria
Safety rest area importance	Percent of responses indicating inconvenience if the safety rest area had been closed for maintenance from the public survey	0-24% =0 25-49% =1 50-74% = 2 75-100% = 3
Safety rest area inclusivity	Percent of responses indicating that the safety rest area is inclusive from the public survey	0% = 0 1-25% = 1 26-50% = 2 51-75% = 3 >75% = 4
Safety rest area commercialization	The degree to which an safety rest area is capable of being commercialized	0= Not legal 1= Legal, but limited opportunity 2= Legal with opportunity
Affiliations with external agencies	Whether or not other agencies have a presence at the safety rest area	No = 0 Yes =1

FIGURE 49: Customer feedback and other factors location results

Safety rest area	Importance	Inclusivity	Commercialization	Affiliated with External Agencies
SR-401 MD DISMAL NITCH	67%	78%	Legal, but with limited opportunity	Yes
SR-906 MD TRAVELERS REST	16%	52%	Legal, with opportunity	Yes
SR-504 MD FOREST LEARNING	33%	33%	Legal, with opportunity	Yes
SR-24 MD VERNITA	56%	70%	Legal, but with limited opportunity	Yes
I-82 MD PROSSER	18%	58%	Legal, but with limited opportunity	Yes
SR-21 MD KELLER FERRY	67%	20%	Legal, but with limited opportunity	Yes
US-2 MD IRON GOAT	36%	58%	Not legal	Yes
SR-28 MD QUINCY VALLEY	26%	69%	Not legal	Yes
I-90 EB SCHRAG	27%	58%	Not legal	Yes
I-90 EB SPRAGUE LAKE	25%	58%	Not legal	Yes
US-2 MD TELFORD	25%	60%	Not legal	Yes
SR-7 MD ELBE	60%	50%	Not legal	Yes
US-12 MD DODGE JUNCTION	0%	60%	Not legal	Yes
I-5 NB GEE CREEK	16%	54%	Not legal	Yes
US-195 MD HORN SCHOOL	24%	58%	Not legal	Yes
I-90 EB INDIAN JOHN HILL	20%	56%	Not legal	Yes
I-90 WB INDIAN JOHN HILL	21%	56%	Not legal	Yes
I-90 EB RYEGRASS	22%	59%	Not legal	Yes
I-90 WB RYEGRASS	21%	59%	Not legal	Yes
I-90 WB SCHRAG	22%	60%	Not legal	Yes

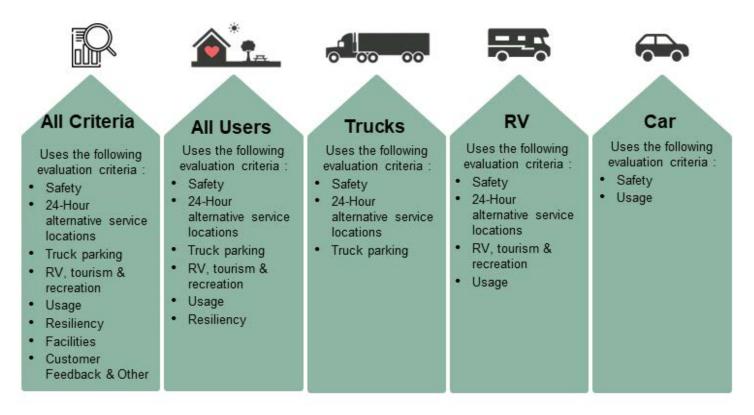
Safety rest area	Importance	Inclusivity	Commercialization	Affiliated with External Agencies
I-82 WB SELAH CREEK	22%	61%	Not legal	Yes
I-90 WB SPRAGUE LAKE	23%	61%	Not legal	Yes
I-5 SB TOUTLE RIVER	18%	53%	Not legal	Yes
I-90 EB WINCHESTER	19%	65%	Not legal	Yes
I-90 WB WINCHESTER	20%	64%	Not legal	Yes
SR-12 MD BEVIN LAKE	40%	43%	Not legal	Yes
SR-17 MD BLUE LAKE	13%	64%	Legal, but with limited opportunity	No
I-5 SB CUSTER	22%	51%	Not legal	Yes
SR-26 MD DUSTY/MADER	20%	50%	Not legal	Yes
I-5 NB SCATTER CREEK	21%	51%	Not legal	Yes
I-5 NB SEA TAC	20%	50%	Not legal	Yes
I-82 EB SELAH CREEK	17%	49%	Not legal	Yes
I-5 SB SILVER LAKE	19%	49%	Not legal	Yes
I-5 NB SMOKEY POINT	22%	48%	Not legal	Yes
I-5 SB SMOKEY POINT	22%	47%	Not legal	Yes
SR-12 WB ALPOWA SUMMIT	29%	52%	Not legal	No
I-5 NB CUSTER	26%	54%	Not legal	No
US-2 MD NASON CREEK	27%	64%	Not legal	No
I-5 NB BOW HILL	25%	58%	Not legal	No
I-5 SB BOW HILL	19%	52%	Not legal	No
SR-14 MD CHAMBERLAIN LAKE	20%	58%	Not legal	No
SR-8 EB ELMA	23%	52%	Not legal	No
SR-26 MD HATTON COULEE	20%	69%	Not legal	No
I-5 SB MAYTOWN	18%	55%	Not legal	No
I-5 NB TOUTLE RIVER	18%	56%	Not legal	No
SR-12 EB ALPOWA SUMMIT	37%	40%	Not legal	No
I-5 SB GEE CREEK	17%	50%	Not legal	No

CUSTOMER FEEDBACK AND OTHER FINDINGS

With travelers at the center of decision making, evaluation criteria can be broken into the parts to understand how important each safety rest area is to commercial truck, recreational and car travelers. This will help the Safety Rest Area Program support more informed decisions to meet the needs of the traveling public.

Traveler evaluation criteria focuses criteria on the most relevant categories for the group of travelers being evaluated. For example, for commercial truck travelers evaluating safety, the availability of 24-hour alternative service locations and truck parking will be the most meaningful way to understand which safety rest areas are most critical to support their travels throughout the state. In this evaluation, it isn't as useful to include data that is specific to the RV, tourism and recreational traveler.

FIGURE 50: Traveler evaluation criteria



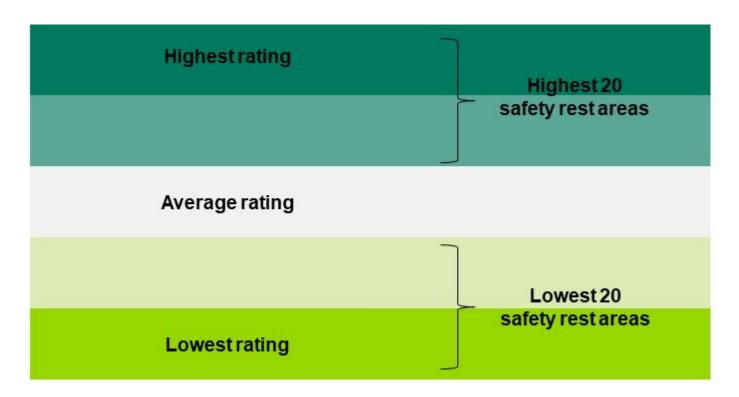
The figure highlights what evaluation criteria areas area considered for each traveler type.

Summary

The summary shows the results of how each location compares to other state-owned safety rest areas based on the evaluation criteria. It further breaks down the locations to show how locations compare to each other when looking at the traveler-specific data and shares a summary of all criteria, all users: commercial vehicle/truck, RV and auto users.

The summary is simplified and shows a scale that provides the top 20 and bottom 20 of the 47 state-owned locations in each evaluation area. The visual is an opportunity to see patterns and relationships between locations. You may see a location that is consistently in the top 20 represented by dark green when the data is evaluated by several types of travelers and then you may see a single travel type that scores much lower. This doesn't mean that the location is not important to that type of traveler. It means that it is a less important location for that user when you are comparing it to all other state-owned locations.

FIGURE 51: Key for summary



The data that is used in this analysis is what is currently available. As new data becomes available or is updated, summary scoring may have changes to enhance its usefulness.

FIGURE 52: Higher rated locations

Safety rest area		Traveler Type			
	All criteria	All	Truck	RV	Car
I-90 WB SCHRAG					
I-5 SB MAYTOWN					
I-82 WB SELAH CREEK					
I-5 NB BOW HILL					
I-90 WB SPRAGUE LAKE					
I-90 WB WINCHESTER					
US-195 MD HORN SCHOOL					

Based on the evaluation, the locations that consistently appear with the highest ratings across traveler types are I-90 WB Schrag, I-5 SB Maytown, I-82 WB Selah Creek, I-5 NB Bowhill, I90 Sprague Lake, I-90 WB Winchester and US-195 MD Horn School

FIGURE 53: Lower rated locations

	مال میناده بیاد	Traveler Type			
Safety rest area	All criteria	All	Truck	RV	Car
SR-7 MD ELBE					
US-2 MD IRON GOAT					
SR-17 MD BLUE LAKE					
SR-504 MD FOREST LEARNING CENTER					
US-12 MD DODGE JUNCTION					
SR-26 MD DUSTY/MADER					
SR-401 MD DISMAL NITCH					

Based on the evaluation, the locations that consistently appear with the lowest ratings across traveler types are SR-7 MD Elbe, US-2 MD Iron Goat, SR-17 MD Blue Lake, SR-504 MD Forest Learning Center, US-12 MD Dodge Junction, SR-26 MD Dusty/Mader and SR-401 Dismal Nitch.

FIGURE 54: Summary Results

		Traveler Type			
Safety rest area	All criteria	All	Truck	RV	Car
I-90 WB SCHRAG					
I-5 NB SMOKEY POINT					
I-5 NB SCATTER CREEK					
I-90 EB SCHRAG					
I-5 SB SMOKEY POINT					
I-5 NB SEA TAC					
I-5 SB MAYTOWN					
I-90 EB SPRAGUE LAKE					
I-82 WB SELAH CREEK					
I-5 SB SILVER LAKE					
I-5 NB BOW HILL					
I-5 NB TOUTLE RIVER					
I-90 EB INDIAN JOHN HILL					
I-5 NB GEE CREEK					
SR-24 MD VERNITA					
I-90 WB SPRAGUE LAKE					
I-90 WB INDIAN JOHN HILL					
I-5 SB TOUTLE RIVER					
I-5 NB CUSTER					
I-90 WB WINCHESTER					
US-195 MD HORN SCHOOL					
US-2 MD NASON CREEK					
I-5 SB GEE CREEK					
I-90 EB WINCHESTER					
SR-906 MD TRAVELERS REST					
US-2 MD TELFORD					

		Traveler Type			
Safety rest area	All criteria	All	Truck	RV	Car
SR-28 MD QUINCY VALLEY					
I-90 WB RYEGRASS					
I-82 MD PROSSER					
I-5 SB CUSTER					
I-5 SB BOW HILL					
I-82 EB SELAH CREEK					
SR-8 EB ELMA					
SR-12 MD BEVIN LAKE					
SR-26 MD HATTON COULEE					
I-90 EB RYEGRASS					
SR-401 MD DISMAL NITCH					
SR-7 MD ELBE					
SR-14 MD CHAMBERLAIN LAKE					
SR-12 EB ALPOWA SUMMIT					
SR-21 MD KELLER FERRY					
US-2 MD IRON GOAT					
SR-12 WB ALPOWA SUMMIT					
SR-504 MD FOREST LEARNING CENTER					
SR-17 MD BLUE LAKE					
US-12 MD DODGE JUNCTION					
SR-26 MD DUSTY/MADER					

Safety rest area evaluation criteria will support bringing data into the decision-making process. Given that 87% of safety rest areas are in critical condition, sustaining program operations with the existing capital investment and maintenance budget will not be possible long-term without considerable investment.

As future funding for safety rest area improvements, maintenance and operations are determined, scenarios will be developed to support in balancing existing assets and maintenance activities with available funding.